BE IT REMEMBERED that the Board of Supervisors of Clay County, Mississippi, met at the Courthouse in West Point, MS, on the 22nd day of August, 2013, at 9 00 a m, and present were—Lynn Horton, Luke Lummus, R. B. Davis, Shelton Deanes, President, and Floyd McKee—Also present were Amy G. Berry, Clerk of the Board, Bob Marshall, Board Attorney, and Eddie Scott, Sheriff, when and where the following proceedings were as determined to wit,

NO	

IN THE MATTER OF ADOPTING AND AMENDING THE AGENDA FOR THE BOARD OF SUPERVISORS MEETING HELD ON AUGUST 22, 2013

There came on this day for consideration the matter of adopting and amending the agenda for the Board of Supervisors Special Called meeting held on August 22, 2013

It appears to this Board the following items need to be added to the agenda for further consideration and discussion by this Board

- Sheila Brand regarding Board annual funding to the Sally Kate's Winters Home
- Approve General Liability Renewal Quote for 2013-2014

After motion by Luke Lummus and second by R B Davis the Board doth vote unanimously for the said items listed above to be added to the agenda for further consideration by this Board and for such agenda to be adopted and approved as amended

SO ORDERED this the 22nd day of August, 2013

President

ŀ	ON		
	71,		

IN THE MATTER OF APPROVING THE AT&T PERMIT

There came on this day for consideration the matter of approving the AT & T permit

After motion by Lynn Horton and second by Luke Lummus this Board doth vote unanimously to approve the permits as attached hereto as Exhibit A

SO ORDERED this the 22nd day of August, 2013

President

PERMIT APPLICATION FOR USE AND OCCUPANCY AGREEMENT FOR THE CONSTRUCTION OR ADJUSTMENT OF A UTILITY WITHIN ROAD OR HIGHWAY RIGHT-OF-WAY

PROJECT NO <u>37U00537N</u> COUNTY OF <u>CLAY</u>

UTILITY NAME <u>AT&T MISSISSIPPI BY Mgr OSP Planning & Design</u> (Company Title)

ADDRESS <u>1002 Main St</u>, <u>Columbus</u>, <u>MS 39701</u> herein called APPLICANT, Proposes to construct <u>Buried</u> Utility Facility Along or across <u>CLAUDE HAZELWOOD RD</u> (Name of Road) County road, said facility to be installed between Sta <u>116 + 90</u> and Sta <u>225 + 00</u> of Project No <u>STP-0140(3)B</u> and within road or highway right-of-way, and hereby makes application to the County for the construction permit Attached hereto are drawings or plans for the construction which will not be changed or altered without approval of the Board of Supervisors, or its authorized representative

WHEREAS, the legislature of Mississippi has heretofore granted to the Applicant the right to locate its facilities upon, across, under, over and along public highways and streets within the State of Mississippi, Applicant agrees to comply with the applicable provisions of S O P No SAD II-2-8, Policy for the Accommodation of Utility Facilities within the Rights-of-Way of County Federal Aid and State Aid Highways (hereinafter referred to as the "Policy"), promulgated by the State Aid Engineer and dated January 1, 1983, and which is hereby made a part of this Application Agreement, and agrees to perform the construction according to the applicable industry code and according to the plans and specification for the Project

The Applicant shall be responsible for future maintenance and repair of the facilities. The Applicant shall make future adjustment in, or relocate, the facilities located within road or highway right-of-way when required for highway widening or other highway construction, and its right to reimbursement of its costs, if any, shall be in accordance with State law in effect at the time such adjustment or relocation is made. Futher, any maintenance, repair or construction shall be done in such a manner as to occasion no unreasonable interference with the normal flow and safety of traffic.

313

--1--(Pev 6-14-90)

FORM-SAD ROW-U2

A general description of the size, type, nature, and extent of the Utility work to be done is as follows

Place a buried fiber optic cable from Nehsman Ave to Cosby Corner Rd along the North side of Claude Hazelwood Rd, then cross Claude Hazelwood Rd to provide communication services to the construction trailers for the new Yokohama Tire Plant. All cable to be placed utilizing the directional boring method and at a minimum depth of 36 mehes. Flex pipe to be placed inside the directional bore and the new cable to be placed within the flex pipe.

The Applicant understands and agrees that, except as herein granted, no right, title, claim, or easement to said road right-of-way is granted by the issuance of this permit and that if this Utility Facility is not place within the allowable horizontal and vertical limits as listed in the general provisions of the Policy, it will be adjusted to comply with same without cost to the County, unless the variance from the Policy has been approved by the granting of the Permit pursuant to this application

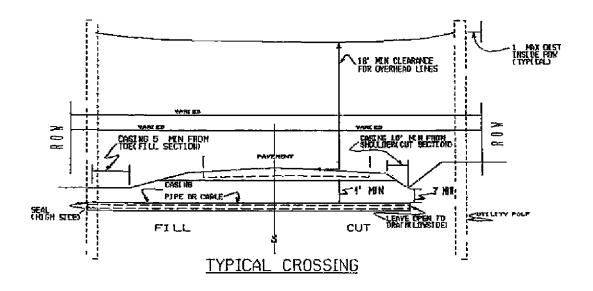
The Applicant further understands that the Utility's engineering, plant, or other personnel will be responsible for the staking and construction supervision of the work set out above and as shown on the attached plans

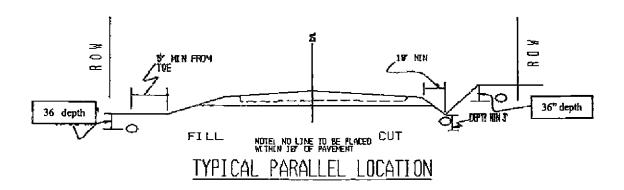
Clay County agrees to the following stipulations

- (1) To cooperate with the Utility Company in every way to avoid conflicts in the location, construction and maintenance of the County Highway and Utility Facility
- (2) To pursue any and all legal means to see that Policy Standards, except to the extent of any variance shown on the plans filed herewith and approved are complied with in the facility installation
- (3) If the County Engineer or other authorized representative of the Board of Supervisors approved the drawings, sketches, and plans submitted by the Applicant, he shall so indicate by signing and dating the Permit Approval at the end of this Application and the Applicant may proceed with the installation if the drawings, sketches, and plans are not approved he shall promptly notify the Applicant, and advise it of the reason or reasons. He will also act as the duly appointed representative of the Board of Supervisors and will give his approval to the completed work as being in compliance with the location and standards shown in the Policy and in this Agreement for the installation.
- (4) That all joint highway construction and utility adjustment or relocation operations will comply with the requirements of Section S-105 06 and Section S-107 18 Mississippi Standard Specifications for State Aid Road and Bridge Construction 1989 edition (or current edition)
- (5) Should any term or provision of this Applicant Agreement conflict with the law of the State of Mississippi, the Mississippi Constitution or the United States Constitution or impair or deny to the Applicant or the County any right protected thereby it shall be deemed amended to conform to said law or Constitution

314

WITNESS the signature of the Applicant this the 19th day of August, 2013 By				
AGREED TO AND APPROVED BY				
BOARD OF SUPERVISORS By Robert Labort (month) (day) (year)				
BY ORDER OF THE BOARD OF SUPERVISORS, Dated the 22 Day of duyust 19/20 13, of Clar County, Mississippi The permit for the				
installation or adjustment of the utility applied for above is granted				
315				
3 (Rev 6-14-90)				



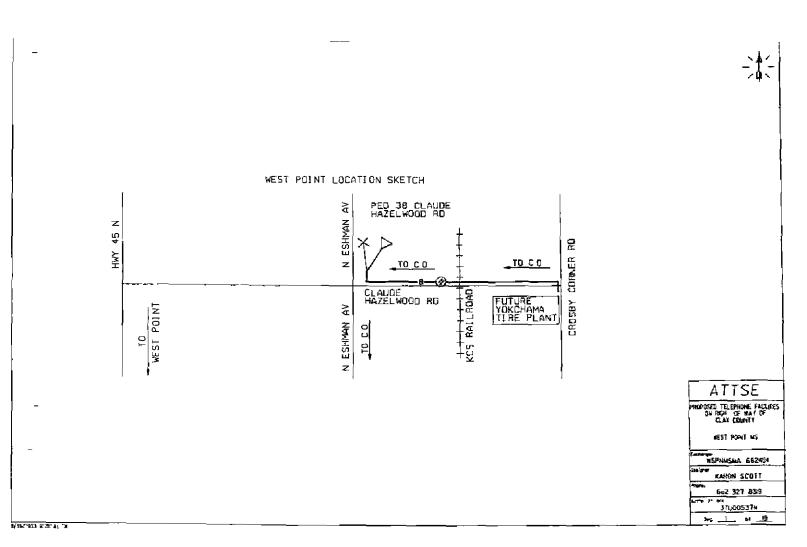


UTILITY COMPANY WILL BE RESPONSIBLE FOR THE FOLLOWING

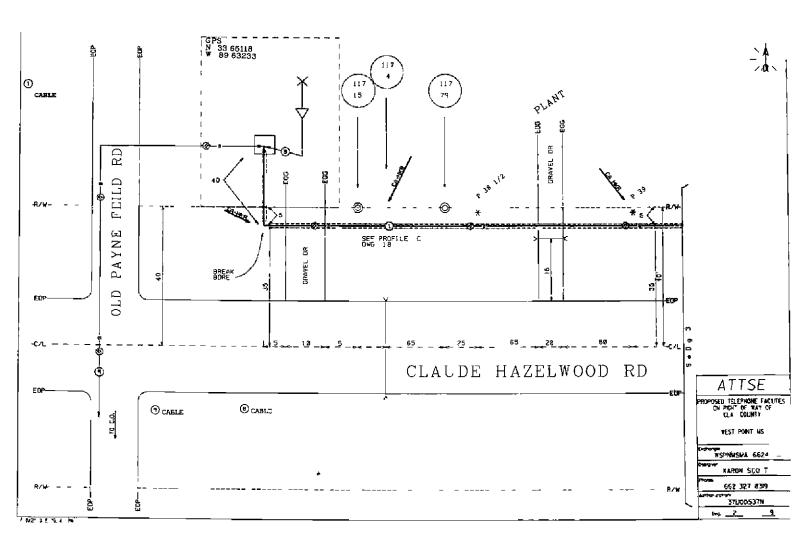
- 1 Maintaining traffic during installation
- 2 Properly signaling traffic during installation
- 3 Damage inflicted on motorist and vehicles during installation
- 4 Returning area back to its normal condition or better and doing so as soon as possible
- 5 Notify supervisor of district of actual installation time
- Jacking will be accomplished as follows All pipe will be pushed or jacked under roads
- 7 All casing will be accomplished by dry boring

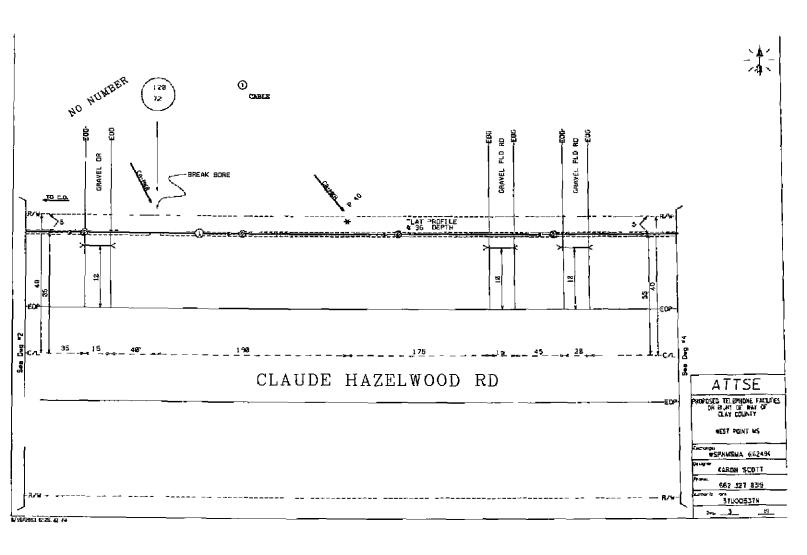
316

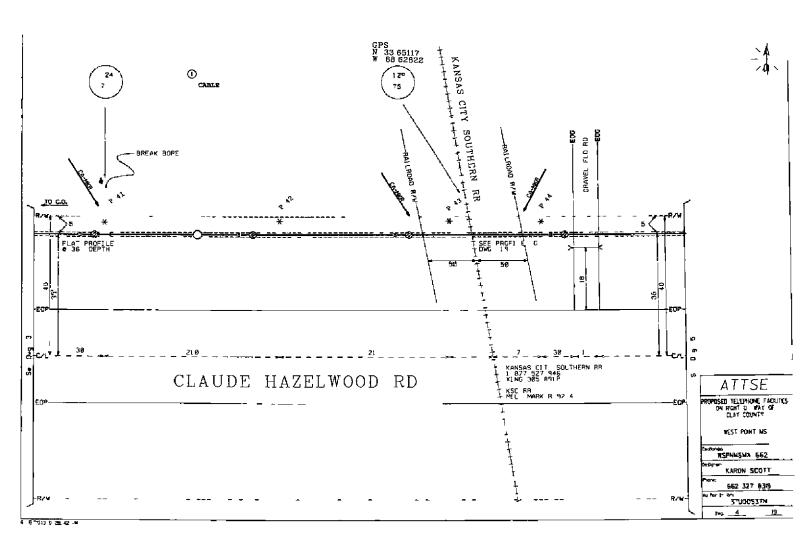
--4--(Rev 6-14-90)

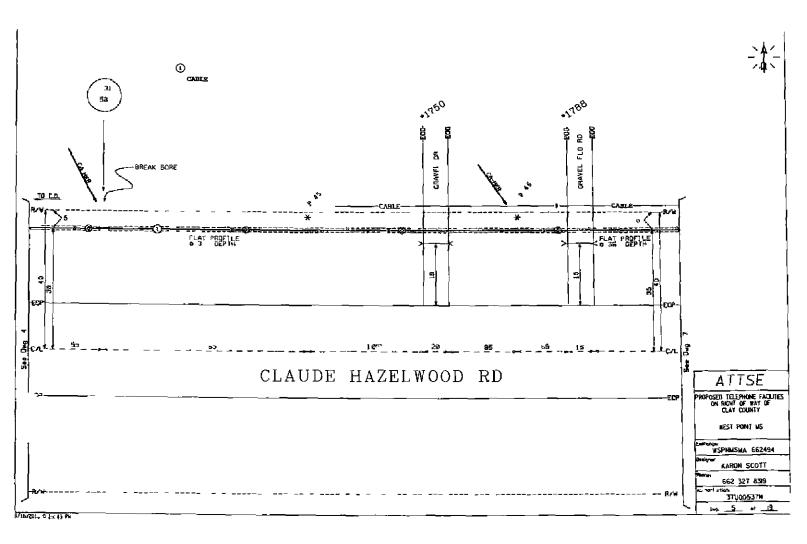


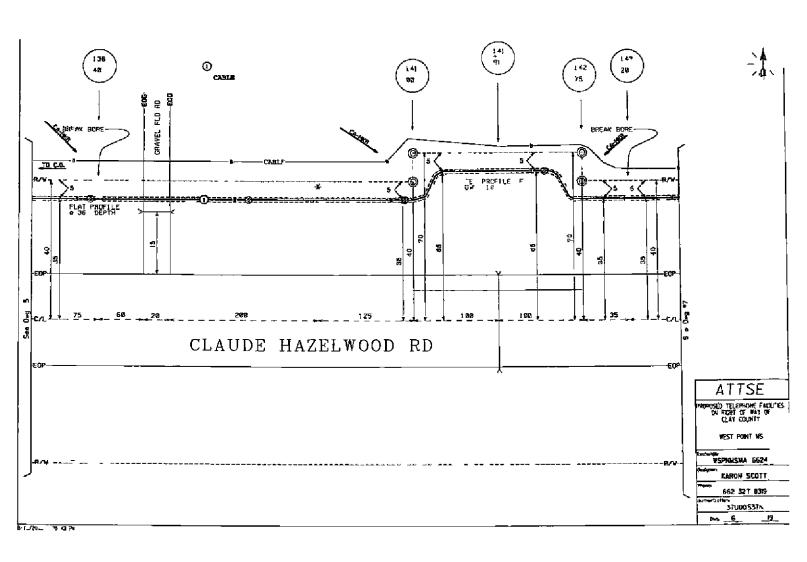
317





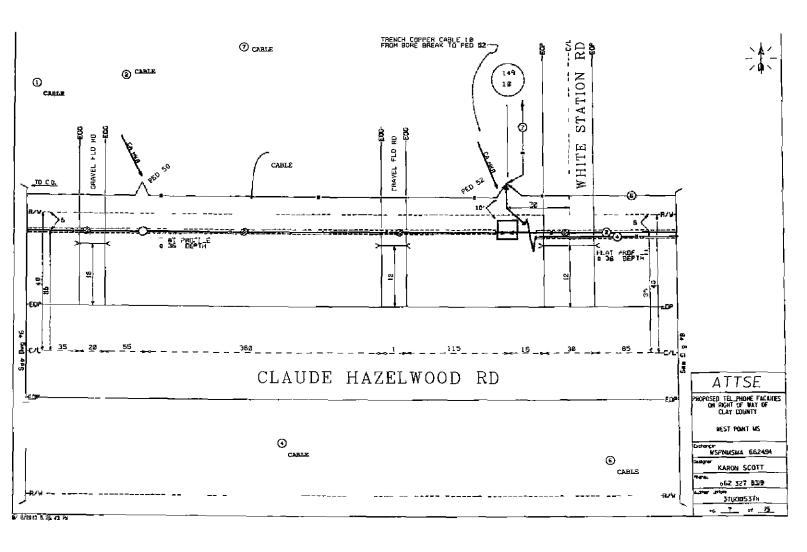


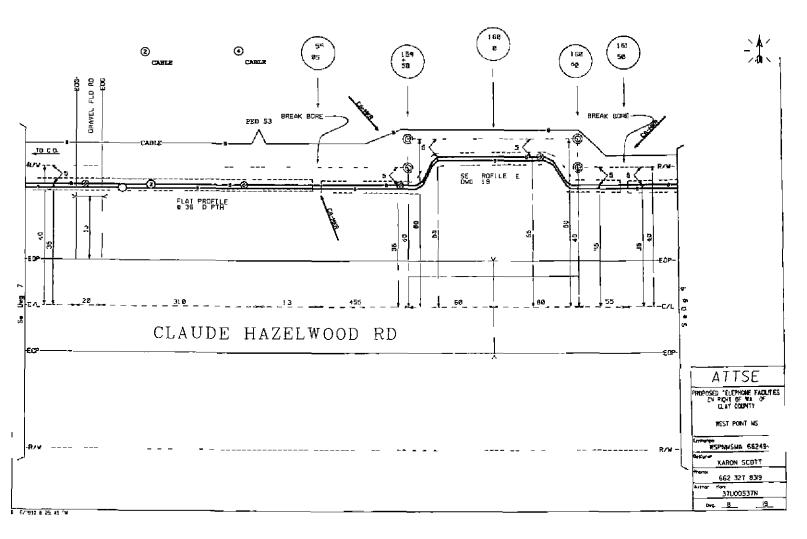


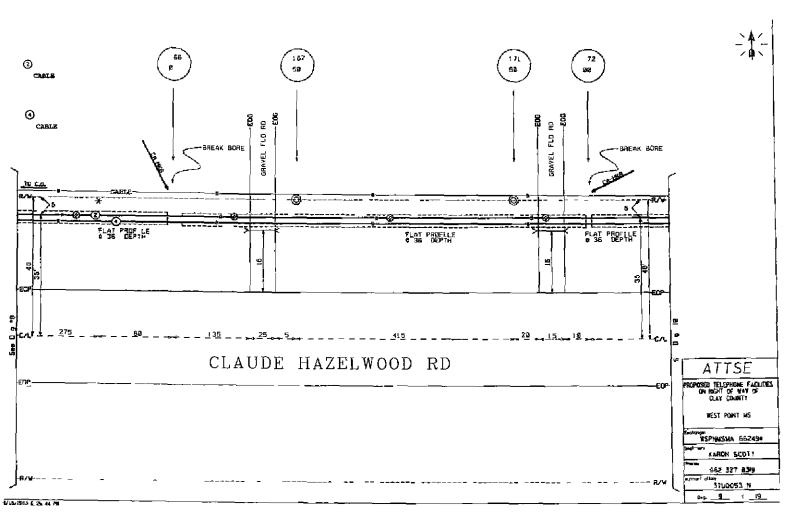


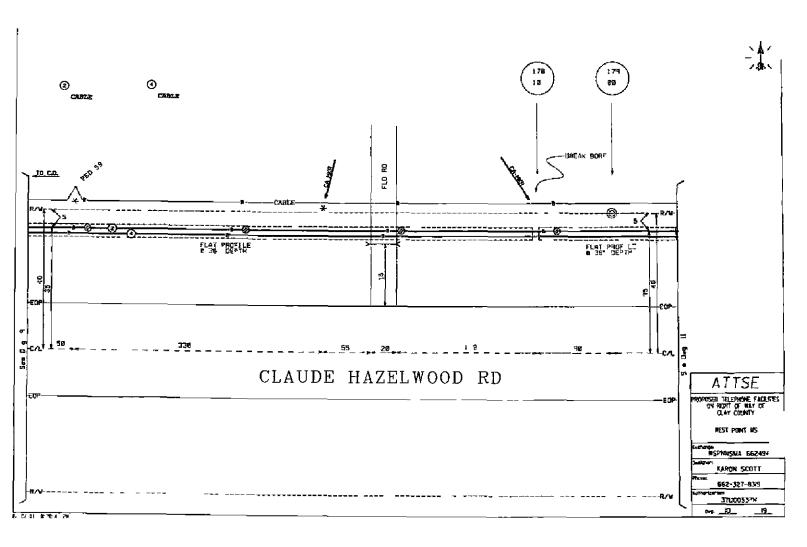
1 322

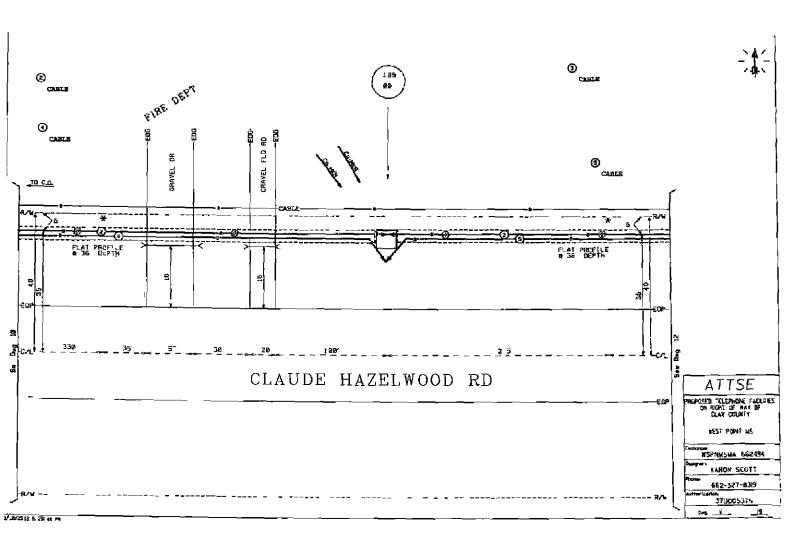
ţ

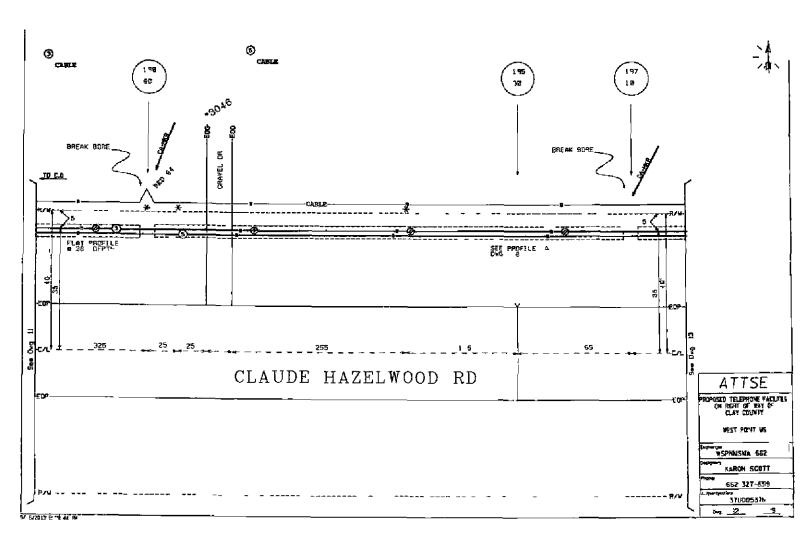


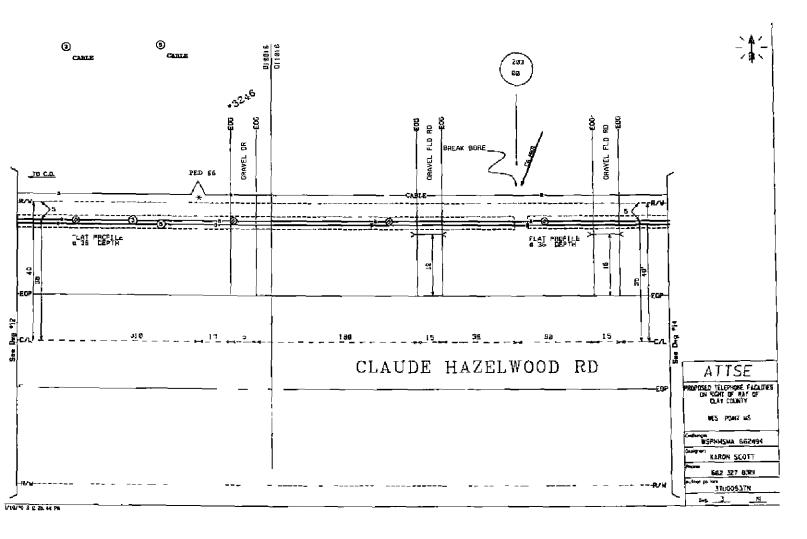






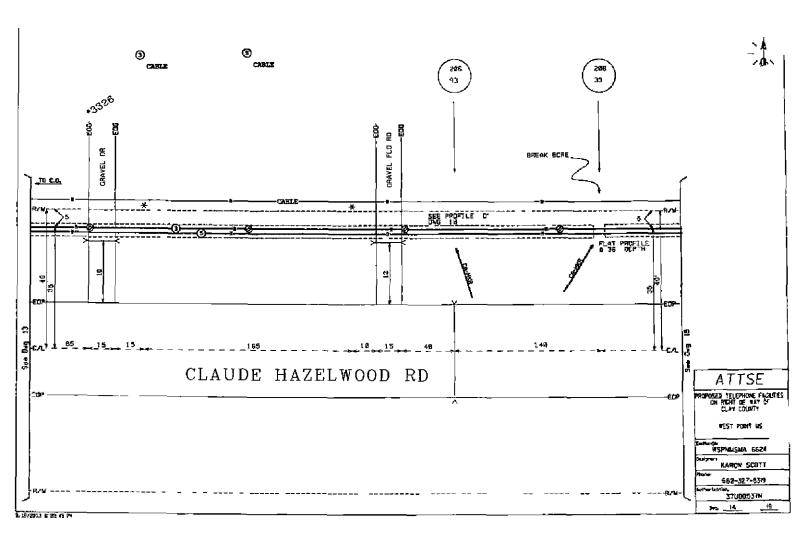


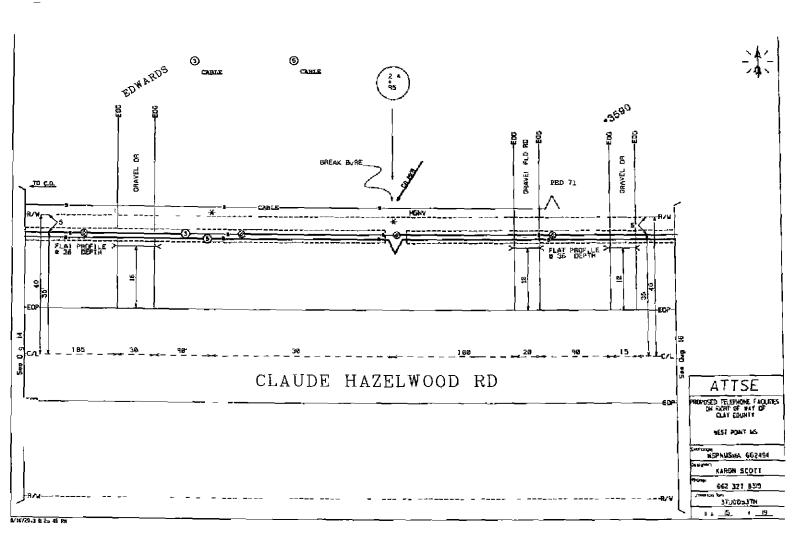


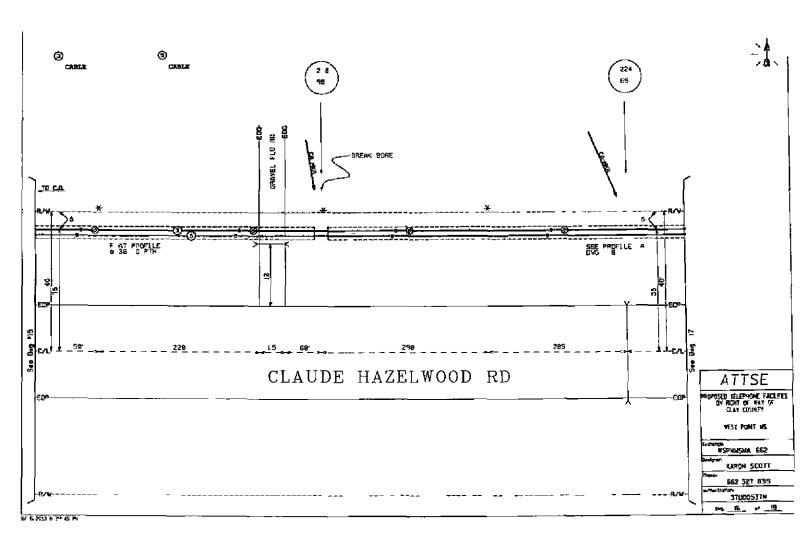


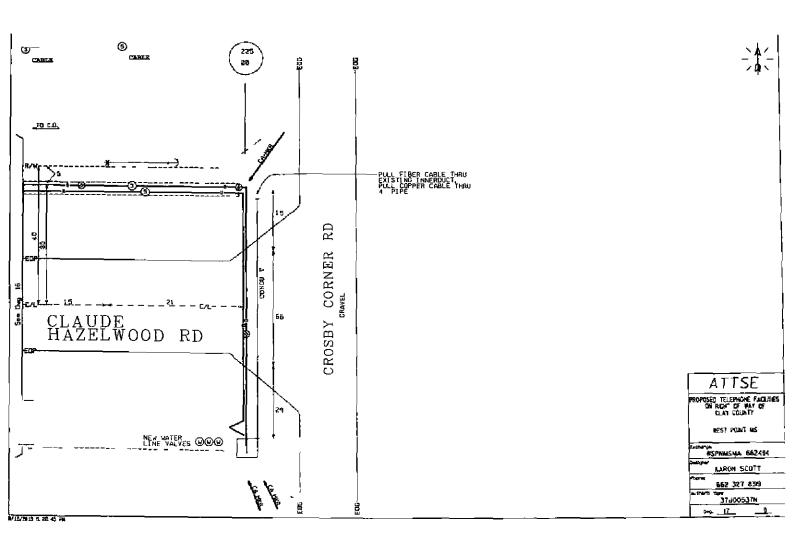
r 329

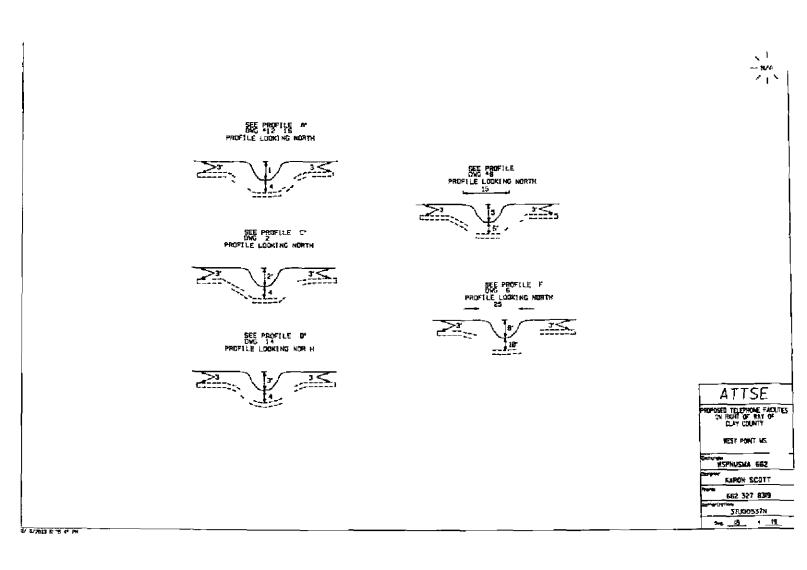
í

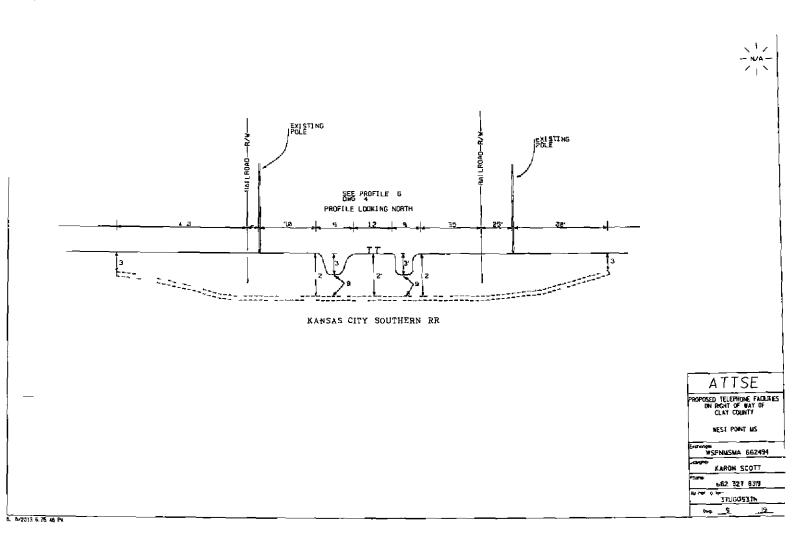












335

•

PERMIT APPLICATION FOR USE AND OCCUPANCY AGREEMENT FOR THE CONSTRUCTION OR ADJUSTMENT OF A UTILITY WITHIN ROAD OR HIGHWAY RIGHT-OF-WAY

FACILY ALONG OR ACROSS CLAUDE HAZELWOOD RD COUNTY ROAD

PROJECT NO 37U00621N COUNTY OF CLAY

UTILITY NAME AT&T MISSISSIPPI BY KARON SCOTT, MGR OSP PLANNING &

DESIGN (Company Title)

ADDRESS 1002 MAIN ST. COLUMBUS, MS 39701 herem called APPLICANT, Proposes to construct BURIED Utility Facility Along or across CLAUDE HAZELWOOD (Name of Road) County road, said facility to be installed between Sta ADDR 3590 and Sta. CROSBY

CORNER RD of Project No 37U00621N and within road or highway right-of-way, and hereby makes application to the County for the construction permit. Attached hereto are drawings or

WHEREAS, the legislature of Mississippi has heretofore granted to the Applicant the right to locate its facilities upon, across, under, over and along public highways and streets within the State of Mississippi, Applicant agrees to comply with the applicable provisions of S.O.P. No SAD II-2-8, Policy for the Accommodation of Utility Facilities within the Rights-of-Way of County Federal Aid and State Aid Highways (heremafter referred to as the "Policy"), promulgated by the State Aid Engineer and dated January 1, 1983, and which is hereby made a part of this Application Agreement, and agrees to perform the construction according to the

plans for the construction which will not be changed or altered without approval of the Board of

Supervisors, or its authorized representative

The Applicant shall be responsible for future maintenance and repair of the facilities. The Applicant shall make future adjustment in, or relocate, the facilities located within road or highway right-of-way when required for highway widening or other highway construction, and its right to reimbursement of its costs, if any shall be in accordance with State law in effect at the time such adjustment or relocation is made. Futher, any maintenance, repair or construction shall be done in such a manner as to occasion no unreasonable interference with the normal flow and safety of traffic.

applicable industry code and according to the plans and specification for the Project

_336 ₁--

FORM-SAD ROW-U2

A general description of the size, type, nature, and extent of the Utility work to be done is as follows

Place 2 buried service wires from address 3590 Claude Hazelwood Rd. Bast along Claude Hazelwood Rd to the intersection of Crosby Comer Rd, then make a directional bore across Claude Hazelwood Rd to the South side of Claude Hazelwood Rd, and place a buried service wire closure to provide temporary service to construction trailers for the proposed Yokohama tire plant

The Applicant understands and agrees that, except as herem granted, no right, title, claim, or easement to said road right-of-way is granted by the issuance of this permit and that if this Utility Facility is not place within the allowable horizontal and vertical limits as listed in the general provisions of the Policy, it will be adjusted to comply with same without cost to the County, unless the variance from the Policy has been approved by the granting of the Permit pursuant to this application

The Applicant further understands that the Utility's engineering, plant, or other personnel will be responsible for the staking and construction supervision of the work set out above and as shown on the attached plans

CLAY County agrees to the following stipulations

- (1) To cooperate with the Utility Company in every way to avoid conflicts in the location, construction, and maintenance of the County Highway and Utility Facility
- (2) To pursue any and all legal means to see that Policy Standards, except to the extent of any variance shown on the plans filed herewith and approved, are complied with in the facility installation.
- (3) If the County Engineer or other authorized representative of the Board of Supervisors approved the drawings, sketches, and plans submitted by the Applicant, he shall so indicate by signing and dating the Permit Approval at the end of this Application, and the Applicant may proceed with the installation, if the drawings, sketches, and plans are not approved, he shall promptly notify the Applicant, and advise it of the reason or reasons. He will also act as the duly appointed representative of the Board of Supervisors and will give his approval to the completed work as being in compliance with the location and standards shown in the Policy and in this Agreement for the installation.
- (4) That all joint highway construction and utility adjustment or relocation operations will comply with the requirements of Section S-105.06 and Section S-107.18, Mississippi Standard Specifications for State Aid Road and Bridge Construction, 1989 edition (or current edition)
- (5) Should any term or provision of this Applicant Agreement conflict with the law of the State of Mississippi, the Mississippi Constitution, or the United States Constitution, or impair or deny to the Applicant or the County any right protected thereby, it shall be deemed amended to conform to said law or Constitution.

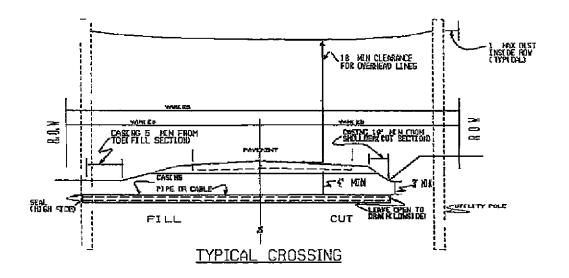
FORM-SAD ROW-U2

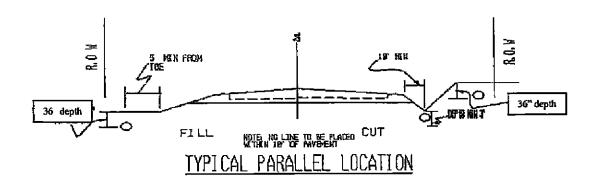
AGREED TO AND APPROVED BY
Clay COUNTY
BOARD OF SUPERVISORS
By County Engineer $\frac{8/22/20/3}{\text{(month)}}$ (day) (year)
BY ORDER OF THE BOARD OF SUPERVISORS, Dated the 22 Day of luguest.
19/20 13, of Clay County, Mississippi. The permit for the
installation or adjustment of the utility applied for above is granted.
· · · · · 338

(Rev 6-14-90)

WITNESS the signature of the Applicant this the 14TH day of AUGUST, 2013

By JULY N Y Title MANAGER PLANNING & DESIGN





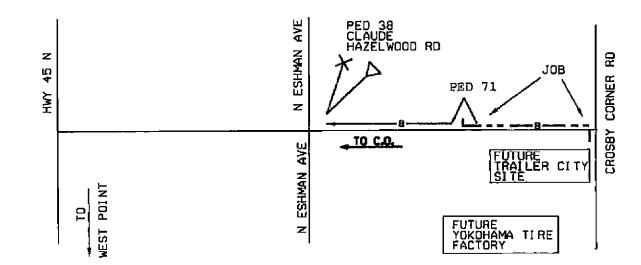
UTILITY COMPANY WILL BE RESPONSIBLE FOR THE FOLLOWING

- I Maintaining traffic during installation
- 2 Properly signaling traffic during installation
- 3 Damage inflicted on motorist and vehicles during installation
- 4 Returning area back to its normal condition or better and doing so as soon as possible
- Notify supervisor of district of actual installation time
- Jacking will be accomplished as follows All pipe will be pushed or jacked under roads
- 7 All casing will be accomplished by dry boring

339

--4--(Rev 6-14-90)





ATTSE

PROPOSED TELEPHONE FACLITIES ON RIGHT OF WAY OF CLAY COUNTY

REST POINT MS

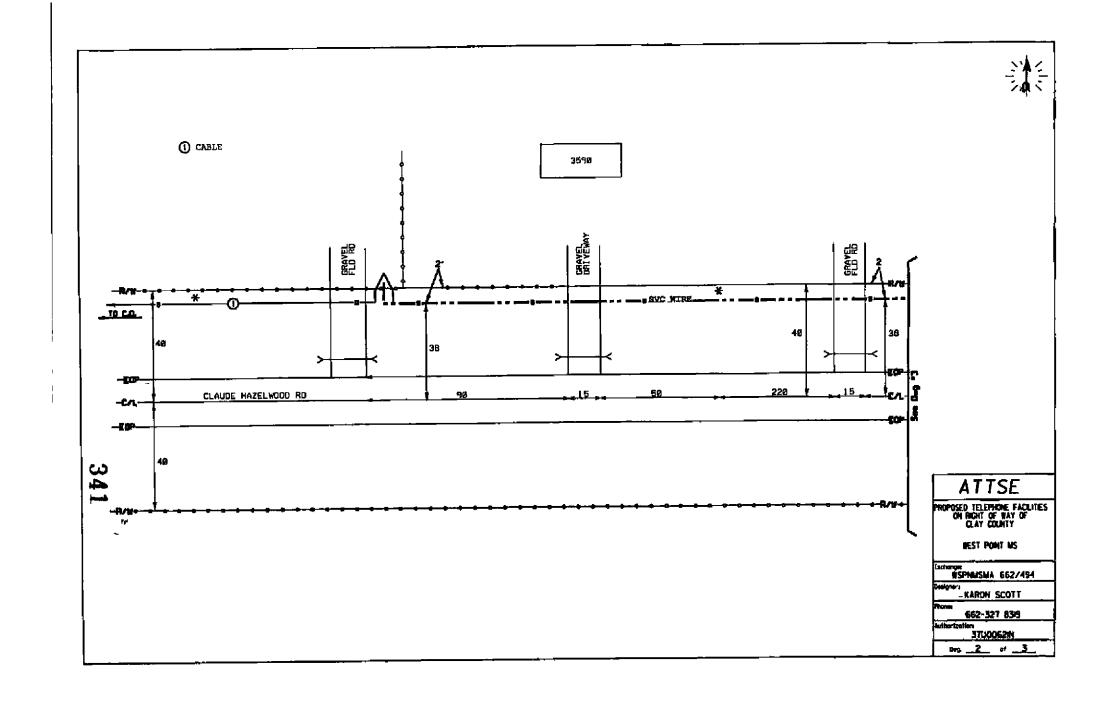
Endranger WSPHMSMA 662/494

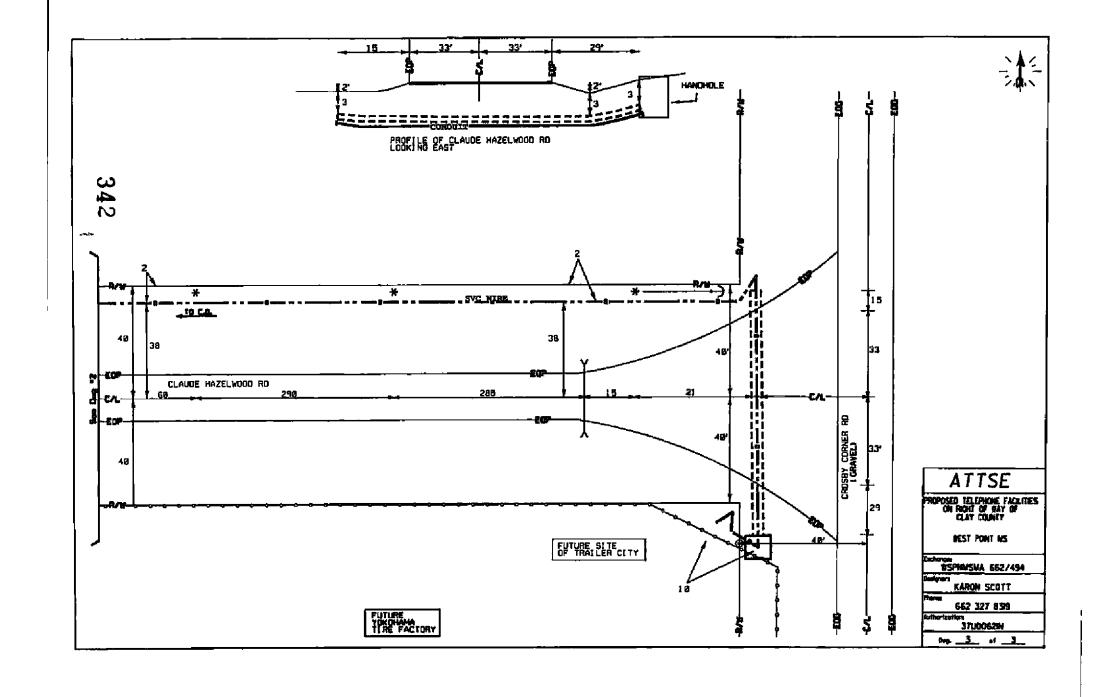
KARON SCOTT

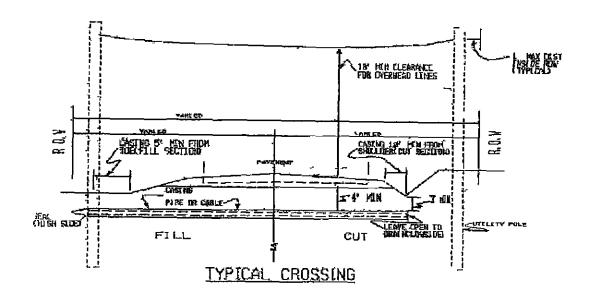
562 327-839

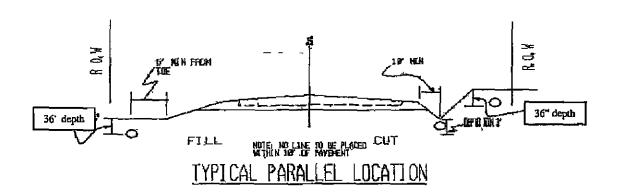
Author English 37U0062N

4









UTILITY COMPANY WILL BE RESPONSIBLE FOR THE FOLLOWING

- 1 Maintaining traffic during installation
- 2. Properly signaling traffic during installation
- 3 Damage inflicted on motorist and vehicles during installation
- 4 Returning area back to its normal condition or better and doing so as soon as possible
- Notify supervisor of district of actual installation time
- 6 Jacking will be accomplished as follows All pipe will be pushed or jacked under roads
- 7 All casing will be accomplished by dry boning

343

ŗ

--4--

NT/O			
NO			

IN THE MATTER OF PAYING THE CLAY COUNTY CONSTABLES ACCORDING TO SB 2860 BASED ON THEIR GROSS FEE INCOME

There came on this day for consideration the matter of paying the Clay County, Mississippi constables according to SB 2860 based upon their gross fee income

It appears to this Board that the attached Exhibit "A" reflects the gross fee income of Constables Sherman Ivy and Lewis Stafford for the month of August 2013 as submitted by the Justice Court Clerk—It further appears that the attached Exhibit "A" represents the calculations of estimated contributions due to Public Employees' Retirement System for each constable and the net fee income to be paid to each constable

After motion by Floyd Mckee and second by R B Davis this Board doth vote unanimously to have the Chancery Clerk transfer \$831 77 to the Payroll Clearing Account to the remitted to the Public Employees' Retirement System on behalf of the Clay County Constables and to pay Sherman Ivy the sum of \$2,610 05 and pay to Lewis Stafford the sum of \$3,258 18 as net fee income after the Public Employees' Retirement System deduction withheld for the month of August 2013

SO ORDERED, on this the 22nd day of August, 2013

Shelter L Deaned
President

Calculation of Estimated Contributions/Wages For Constables September 2013

Calculation

	Lewis Stafford	Sherman Ivy
Gross Fee Income *	\$3,720 00	\$2 980 00 (Input)
Minimum Withholding Rate	11%	11%
Estimated Contributions	\$409 20	\$327 8 <u>0</u>
Estimated Contributions	\$409 20	\$327 80
Divided by PERS EE/ER	21 93%	21 93%
Estimated Wages To Be Reported To PERS	\$1 865 94	\$1 494 76
Estimated Wages	\$1 865 94	\$ 1 494 76
Multiplied by PERS EE Rate	9 00%	9 00%
Estimated PERS EE Contributions	\$167 93	\$134 5 <u>3</u>
Estimated Wages	\$1 865 94	\$1 494 76
Mulitiplied by PERS ER Rate	15 75%	15 75%
Estimated PERS ER Contributions	\$293 89	\$235 42

**Summary of Wages and Contributions to be reported to PERS For Constables **

Estimated Wages	\$1 865 9 4	\$1 494 76	
Estimated PERS EE Contributions	\$167 93	\$134 53	302 46
Estimated PERS ER Contributions	\$293 89	\$235 42	529 31
Total Estimated Contributions	\$461.82	\$369 9 ₅	

Funds to be Paid to Constables

Gross Fee Income	\$3 720 00	\$2,980 00
Less Total Estimated PERS EE/ER Contribi_	\$461 82	\$369.95
Net Gross	\$3 258 18	\$2,610 05

Need an order to transfer to Payroll Clearing fund \$ 831 77 to remit with Retirment Contributions

^{*} Gross Fee Income is turned in to comptroller by the Justice Court Deputy

IN THE MATTER OF SHREDDING SURRENDERED CAR TAGS

There came on this day for consideration the matter of shredding surrendered car tags

It appears to this Board the Clay County Tax Assessor/Collector, Paige Lamkin, has presented a list of tags to be surrendered and disposed of as certified by her office

Upon motion by Luke Lummus and second by Floyd McKee this Board doth vote unanimously to approve the shredding of the surrendered tags as attached hereto as Exhibit "A" and the Clay County Tax Assessor/Collector is authorized to proceed with the shredding of the said tags

SO ORDERED, on this the 22nd day of August, 2013

President

Shelton L Deanes



I, Paige Lamkin, Tax Assessor/Collector of Clay County, do hereby certify that the vehicle tags as listed on the attached were surrendered to our office. These tags listed will be destroyed and the original list has been presented to the Clay County Chancery Clerk

The tags listed here were surrender	ed to our office and <u>Alqu</u>	between the 19 , 3	e period of 2013
Paigi Lamkin	V		
Paige Lamkin, Tax Assessor/Collector			
8-19-13			
Date			

TAGS SURRENDERED FOR CREDIT OR NO LONGER BEING USED ON VEHICLE ISSUED FOR

1811

35700

35708

35709

3 192

AFTER LIST IS PRESENTED TO THE BOARD OF SUPERVISORS, THESE TAGS MAY BE DESTROYED]282Y ひょろみつ 574 M964 B36-1106 Mc -9882

NO		

IN THE MATTER OF CONCURRING WITH THE YOKOHAMA TIRE CORPORATION BUILDING PLANS

There came on this day the matter of concurring with the Yokohama Tire Corporation building plans

It appears to this Board in the Memorandum of Understanding dated April 29, 2013, Article V, Section 5 01, the Yokohama Tire Corporation agreed to file with this Board a set of the building plans for the new tire manufacturing facility, and,

It appears the plans were prepared by the Kajima Design Group and filed with this Board on August 5, 2013

After motion by Floyd McKee and second by Luke Lummus this Board doth vote unanimously to concur with the Yokohama Tire Corporation building plans and specifications as submitted to this Board

SO ORDERED this the 22nd day of August, 2013

President

NO		

IN THE MATTER OF ENTERING INTO AN INTERLOCAL AGREEMENT WITH THE CITY OF WEST POINT BUILDING INSPECTOR'S OFFICE TO ISSUE THE CERTIFICATE OF COMPLIANCE FOR RV TRAILOR PARKS AND MOBILE HOMES

There came on this day for consideration the matter of entering into an interlocal agreement with the City of West Point Building Inspector's office to issue the Certificate of Compliance for RV Trailor Parks and Mobile Homes

After motion by R B Davis and Lynn Horton this Board doth vote unanimously to authorize the Board attorney to draft an interlocal agreement between the City of West Point and the County for the purposes of issuing a Certificate of Compliance on RV Trailor Parks and Mobile Homes to ensure the parks are in compliance with the County's ordinance

SO ORDERED this the 22^{nd} day of August, 2013

President

NO		

IN THE MATTER OF SPREADING ON THE MINUTES THE CLAY COUNTY SCHOOL DISTRICT RESOLUTION FOR TAX LEVY FOR YEAR 2013-2014

There came on this day for consideration the matter of spreading on the minutes the Clay County School District resolution for tax levy for year 2013-2014

It appears the attached Exhibit "A" represents the resolution of the Clay County School Board as well as including a copy of the combined budget ending June 30, 2014

After motion by Luke Lummus and second by Lynn Horton this Board doth vote unanimously to spread on the minutes the resolution and budget

SO ORDERED this the 22nd day of August, 2013

President

RESOLUTION

There came for hearing and determination by the Board of Education of Clay County, Mississippi, on this the 6th day of August, 2013, the matter of the tax levies for the school year 2013-2014 on assessments of property of the Clay County School District of said Clay County in accordance with the provisions of Section 37-57-1 and Section 37-57-105, Mississippi Code of 1972 annotated, and the Board as governing authority for said Clay County School District, having fully and carefully considered and investigated the needs and requirements of the various funds of said school district, the budget of said school district heretofore approved by the Board of the certification by the Mississippi State Board of Education of minimum local ad valorem tax efforts required of said school district and said Clay County for the said school year, pursuant to Section 37-57-1 and Section 37-57-105, Laws of 1972 annotated and the rate of levies which are required to produce \$793,019 which includes Homestead Exemption reimbursement in the amount of \$30,013 to meet the said budget, as required by law and it appearing to the Board that \$793,019 for said school year 2013-2014 are required to meet the expenses of the Clay County School District for the said school year

IT IS THEREFORE, HEREBY ORDERED AND ADJUDGED by the Board of Education of Clay County, Mississippi as the governing authority that the Board of Supervisors of Clay County, Mississippi, be and it is hereby respectfully requested to levy and cause to be levied ad valorem taxes on all the lands in Clay County, Mississippi, lying outside the West Point Municipal Separate School District in said Clay County, Mississippi, as of January 1, 2013, and except that exempted by the Homestead Exemption Laws of the State of Mississippi for the support and maintenance of the said school district for the fiscal year 2013-2014 in the amount of millage that will be sufficient to raise the sum of \$793,019 which includes Homestead Reimbursement, and providing that when the funds of such levies are collected, the same be credited to the proper funds as provided by law

The foregoing Order having been introduced in writing in this meeting of August 6, 2013, of the Board of Education of Clay County, Mississippi, was, on the 6th day of August 2013, at said meeting read, considered, passed, and adopted paragraph by paragraph, section by section, and then as a whole, without change in the form in which it was introduced by the affirmative unanimous vote

352

Éxecutive Secretary

RESOLUTION

There came for hearing and determination by the Board of Education of Clay County, Mississippi, on this the 6th day of August, 2013, the matter of the tax levies for the school year 2013-2014 on assessments of property of the Clay County School District of said Clay County in accordance with the provisions of Section 37-57-1 and Section 37-57-105, Mississippi Code of 1972 annotated, and the Board as governing authority for said Clay County School District, having fully and carefully considered and investigated the needs and requirements of the various funds of said school district, the budget of said school district heretofore approved by the Board of the certification by the Mississippi State Board of Education of minimum local ad valorem tax efforts required of said school district and said Clay County for the said school year, pursuant to Section 37-57-1 and Section 37-57-105, Laws of 1972 annotated and the rate of levies which are required to produce \$793,019 which includes Homestead Exemption reimbursement in the amount of \$30,013 to meet the said budget, as required by law and it appearing to the Board that \$793,019 for said school year 2013-2014 are required to meet the expenses of the Clay County School District for the said school year

IT IS THEREFORE, HEREBY ORDERED AND ADJUDGED by the Board of Education of Clay County, Mississippi, as the governing authority that the Board of Supervisors of Clay County, Mississippi, be and it is hereby respectfully requested to levy and cause to be levied ad valorem taxes on all the lands in Clay County, Mississippi, lying outside the West Point Municipal Separate School District in said Clay County, Mississippi, as of January 1, 2013, and except that exempted by the Homestead Exemption Laws of the State of Mississippi for the support and maintenance of the said school district for the fiscal year 2013-2014 in the amount of millage that will be sufficient to raise the sum of \$793,019 which includes Homestead Reimbursement, and providing that when the funds of such levies are collected, the same be credited to the proper funds as provided by law

The foregoing Order having been introduced in writing in this meeting of August 6, 2013, of the Board of Education of Clay County, Mississippi, was, on the 6th day of August, 2013, at said meeting read, considered, passed, and adopted paragraph by paragraph, section by section, and then as a whole, without change in the form in which it was introduced by the affirmative unanimous vote

The undersigned duly elected and qualified Executive Secretary of the Clay County Board of Education does hereby certify that Priscilla Mosley made motion that the above and foregoing resolution be adopted, seconded by ______ and unanimously adopted by the Clay County Board of Education at its meeting on August 6th, 2013, a quorum of said Board being present

SO CERTIFIED on this the 6th of August, 2013

353

Éxecutive Secretary

\sim T	A 37	CO	TINI	rv -
- N.I.	. А.Т	しんり	UIN	11

District No _ 1300

_				
\sim	choo		.	1
_	יחה	71 1	11071	יורוי
	<i>-</i> 11 L/L	. JI E.		11.41

DISTRICTIVE

2013-2014 AD VALOREM TAX REQUEST WORKSHEET

determini	ALCULATION Note The district is allowed to choose any of the three previousing the base. A fiscal year is defined as beginning October 1 and ending Septembersissippi Code Annotated (1972)	
Octo	/alorem Taxes Collected ober 1, 2012 through <u>JULY</u> , 2013	\$ 677,405
Antı	cipated Ad valorem taxes to be Collected AUGUST, 2013 through September 30_2013	53,754
≟ -Hom	nestead Reimbursement (2012-2013)	30,013
	Ad Valorem Tax Reduction Funds (2012-2013)	0
ADD	Ad Valorem Tax Escrow (2011-2012)	0
ADD	Ad Valorem Tax Shortfall Notes (2012-2013)	0
LESS	Ad Valorem Tax Escrow (2012-2013)	0
TOTAL	BASE	\$ 761,172
PLUS	4 % increase	30,447
PLUS	New Programs [Amount allowed under 37-57-104 This is the amount of the increase in local contribution over the prior year that MAY be requested outside of the 4-7% limitation.]	0
PLUS	Estimated Ad Valorem Tax on New Property	1,400
TOTAL	AD VALOREM TAX NEEDS	\$ 793,019
LESS	Ad Valorem Tax Escrow (2012-2013)	(0
NET AD	VALOREM TAX REQUEST FOR OPERATIONS (§37-57 104 thru 107)	\$ 793,019

	General Obligation Bonds (whether administered by taxing authority or school district)	\$	_
	Three Mill / 10-20 Year Notes		
	Shortfall		
	Voc Tech	_	
TH	IER AD VALOREM TAX REQUESTS (List and cite code authority)		

NOTE Proper communication between you and your levying authority is essential. Communicate to your levying authority that your district is requesting this amount in total and the total should be allocated as noted above. There should be no doubt that Homestead Reimbursement is to be considered by the levying authority in its calculation of the levies and not a concern of the school district at this point.

Return this form by November 30, 2013, to Melissa Barnes, Office of School Financial Services, MS Department of Education P O Box 771 Jackson, MS 39205-0771

				~~~
$\alpha$	ΛV	COL		$1 \mathbf{v}$
	$\sim$ 1	1.00	LILN	1 1

School District

District No

1300

#### 2013-2014 AD VALOREM TAX REQUEST WORKSHEET

		7.	
Ad V Octo	/alorem Taxes Collected bber 1, 2012 throughJULY, 2013	\$	677,405
LG' _a P	cipated Ad valorem taxes to be Collected  AUGUST, 2013 through September 30, 2013		53,754
Hom	estead Reimbursement (2012-2013)		30,013
ADD	Ad Valorem Tax Reduction Funds (2012-2013)		0
ADD	Ad Valorem Tax Escrow (2011-2012)		0
ADD	Ad Valorem Tax Shortfall Notes (2012-2013)		0
LESS	Ad Valorem Tax Escrow (2012-2013)		0
TOTAL E	BASE	\$	761,172
PLUS	% increase		30,447
ļ	New Programs [Amount allowed under 37-57-104 This is the amount of the increase in local contribution over the prior year that MAY be requested outside of the 4-7% limitation.]		0
PLUS	Estimated Ad Valorem Tax on New Property		1,400
TOTAL A	AD VALOREM TAX NEEDS	\$	793,019
LESS	Ad Valorem Tax Escrow (2012-2013)	(	0
NET AD	VALOREM TAX REQUEST FOR OPERATIONS (§37-57-104 thru 107)	\$	793,019

ortfall C Tech	General Obligation Bonds (whether administered by taxing authority or school district)	\$
oc Tech	Three Mill / 10-20 Year Notes	
	Shortfall	
VALOREM TAX REQUIECTS // set and attacked authority	Voc Tech	
VALUREM TAX REQUESTS (List and title code authority)	AD VALOREM TAX REQUESTS (List and cite code authority)	·
	<del></del>	+

NOTE Proper communication between you and your levying authority is essential. Communicate to your levying authority that your district is requesting this amount in total and the total should be allocated as noted above. There should be no doubt that Homestead Reimbursement is to be considered by the levying authority in its calculation of the levies and not a concern of the school district at this point.

Return this form by November 30, 2013, to Melissa Barnes, Office of School Financial Services, MS Department of Education, P O Box 771 Jackson, MS 39205-0771

ombining Budget Report General Fund Type or the year ending June 30 2014

Original __X Date App

06/27/2013

Amended ____

__ Date Approved _

		<del>_</del>			
	1120 DISTRICT MAINTENANCE	1130-SPECIAL EDUCATION FUND	1145 AT RISK	1151 ELEMENTARY ACTIVITY FUND	Combining Totals
Revenues				<u> FÇND</u>	
Local Sources	808 522 00	0 00	0 00	3 007 00	811 529 00
Intermediate Sources	0 00	0 00	0 00	0 00	0 00
State Sources	975 128 03	0 00	0 00	0 00	975 128 03
Federal Sources	23 000 00	0 00	0 00	0 00	23 000 00
Sixteenth Section Sources	0 00	0 00	0 00	0 00	0 00
Total Revenues	1 806 650 03	0 00	0 00	3 007 00	1 809 657 03
xpenditures					
Instruction	646 108 52	53 399 54	66 656 32	4 400 00	770 564 38
Support Services	1 824 913 08	34 716 79	0 00	0 00	1 859 629 87
Noninstructional Services	0 00	0 00	0 00	0 00	0 00
Sixteenth Section	0 00	0 00	0 00	0 00	0 00
Facilities Acquisition and Construction	0 00	0 00	0 00	0 00	0 00
Debt Service	0 00	0 00	0 00	0 00	0 00
Principal	0 00	0 00	0 00	0 00	0 00
Interest	0 00	0 00	0 00	0 00	0 00
Other	0 00	0 00	0 00	0 00	0 00
Total Expenditures	2 471 021 60	88 116 33	66 656 32	4 400 00	2 630 194 25
Excess(Deficiency) of Revenues Over Expenditures	664 371 57	88 116 33	-66 656 32	1 393 00	820 537 22

Combining Budget Report General Fund Type For the year ending June 30 2014

Original X Date Approved 06/27/2013

Amended

Date Approved

Other Financing Sources(Uses)	1120 DISTRICT MAINTENANCE	1130 SPECIAL EDUCATION FUND	<u>1145 AT RISK</u>	1151 ELEMENTARY ACTIVITY FUND	Combining Totals
Proceeds of General Obligation Bonds	0 00	0 00	0 00	0 00	0 00
Proceeds of Refunding Bonds	0 00	0 00	0 00	0 00	0 00
Proceeds of Loan(s)	0 00	0 00	0 00	0 00	0 00
Inception of Capital Lease(s)	0 00	0 00	0 00	0 00	0 00
Insurance Loss Recoveries	0 00	0 00	0 00	0 00	0 00
Sale of Transportation Equipment	0 00	0 00	0 00	0 00	0 00
Sale of Other Property	200 00	0 00	0 00	0 00	200 00
Indirect Costs	7 000 00	0 00	0 00	0 00	7 000 00
Other Transfers In	16 662 00	97 361 00	63 338 00	0 00	177 361 00
Payments to Escrow Agent	0 00	0 00	0 00	0 00	0 00
Miscellaneous Other Financing Sources	0 00	0 00	0 00	0 00	0 00
Indirect Costs Transfers Out	0 00	0 00	0 00	0 00	0 00
Other Transfers Out	195 699 29	0 00	0 00	0 00	195 699 29
Payment to Refunded Bond Escrow Agent	0 00	0 00	0 00	0 00	0 00
Payment to Qualified Zone Academy Debt Escrow Agent	0 00	0 00	0 00	0 00	0 00
Miscellaneous Other Finaricing Uses	0 00	0 00	0 00	0 00	0 00
Total Other Financing Sources(Uses)	171 837 29	97 361 00	63 338 00	0 00	11 138 29
Net Change in Fund Balances	836 208 86	9 244 67	3 318 32	1 393 00	831 675 51
Fund Balances / Retained Earnings					
July 1 2013	0 00	0 00	0 00	0 00	0 00
Prior period adjustments	0 00	0 00	0 00	0 00	0 00
July 1 2013 as restated	0 00	0 00	0 00	0 00	0 00
Increase(Decrease) in reserve for inventory	0 00	0 00	0 00	0 00	0 00
June 30 2014	836 208 86	9 244 67	3 318 32	1 393 00	831 675 51

Jombining Budget Report Special Revenue Fund Type For the year ending June 30 2014

Original X Date Ap

06/27/2013

Amended

ed _____ Date Approved

			<del></del>		
	2110 SCHOOL FOOD SERVICE	2 <u>112 FFVP</u>	2211 TITLE 1 A BASIC	2215-READING FIRST	2410 EEF BUILDINGS AND BUSES
Revenues					<u> </u>
Local Sources	13 700 00	0 00	0 00	0 00	0 00
Intermediate Sources	0 00	0 00	0 00	0 00	0 00
State Sources	1 500 00	0 00	0 00	0 00	15 012 00
Federal Sources	130 000 00	0 00	232 981 30	0 00	0 00
Sixteenth Section Sources	0 00	0 00	0 00	0 00	0 00
Total Revenues	145 200 00	0 00	232 981 30	0 00	15 012 00
Expenditures					
Instruction	0 00	0 00	118 473 22	0 00	0 00
Support Services	<b>4</b> 1 143 80	0 00	103 732 12	0 00	0 00
Noninstructional Services	166 284 78	0 00	1 000 00	0 00	0 00
Sixteenth Section	0 00	0 00	0 00	0 00	0 00
Facilities Acquisition and Construction	0 00	0 00	0 00	0 00	0 00
Debt Service	0 00	0 00	0 00	0 00	0 00
Principal	0 00	0 00	0 00	0 00	0 00
Interest	0 00	0 00	0 00	0 00	0 00
Other	0 00	0 00	0 00	0 00	0 00
Total Expenditures	207 428 58	0 00	223 205 34	0 00	0 00
Excess(Deficiency) of Revenues Over Expenditures	62 228 58	0 00	9 775 96	0 00	15 012 00
4					

Combining Budget Report Special Revenue Fund Type For the year ending June 30 2014

Original

X Date Approved

06/27/2013

Amended

____ Date Approved

Other Financing Sources(Uses)	2110 SCHOOL FOOD SERVICE	2112 FFVP	2211 TITLE 1 A BASIC	2215 READING FIRST	2410-EEF BUILDINGS AND BUSES
Proceeds of General Obligation Bonds	0 00	0 00	0 00	0 00	0 00
Proceeds of Refunding Bonds	0 00	0 00	0 00	0 00	0 00
Proceeds of Loan(s)	0 00	0.00	0 00	0 00	0 00
Inception of Capital Lease(s)	0 00	0 00	0 00	0 00	0 00
Insurance Loss Recoveries	0 00	0 00	0 00	0 00	0 00
Sale of Transportation Equipment	0.00	0 00	0 00	0 00	0 00
Sale of Other Property	0 00	0.00	0 00	0 00	0 00
Indirect Costs	0 00	0 00	0 00	0 00	0 00
Other Transfers In	35 000 00	0 00	0 00	0 00	0 00
Payments to Escrow Agent	0 00	0 00	0 00	0 00	0 00
Miscellaneous Other Financing Sources	0 00	0 00	0 00	0 00	0 00
Indirect Costs Transfers Out	0 00	0 00	7 852 0 <b>0</b>	0 00	0 00
Other Transfers Out	0 00	0 00	0 00	0 00	15 012 00
Payment to Refunded Bond Escrow Agent	0 00	0 00	0 00	0 00	0 00
Payment to Qualified Zone Academy Debt Escrow Agent	0 00	0 00	0 00	0 00	0 00
Miscellaneous Other Financing Uses	0 00	0 00	0 00	0 00	0 00
Total Other Financing Sources(Uses)	35 000 <b>00</b>	0 00	7 852 00	0 00	15 012 00
Net Change in Fund Balances	27 228 58	0 00	1 923 96	0 00	0 00
Fund Balances / Retained Earnings					
July 1 2013	0 00	0 00	0 00	0 00	0 00
Prior period adjustments	2 500 00	0 00	0 00	0 00	0 00
July 1 2013 as restated	2 500 00	0 00	0 00	0 00	0 00
Increase(Decrease) in reserve for inventory	0 00	0 00	0 00	0 00	0 00
June 30 2014	24 728 58	0 00	1 923 96	0 00	0 00

Combining Budget Report Special Revenue Fund Type

For the year ending June 30 2014

Original X Date Ap 06/27/2013

Amended

Date Approved

<del></del>	· <del></del>				
	2440-EEF CLASSROOM SUPPLIES & INS M	2511 TITLE 2 A JMP TCH QUAL	2515 E2T2 FORMULA GRANT	2562 TITLE LARRA	2556 PRESCHOOL ARRA
Revenues					
Local Sources	0 00	0 00	0 00	0 00	0 00
Intermediate Sources	0 00	0 00	0 00	0 00	0 00
State Sources	2 267 00	0 00	0 00	0 00	0 00
Federal Sources	0 00	42 348 00	0 00	0 00	0 00
Sixteenth Section Sources	0 00	0 00	0 00	0 00	0 00
Total Revenues	2 267 00	42 348 00	0 00	0 00	0 00
xpenditures					
Instruction	2 763 25	45 942 50	<b>0</b> 00	0 00	0 00
Support Services	0 00	5 782 65	0 00	0 00	0 00
Noninstructional Services	0 00	0 00	0 00	0 00	0 00
Sixteenth Section	0 00	0 00	0 00	0 00	0 00 🤇
Facilities Acquisition and Construction	0 00	0 00	0 00	0 00	0 00 C
Debt Service	0 00	0 00	0 00	0 00	0 00
Principal	0 00	0 00	0 00	0 00	0 00
Interest	<b>0</b> 00	0 00	0 00	0 00	0 00
Other	0 00	0 00	0 00	0 00	0 00
Total Expenditures	2 763 25	51 725 15	0 00	<b>0 0</b> 0	0 00
xcess(Deficiency) of Revenues Over Expenditures	-496 25	9 377 15	0 00	0 00	0 00

Combining Budget Report Special Revenue Fund Type For the year ending June 30, 2014

Original X Date Approved 06/27/2013

Amended _

__ Date Approved

SROOM & INS M 0 00 0 00 0 00 0 00 0 00 0 00 0 00	2511 TITLE 2 A IMP TCH QUAL  0 00  0 00  0 00  0 00  0 00  0 00  0 00	2515 E2T2 FORMULA GRANT  0 00  0 00  0 00  0 00  0 00	2562 TITLE I ARRA 0 00 0 00 0 00 0 00	2566 PRESCHOOL ARRA  0 00  0 00  0 00  0 00
0 00 0 00 0 00 0 00 0 00	0 00 0 00 0 00 0 00	0 00 0 00 0 00	0 00 0 00 0 00	0 00 0 00
0 00 0 00 0 00 0 00	0 00 0 00 0 00	0 00 0 00	0 00	0 00
0 00 0 00 0 00	0 00 0 00	0 00	0 00	
0 00 0 00	0 00			0.00
0 00		0 00		
	0.00		0 00	0 00
0 00	• • • • • • • • • • • • • • • • • • • •	0 00	0 00	0 00
	0 00	0 00	0 00	0 00
0 00	0 00	0 00	0 00	0 00
0 00	0 00	0 00	0 00	0 00
0 00	0 00	0 00	0 00	0 00
0 00	0 00	0 00	0 00	0 00
0 00	0 00	0 00	0 00	0 00
0 00	0 00	0 00	0 00	0 00
0 00	0 00	0 00	0 00	0 00
0 00	0 00	0 00	0 00	0 00
0 00	0 00	0 00	0 00	0 00
0 00	0 00	0 00	0 00	0 00
496 <b>25</b>	9 377 15	0.00	0 00	0 00
0 00	0 00	0 00	0 00	0 00
0 00	0 00	0 00	0 00	0 00
0 00	0 00	0 00	0 00	0 00
0 00	0 00	0 00	0 00	0 00
196 25	9 377 15	0 00	0 00	0 00
	0 00 496 25 0 00 0 00 0 00	0 00 0 000 496 25 9 377 15  0 00 0 00 0 00 00 0 00 00 0 00 000	0 00 0 0 0 0 0 0 0 0 0 0 0 0 0 0 0 0 0	0 00       0 00       0 00       0 00         496 25       9 377 15       0 00       0 00         0 00       0 00       0 00       0 00         0 00       0 00       0 00       0 00         0 00       0 00       0 00       0 00         0 00       0 00       0 00       0 00         0 00       0 00       0 00       0 00         0 00       0 00       0 00       0 00

Combining Budget Report Special Revenue Fund Type For the year ending June 30 2014

Original X Date Ap

06/27/2013

Amended

___ Date Approved

					=
	2567-ARRA E2T2	2569 SPED PART B ARRA	2610 SPED PART B REGULAR	2620 SPED PRE SCHOOL	2811 TITLE 4 DRUG FREE
Revenues					
Local Sources	0 00	0 00	0 00	0 00	0 00
Intermediate Sources	0 00	0 00	0 00	0 00	0 00
State Sources	0 00	0 00	0 00	0 00	0 00
Federal Sources	0 00	0 00	119 358 90	28 421 30	0 00
Sixteenth Section Sources	0 00	0 00	0 00	0 00	0 00
Total Revenues	0 00	0 00	119 358 90	28 421 30	0 00
Expenditures					
Instruction	0 00	0 00	45 031 50	27 429 51	0 00
Support Services	0 00	0 00	43 280 33	22 787 60	0 00
Noninstructional Services	0 00	0 00	872 83	0 00	0 00
Sixteenth Section	0 00	0 00	0 00	0 00	0 00
Facilities Acquisition and Construction	0 00	0 00	0 00	0 00	0 00
Debt Service	0 00	0 <b>0</b> 0	0 00	0 00	0 00
Principal	0 00	0 00	0 00	0 00	0 00
Interest	0 00	0 00	0 00	0 00	0 00
Other	0 00	0 00	0 00	0 00	0 00
Total Expenditures	0 00	0 00	<b>89 184 6</b> 6	50 217 11	0 00
Excess(Deficiency) of Revenues Over Expenditures	0 00	0 00	30 174 24	-21 795 81	0 00

Original

X Date Approved

06/27/2013

Combining Budget Report Special Revenue Fund Type For the year ending June 30 2014

Amended

_____ Date Approved

Other Financing Sources(Uses)	2567 ARRA E2T2	2569 SPED PART B ARRA	2610 SPED PART B REGULAR	2620 SPED PRE SCHOOL	2811 TITLE 4 DRUG FREE
Proceeds of General Obligation Bonds	0 00	0 00	0 00	0 00	0 00
Proceeds of Refunding Bonds	0 00	0 00	0 00	0 00	0 00
Proceeds of Loan(s)	0 00	0 00	0 00	0 00	0 00
Inception of Capital Lease(s)	0 00	0 00	0 00	0 00	0 00
Insurance Loss Recoveries	0 00	0 00	0 00	0 00	0 00
Sale of Transportation Equipment	0 00	0 00	0 00	0 00	0 00
Sale of Other Property	0 00	0 00	0 00	0 00	0 00
Indirect Costs	0 00	0 00	0 00	0 00	0 00
Other Transfers In	0 00	0 00	0 00	0 00	0 00
Payments to Escrow Agent	0 00	0 00	0 00	0 00	0 00
Miscellaneous Other Financing Sources	0 00	0 00	0 00	0 00	0 00
Indirect Costs Transfers Out	0 00	0 00	4 176 09	500 00	0 00
Other Transfers Out	0 00	0 00	0 00	0 00	0 00
Payment to Refunded Bond Escrow Agent	0 00	0 00	0 00	0 00	0 00
Payment to Qualified Zone Academy Debt Escrow Agent	0 00	0 00	0 00	0 00	0 00
Miscellaneous Other Financing Uses	0 00	0 00	0 00	0 00	0 00
Total Other Financing Sources(Uses)	0 00	0 00	-4 176 09	500 00	0 00
Net Change in Fund Balances	0 00	0 00	25 998 15	22 295 81	0 00
Fund Balances / Retained Earnings					
July 1 2013	0 00	0 00	0 00	0 00	0 00
Prior period adjustments	0 00	0 00	0 00	0 00	0 00
July 1 2013 as restated	0 00	0 00	0 00	0 00	0 00
Increase(Decrease) in reserve for inventory	0 00	0 00	0 00	0 00	0 00
June 30 2014	0 00	0 00	25 998 15	22 295 81	0 00

363

₹.3

Combining Budget Report Special Revenue Fund Type

Original X Date Ap

06/27/2013

For the year ending June 30 2014

Amended _____ Date Approved

			· · · · · · · · · · · · · · · · · · ·		
	2812 21ST CENTURY GRANT	2820-UNEMPLOYMENT COMP.	2830 FORESTRY ESCROW	2840 16TH SECTION INTEREST	2902 K 3 UNIVERSAL SCREENERS
Revenues					BONCEMENO
Local Sources	0 00	0 00	0 00	0 00	0 00
Intermediate Sources	0 00	0 00	0 00	0 00	0 00
State Sources	0 00	0 00	0 00	0 00	0 00
Federal Sources	2 946 00	0 00	0 00	1 500 00	0 00
Sixteenth Section Sources	0 00	0 00	0 00	7 194 00	0 00
Total Revenues	2 946 00	0 00	0 00	8 694 00	0 00
Expenditures					
Instruction	2 229 00	0 00	0 00	0 00	0 00
Support Services	717 00	0 00	0 00	0 00	0 00
Noninstructional Services	0 00	0 00	0 00	0 00	0 00
Sixteenth Section	0 00	0 00	3 215 00	0.00	0 00
Facilities Acquisition and Construction	0 00	0 00	0 00	0 00	0 00
Debt Service	0 00	0 00	0 00	0 00	0 00
Principal	0 00	0 00	0 00	0 00	0 00
Interest	0 00	0 00	0 00	0 00	0 00
Other	0 00	0 00	0 00	0 00	0 00
Total Expenditures	2 946 00	0 00	3 215 00	0 00	0 00
Excess(Deficiency) of Revenues Over Expenditures	0 00	0 00	3 215 00	8 694 00	0 00

Original

X Date Approved

06/27/2013

Combining Budget Report Special Revenue Fund Type For the year ending June 30, 2014

Amended

___ Date Approved

Other Financing Sources(Uses)	2812-21ST CENTURY GRANT	2820-UNEMPLOYMENT COMP.	2830 FORESTRY ESCROW	2840 16TH SECTION INTEREST	2902 K 3 UNIVERSAL SCREENERS
Proceeds of General Obligation Bonds	0 00	0 00	0 00	0 00	0 00
Proceeds of Refunding Bonds	0 00	0 00	0 00	0 00	0 00
Proceeds of Loan(s)	0 00	0 00	0 00	0 00	0 00
Inception of Capital Lease(s)	0 00	0 00	0 00	0 00	0 00
Insurance Loss Recoveries	0 00	0 00	0 00	0 00	0 00
Sale of Transportation Equipment	0 00	0 00	0 00	0 00	0 00
Sale of Other Property	0 00	0 00	0 00	0 00	0 00
Indirect Costs	0 00	0 00	0 00	0 00	0 00
Other Transfers In	0 00	0 00	0 00	0 00	0 00
Payments to Escrow Agent	0 00	0 00	0 00	0 00	0 00
Miscellaneous Other Financing Sources	0 00	0 00	0 00	0 00	0 00
Indirect Costs Transfers Out	0 00	0 00	0 00	0 00	0 00
Other Transfers Out	0 00	0 00	0 00	1 500 00	0 00
Payment to Refunded Bond Escrow Agent	0 00	0 00	0 00	0 00	0 00
Payment to Qualified Zone Academy Debt Escrow Agent	0 00	0 00	0 00	0 00	0 00
Miscellaneous Other Financing Uses	0 00	0 00	0 00	0 00	0 00
Total Other Financing Sources(Uses)	0 00	0 00	0 00	1 500 00	0 00
Net Change in Fund Balances	0 00	0 00	3 215 00	7 194 00	0 00
Fund Balances / Retained Earnings					
July 1 2013	0 00	0 00	0 00	0 00	0 00
Prior period adjustments	0 00	0 00	0 00	0 00	0 00
July 1 2013 as restated	0 00	0 00	0 00	0 00	0 00
Increase(Decrease) in reserve for inventory	0 00	0 00	0 00	0 00	0 00
June 30 2014	0 00	0 00	-3 215 00	7 194 00	0 00

LAY COUNTY SCHOOL DISTRICT  Combining Budget Report Special Revenue Fund Typ  For the year ending June 30, 2014	e	Original Amended	Date Approved	06/27/2013	_	
	Combining Totals					_
Revenues						
Local Sources	13 700 00					
Intermediate Sources	0 00					
State Sources	18 779 00					
Federal Sources	557 555 50					
Sixteenth Section Sources	7 194 00					
Total Revenues	597,228 50					
Expenditures						
Instruction	241 868 98					
Support Services	217 443 50					366
Noninstructional Services	168 157 61					36
Sixteenth Section	3 215 00					
Facilities Acquisition and Construction	0 00					
Debt Service	0 00					
Principal	0 00					
Interest	0 00					
Other	0 00					
Total Expenditures	630 685 09					
Excess(Deficiency) of Revenues Over Expenditures	-33 456 59					

**CLAY COUNTY SCHOOL DISTRICT** 06/27/2013 Original X Date Approved Combining Budget Report Special Revenue Fund Type Date Approved Amended For the year ending June 30 2014 Combining Totals Other Financing Sources(Uses) Proceeds of General Obligation Bonds 0 00 Proceeds of Refunding Bonds 0 00 0 00 Proceeds of Loan(s) 0 00 Inception of Capital Lease(s) 0.00 Insurance Loss Recoveries Sale of Transportation Equipment 0 00 Sale of Other Property 0.00 0.00 Indirect Costs 35 000 00 Other Transfers In 0.00 Payments to Escrow Agent

> 0 00 12 528 09

> > 0 00

0 00

0.00

0 00

2 500 00 2 500 00

24 996 68

5 959 91

27 496 68

16 512 00

Miscellaneous Other Financing Sources

Payment to Refunded Bond Escrow Agent

Miscellaneous Other Financing Uses

Net Change in Fund Balances
Fund Balances / Retained Earnings

Prior period adjustments

July 1 2013 as restated

Total Other Financing Sources(Uses)

Increase(Decrease) in reserve for inventory

Payment to Qualified Zone Academy Debt Escrow Agent

Indirect Costs Transfers Out

Other Transfers Out

July 1 2013

Јиле 30 2014

CLAY COUNTY SCHOOL DISTRICT Combining Budget Report Capital Project Fund Type For the year ending June 30, 2014		Original X Date Ap	06/27/2013
	3021 BLDG PROJECTS (LOCAL FUNDS)	Combining Totals	
Revenues			
Local Sources	0 00	0 00	
Intermediate Sources	0 00	0 00	
State Sources	<b>0 0</b> 0	0 00	
Federal Sources	0 00	0 00	
Sixteenth Section Sources	0 00	0 00	
Total Revenues	0 00	0 00	
expenditures			
Instruction	0 00	0 00	
Support Services	0 00	0 00	
Noninstructional Services	0 00	0.00	
			•

0.00

0 00 0.00

0 00

0 00

0.00

0.00

0 00

0.00

0 00

0 00

0.00

0 00

0.00

0 00

0 00

Facilities Acquisition and Construction

Excess(Deficiency) of Revenues Over Expenditures

Sixteenth Section

Debt Service

Principal

Interest

**Total Expenditures** 

Other

Combining Budget Report Capital Project Fund Type For the year ending June 30, 2014

Other Financing Sources(Uses)	3021 BLDG, PROJECTS (LOCAL FUNDS)	Combining Totals	
Proceeds of General Obligation Bonds	0 00	0 <b>00</b>	
Proceeds of Refunding Bonds	0 00	0 00	
Proceeds of Loan(s)	0 00	0 00	
Inception of Capital Lease(s)	0 00	0 00	
Insurance Loss Recoveries	0 00	0 00	
Sale of Transportation Equipment	0 00	0 00	
Sale of Other Property	0 00	0 00	
Indirect Costs	0 00	0 00	
Other Transfers In	0 00	0 00	
Payments to Escrow Agent	0 00	0 00	
Miscellaneous Other Financing Sources	0 00	0 00	တ
Indirect Costs Transfers Out	0 00	0 00	9
Other Transfers Out	0 00	0 00	က
Payment to Refunded Bond Escrow Agent	0 00	0 00	
Payment to Qualified Zone Academy Debt Escrow Agent	0 00	0 00	
Miscellaneous Other Financing Uses	0 00	0 00	
Total Other Financing Sources(Uses)	0 00	0 00	
Net Change in Fund Balances	0 00	0 00	
Fund Balances / Retained Earnings			
July 1 2013	0 00	0 00	
Prior period adjustments	0 00	0 00	
July 1 2013 as restated	0 00	0 00	
Increase(Decrease) in reserve for inventory	0 00	0 00	
June 30 2014	0 00	0 00	

1.4

CLAY COUNTY SCHOOL DISTRIC	;
----------------------------	---

Combining Budget Report Debt Service Fund Type
or the year ending June 30 2014

 Original
 X
 Date Apj
 06/27/2013

 Amended
 ______ Date Approved
 _______

	4901 DEBT RETIREMENT FUND	Combining Totals
Revenues		
Local Sources	0 00	0 00
Intermediate Sources	0 00	0 00
State Sources	0 00	0 00
Federal Sources	0 00	0 00
Sixteenth Section Sources	0 00	0 00
Total Revenues	0 00	0 00
Expenditures		
Instruction	0 00	0 00
Support Services	0 00	0 00
Noninstructional Services	0 00	0 00
Sixteenth Section	0 00	0 00
Facilities Acquisition and Construction	0 00	0 00
Debt Service	0 00	0 00
Principal	0 00	0 00
Interest	0 00	0 00
Other	0 00	0 00
Total Expenditures	0 00	0 00
Excess(Deficiency) of Revenues Over Expenditures	0 00	0 00

CLAY COUNTY SCHOOL DISTRICT  Combining Budget Report Debt Service Fund Type For the year ending June 30, 2014	pe		Date Approved Date Approved	06/27/2013	
Other Financing Sources(Uses)	4901 DEBT RETIREMENT FUND	Combining Totals			
Proceeds of General Obligation Bonds	0 00	0 00			
Proceeds of Refunding Bonds	0 00	0 00			
Proceeds of Loan(s)	0 00	0 00			
Inception of Capital Lease(s)	0 00	0 00			
Insurance Loss Recoveries	0 00	0 00			
Sale of Transportation Equipment	0 00	0 00			
Sale of Other Property	0 00	0 00			
Indirect Costs	0 00	0 00			
Other Transfers In	0 00	0 00			
Payments to Escrow Agent	0 00	0 00			
Miscellaneous Other Financing Sources	0 00	0.00			-
Indirect Costs Transfers Out	0 00	0 00			<b>!~</b>
Other Transfers Out	0 00	0 00			က
Payment to Refunded Bond Escrow Agent	0 00	0 00			
Payment to Qualified Zone Academy Debt Escrow Agent	0 00	0 00			
Miscellaneous Other Financing Uses	0 00	0 00			
Total Other Financing Sources(Uses)	0 00	0 00			
Net Change in Fund Balances	0 00	0 00			
Fund Balances / Retained Earnings					
July 1 2013	0 00	0 00			
Prior period adjustments	0 00	0 00			

0 00

0 00

0 00

0 00

0.00

0.00

July 1 2013 as restated

June 30 2014

Increase(Decrease) in reserve for inventory

Combining Budget Report Enterprise Fund Type For the year ending June 30, 2014		Original Amended	X Date App  Date Approved	06/27/2013	<del>-</del>
Revenues	<u>Combining Totals</u>				
Local Sources	0 00				
Intermediate Sources	0 00				
State Sources	0 00				
Federal Sources	0 00				
Sixteenth Section Sources	0 00				
Total Revenues	0 00				
Expenditures					
Instruction	0 00				
Support Services	0 00				
Noninstructional Services	0 00				2
Sixteenth Section	0 00				<b>-</b>
Facilities Acquisition and Construction	0 00				က
Debt Service	0 00				
Principal	0 00				
Interest	0 00				

0 00

0 00

0 00

Other

Total Expenditures

Excess(Deficiency) of Revenues Over Expenditures

Combining Budget Report Enterprise Fund Type For the year ending June 30 2014

Other Financing Sources(Uses)	Combining Totals
Proceeds of General Obligation Bonds	0 00
Proceeds of Refunding Bonds	0 00
Proceeds of Loan(s)	0 00
Inception of Capital Lease(s)	0 00
Insurance Loss Recoveries	0 00
Sale of Transportation Equipment	0 00
Sale of Other Property	0 00
Indirect Costs	0 00
Other Transfers In	0 00
Payments to Escrow Agent	0 00
Miscellaneous Other Financing Sources	0 00
Indirect Costs Transfers Out	0 00
Other Transfers Out	0 00
Payment to Refunded Bond Escrow Agent	0 00
Payment to Qualified Zone Academy Debt Escrow Agent	0 00
Miscellaneous Other Financing Uses	0 00
Total Other Financing Sources(Uses)	0 00
Net Change in Fund Balances	0 00
Fund Balances / Retained Earnings	
July 1 2013	0 00
Prior period adjustments	0 00
July 1 2013 as restated	0 00
Increase(Decrease) in reserve for inventory	0 00
June 30 2014	0 00

CLAY COUNTY SCHOOL DISTRICT		Original	Х	Date Ap	06/27/2013	
Combining Budget Report Internal Service Fund Type For the year ending June 30, 2014		Amended	<u> </u>	_ Date Approved		
	Combining Totals					
Revenues						
Local Sources	0 00					
Intermediate Sources	0 00					
State Sources	0 00					
Federal Sources	0 00					
Sixteenth Section Sources	0 00					
Total Revenues	0 00					
Expenditures						
Instruction	0 00					
Support Services	0 00					
Noninstructional Services	0 00					7.4
Sixteenth Section	0 00					က်
Facilities Acquisition and Construction	0 00					
Debt Service	0 00					•
Principal	0 00					
Interest	<b>0</b> 00					
Other	0 00					
Total Expenditures	0 00					

0 00

Excess(Deficiency) of Revenues Over Expenditures

Combining Budget Report Internal Service Fund Type For the year ending June 30, 2014

Original X Date Approved 06/27/2013

Amended ____ Date Approved _____

Other Financing Sources(Uses)	Combining Totals	
Proceeds of General Obligation Bonds	0 00	
Proceeds of Refunding Bonds	0 00	
Proceeds of Loan(s)	0 00	
Inception of Capital Lease(s)	0 00	
Insurance Loss Recoveries	0 00	
Sale of Transportation Equipment	0 00	
Sale of Other Property	0 00	
Indirect Costs	0 00	
Other Transfers In	0 00	
Payments to Escrow Agent	0 00	
Miscellaneous Other Financing Sources	0 00	
Indirect Costs Transfers Out	0 00	
Other Transfers Out	0 00	
Payment to Refunded Bond Escrow Agent	0 00	
Payment to Qualified Zone Academy Debt Escrow Agent	0 00	
Miscellaneous Other Financing Uses	0 00	
Total Other Financing Sources(Uses)	0 00	
Net Change in Fund Balances	0 00	
Fund Balances / Retained Earnings		
July 1 2013	0 00	
Prior period adjustments	0 00	
July 1 2013 as restated	0 00	
Increase(Decrease) in reserve for inventory	0 00	
June 30 2014	0 00	

375

Combining Budget Report Permanent Fund Type For the year ending June 30 2014

Original	<u> </u>	Date Ap	06/27/2013
Amended		_ Date Approved	

	7211 SIXTEENTH SECTION PRINCIPAL FD	Combining Totals
Revenues	<del></del>	
Local Sources	0 00	0 00
Intermediate Sources	0 00	0 00
State Sources	0 00	0 00
Federal Sources	0 00	0 00
Sixteenth Section Sources	150 00	150 00
Total Revenues	150 00	150 00
Expenditures		
Instruction	0 00	0 00
Support Services	0 00	0 00
Noninstructional Services	0 00	0 00
Sixteenth Section	0 00	0 00
Facilities Acquisition and Construction	0 00	0 00
Debt Service	0 00	0 00
Principal	0 00	0 00
Interest	0 00	0 00
Other	0 00	0 00
Total Expenditures	0 00	0 00
Excess(Deficiency) of Revenues Over Expenditures	150 00	150 <b>00</b>

Combining Budget Report Permanent Fund Type For the year ending June 30, 2014

Other Financing Sources(Uses)	7211 SIXTEENTH SECTION PRINCIPAL ED	Combining Totals	
Proceeds of General Obligation Bonds	0.00	0 00	
Proceeds of Refunding Bonds	0 00	0 00	
Proceeds of Loan(s)	0 00	0 00	
Inception of Capital Lease(s)	0 00	0 <b>00</b>	
Insurance Loss Recoveries	0 00	0 00	
Sale of Transportation Equipment	0 00	0 00	
Sale of Other Property	0 00	0 00	
Indirect Costs	0 00	0 00	
Other Transfers In	0 00	0 00	
Payments to Escrow Agent	0 00	0 00	
Miscellaneous Other Financing Sources	0 00	0 00	
Indirect Costs Transfers Out	0 00	0 00	
Other Transfers Out	150 00	150 00	
Payment to Refunded Bond Escrow Agent	0 00	0 00	
Payment to Qualified Zone Academy Debt Escrow Agent	0 <b>00</b>	0 00	
Miscellaneous Other Financing Uses	0 00	0 00	
Total Other Financing Sources(Uses)	150 00	150 00	
Net Change in Fund Balances	0 00	0 00	
Fund Balances / Retained Earnings			
July 1 2013	0 00	0 00	
Prior period adjustments	0 00	0 00	
July 1 2013 as restated	0 00	0 00	
Increase(Decrease) in reserve for inventory	0 00	0 00	
June 30 2014	0 00	0 00	

Combining Budget Report Fiduciary Fund Type For the year ending June 30, 2014

Original X Date Ap

06/27/2013

Amended

_ Date Approved

	7310-PAYROLL CLEARING	7600-ACCOUNTS PAYARI F	Combining Totals	
Revenues		7600-ACCOUNTS PAYABLE CLEARING FUND	2011011110 - Odais	
Local Sources	0 00	0 00	0 00	
Intermediate Sources	0 00	0 00	0 00	
State Sources	0 00	0 00	0 00	
Federal Sources	0 00	0 00	<b>0 0</b> 0	
Sixteenth Section Sources	0 00	0 00	0 00	
Total Revenues	0 00	0 00	0 00	
Expenditures				
Instruction	0 00	0 00	0 00	
Support Services	0 00	0 00	0 00	
Noninstructional Services	0 00	0 00	0 00	
Sixteenth Section	0 00	0 00	0 00	\$2
Facilities Acquisition and Construction	0 00	0 00	0 00	37
Debt Service	0 00	0 00	0 00	
Principal	0 00	<b>0 0</b> 0	0 00	~
Interest	0 00	0 00	0 00	<b></b> .
Other	0 00	0 00	0 00	
Total Expenditures	0 00	0 00	<b>0 0</b> 0	
Excess(Deficiency) of Revenues Over Expenditures	0 00	0 00	0 00	

Combining Budget Report Fiduciary Fund Type For the year ending June 30 2014 Original X

X Date Approved

06/27/2013

Amended

____ Date Approved

Other Financing Sources(Uses)	7310 PAYROLL CLEARING	7500 ACCOUNTS PAYABLE CLEARING FUND	Combining Totals	
Proceeds of General Obligation Bonds	0 00	0 00	0 00	
Proceeds of Refunding Bonds	0 00	0 00	0 00	
Proceeds of Loan(s)	0 00	0 00	0 00	
Inception of Capital Lease(s)	0 00	0 00	0 00	
Insurance Loss Recoveries	0 00	0 00	0 00	
Sale of Transportation Equipment	0 00	0 00	0 00	
Sale of Other Property	0 00	0 00	0 00	
Indirect Costs	0 00	0 00	0 00	
Other Transfers In	0 00	0 00	0 00	
Payments to Escrow Agent	0 00	0 00	0 00	
Miscellaneous Other Financing Sources	0 00	0 00	0 00	
Indirect Costs Transfers Out	0 00	0 00	0 00	6
Other Transfers Out	0 00	0 00	0 00	<b>~</b>
Payment to Refunded Bond Escrow Agent	0 00	0 00	0 00	က
Payment to Qualified Zone Academy Debt Escrow Agent	0 00	0 00	0 00	
Miscellaneous Other Financing Uses	0 00	0 00	0 00	,
Total Other Financing Sources(Uses)	0 00	0 00	0 00	
Net Change in Fund Balances	0 00	0 00	0 00	
Fund Balances / Retained Earnings				
July 1 2013	0 00	0 00	0 00	
Prior period adjustments	0 00	0 00	0 00	
July 1 2013 as restated	0 00	0 00	0 00	
Increase(Decrease) in reserve for inventory	0 00	0 00	0 00	
June 30 2014	0 00	0 00	0 00	

ı

LAY COUNTY S	CHOOL DISTRICT	Original	X Date Apr	U GU 06/27/2013	
or the year ending	g June 30, 2014	Amended	Date Appr	roved	<del></del>
	al Combining Budget Report has been appi ed <u>6 /3 7 /3 0 /3</u>	roved by the school board as not	ted in our		
oard President	1 1/2	્ર (signature)	Date	6/27/13	
	HANIE Valmen	(printed name)	Date	(0/27/2013	
oard Secretary	Augusta a Corpo	(signature)	Date	- La Haro I	

(signature) (printed name)

Board Secretary

Combining Budget Report General Fund Type For the year ending June 30, 2014

Original X Date Approved 06/27/2013

Amended _____ Date Approved

			. <u>. – </u>		
	1120 DISTRICT MAINTENANCE	1130-SPECIAL EDUCATION FUND	1145 AT RISK	1151 ELEMENTARY ACTIVITY FUND	Combining Totals
Revenues				1.0110	
Local Sources	808 522 00	0 00	0 00	3 007 00	811 529 00
Intermediate Sources	0.00	0 00	0 00	0 00	0 00
State Sources	975 128 03	0 00	0 00	0 00	975 128 03
Federal Sources	23 000 00	0 00	0 00	0 00	23 000 00
Sixteenth Section Sources	0 00	0 00	0 00	0 00	0 00
Total Revenues	1 806 650 03	0 00	0 00	3 007 00	1 809 657 03
Expenditures					
Instruction	646 108 52	53 399 54	66 656 32	4 400 00	770 564 38
Support Services	1 824 913 08	34 716 79	0 00	0 00	1 859 629 87
Noninstructional Services	0 00	0 00	0 00	0 00	0 00
Sixteenth Section	0 00	0 00	0 00	0 00	0 00
Facilities Acquisition and Construction	<b>0</b> 00	0 00	0 00	0 00	0 00
Debt Service	0 00	0 00	0 00	0 00	0 00
Principal	0 00	0 00	0 00	0 00	0 00
Interest	0 00	0 00	0 00	0 00	0 00
Other	0 00	0 00	0 00	0 00	0 00
Total Expenditures	2 471 021 60	88 116 33	66 656 32	4 400 00	2 630 194 25
Excess(Deficiency) of Revenues Over Expenditures	664 371 57	88 116 33	66 656 32	1 393 00	820 537 22

Combining Budget Report General Fund Type
For the year ending June 30 2014

Original X Date Apr

06/27/2013

Amended

_ Date Approved

Other Financing Sources(Uses)	1120 DISTRICT MAINTENANCE	1130-SPECIAL EDUCATION FUND	<u>1145 AT RISK</u>	1151 ELEMENTARY ACTIVITY FUND	Combining Totals	
Proceeds of General Obligation Bonds	0 00	0 00	0 00	0 00	0 00	
Proceeds of Refunding Bonds	0 00	0 00	0 00	0 00	0 00	
Proceeds of Loan(s)	0 00	0 00	0 00	0 00	0 00	
Inception of Capital Lease(s)	0 00	0 00	0 00	0 00	0 00	
Insurance Loss Recoveries	0 00	0 00	0 00	0 00	0 00	
Sale of Transportation Equipment	0 00	0 00	0 00	0 00	0 00	
Sale of Other Property	200 00	0 00	0 00	0 00	200 00	
Indirect Costs	7 000 00	0 00	0 00	0 00	7 000 00	
Other Transfers In	16 662 00	97 361 00	63 338 00	0 00	177 361 00	
Payments to Escrow Agent	0 00	0 00	0 00	0 00	0 00	<b>8</b> 5
Miscellaneous Other Financing Sources	0 00	0 00	0 00	0 00	0 00	$\widetilde{\widetilde{\kappa}}$
Indirect Costs Transfers Out	0 00	0 00	0 00	0 00	0 00	
Other Transfers Out	195 699 29	0 00	0 00	0 00	195 699 29	
Payment to Refunded Bond Escrow Agent	0 00	0 00	0 00	0 00	0 00	
Payment to Qualified Zone Academy Debt Escrow Agent	0 00	0 00	0 00	0 00	0 00	
Miscellaneous Other Financing Uses	0 00	0 00	0 00	0 00	0 00	
Total Other Financing Sources(Uses)	171 837 29	97 361 00	63 338 00	0 00	11 138 29	
Net Change in Fund Balances	836 208 86	9 244 67	3 318 32	1 393 00	831 675 51	
Fund Balances / Retained Earnings						
July 1 2013	0 00	0 00	0 00	0 00	0 00	
Prior period adjustments	0 00	0 00	0 00	0 00	0 00	
July 1 2013 as restated	0 00	0 00	0 00	0 00	0 00	
Increase(Decrease) in reserve for inventory	0 00	0 00	0 00	0 00	0 00	
June 30 2014	836 208 86	9 244 67	3 318 32	1 393 00	831 675 51	

Original

X Date Approved

06/27/2013

Combining Budget Report Special Revenue Fund Type For the year ending June 30 2014

Amended

_ Date Approved

	2110-SCHOOL FOOD SERVICE	2112 FFVP	2211 TITLE 1 A BASIC	2215 READING FIRST	2410 EEF BUILDINGS AND	-
Revenues					BUSES	
Local Sources	13 700 00	0 00	0 00	0 00	0 00	
Intermediate Sources	0 00	0 00	0 00	0 00	0 00	
State Sources	1 500 00	0 00	0 00	0 00	15 012 00	
Federal Sources	130 000 00	0 00	232 981 30	0 00	0 00	
Sixteenth Section Sources	0 00	0 00	0 00	0 00	0 00	
Total Revenues	145 200 00	0 00	232 981 30	0 00	15 012 00	
Expenditures						
Instruction	0 00	0 00	118 473 22	0 00	0 00	
Support Services	41 143 80	0 00	103 732 12	0 00	0 00	
Noninstructional Services	166 284 78	0 00	1 000 00	0 00	0 00	
Sixteenth Section	0 00	0 00	0 00	0 00	0 00	6
Facilities Acquisition and Construction	0 00	0 00	0 00	0.00	0 00	Č
Debt Service	0 00	0 00	0 00	0 00	0 00	
Principal	0 00	0 00	0 00	0 00	0 00	
Interest	0 00	0 00	0 00	0 00	0 00	
Other	0 00	0 00	0 00	0 00	0 00	
Total Expenditures	207 428 58	0 00	223 205 34	0 00	0 00	
Excess(Deficiency) of Revenues Over Expenditures	62 228 58	0 00	9 775 96	0 00	15 012 00	

Original

X Date Apr

06/27/2013

Combining Budget Report Special Revenue Fund Type
For the year ending June 30, 2014

Amended

Date Approved

2410 EEF BUILDINGS AND BUSES Other Financing Sources(Uses) 2110 SCHOOL FOOD SERVICE 2112 FFVP 2211 TITLE 1 A BASIC 2215 READING FIRST Proceeds of General Obligation Bonds 0.00 0.00 0.00 0 00 0.00 Proceeds of Refunding Bonds 0.00 0 00 0.00 0 00 0 00 Proceeds of Loan(s) 0.000.00 0.00 0.00 0.00 Inception of Capital Lease(s) 0.00 0 00 0.00 0 00 0.00 Insurance Loss Recoveries 0.00 0 00 0.00 0.00 0.00 Sale of Transportation Equipment 0.00 0.00 0.00 0 00 0.00 Sale of Other Property 0.00 0 00 0 00 0.00 0.00 Indirect Costs 0.00 0 00 0.00 0.00 0.00 Other Transfers In 35 000 00 0 00 0.00 0.00 0.00 Payments to Escrow Agent 0 00 0 00 0.00 0.00 0 00 Miscellaneous Other Financing Sources 0.00 0.00 0.00 0.00 0.00 Indirect Costs Transfers Out 0 00 🚤 0 00 0.00 7 852 00 0.00 Other Transfers Out 0.00 0.00 0.0015 012 00 💢 0 00 Payment to Refunded Bond Escrow Agent 0 00 0 00 0.00 0.00 0.00 Payment to Qualified Zone Academy Debt Escrow Agent 0 00 0 00 0.00 0.00 000Miscellaneous Other Financing Uses 0 00 0 00 0.00 0 00 0 00 Total Other Financing Sources(Uses) 35 000 00 0 00 -7 852 00 0 00 15 012 00 Net Change in Fund Balances -27 228 58 0.00 1 923 96 0 00 0.00 Fund Balances / Retained Earnings July 1 2013 0 00 0 00 0.00 0 00 0 00 Prior period adjustments 2 500 00 0 00 0.00 0.00 0.00 July 1 2013 as restated 2 500 00 0 00 0.00 0.00 0.00 Increase(Decrease) in reserve for inventory 0 00 0 00 0 00 0.00 0.00 June 30 2014 24 728 58 0.00 1 923 96 0 00 0.00

Combining Budget Report Special Revenue Fund Type

For the year ending June 30, 2014

Original X Date Approved 06/27/2013

Amended Date Approved

	2440 EEF CLASSROOM SUPPLIES & INS M	2511 TITLE 2 A IMP TCH QUAL	2515 E2T2 FORMULA GRANT	25 <u>82 TITLE   ARRA</u>	2566 PRESCHOOL ARRA
Revenues					
Local Sources	0 00	0 00	0 00	0 00	0 00
Intermediate Sources	0 00	0 00	0 00	0 00	0 00
State Sources	2 267 00	0 00	0 00	0 00	0 00
Federal Sources	0 00	42 348 00	0 00	0 00	0 00
Sixteenth Section Sources	0 00	0 00	0 00	0 00	0 00
Total Revenues	2 267 00	42 348 00	0 00	0 00	0 00
Expenditures					
Instruction	2,763 25	45 942 50	0 00	0 00	0 00
Support Services	0 00	5 782 65	0 00	0 00	0 00
Noninstructional Services	0 00	0 00	0 00	0 00	0 00
Sixteenth Section	0 00	0 00	0 00	0 00	0 00
Facilities Acquisition and Construction	0 00	0 00	0 00	0 00	0 00
Debt Service	0 00	0 00	0 00	0 00	0 00 6
Principal	0 00	0 00	0 00	0 00	0 00
Interest	0 00	0 00	0 00	0 00	0 00
Other	0 00	0 00	0 00	0 00	0 00
Total Expenditures	2 763 25	51 725 15	0 00	0 00	0 00
Excess(Deficiency) of Revenues Over Expenditures	496 25	9 377 15	0 00	0 00	0 00

Combining Budget Report Special Revenue Fund Type For the year ending June 30, 2014

Original X Date Api

06/27/2013

Amended

Date Approved

Other Financing Sources(Uses)	2440 EEF CLASSROOM SUPPLIES & INS M	2511 TITLE 2 A IMP TCH QUAL	2515 E2T2 FORMULA GRANT	2562 TITLE I ARRA	2566 PRESCHOOL ARRA
Proceeds of General Obligation Bonds	<u>SUPPLIES &amp; INS M</u> 0 <b>0</b> 0	0 00	0 00	0 00	0 00
Proceeds of Refunding Bonds	0 00	0 00	0 00	0 00	0 00
Proceeds of Loan(s)	0 00	0 00	0 00	0 00	0 00
Inception of Capital Lease(s)	0 00	0 00	<b>0</b> 00	0 00	0 00
Insurance Loss Recoveries	0 00	0 00	0 00	0 00	0 00
Sale of Transportation Equipment	0 00	0 00	0 00	0 00	0 00
Sale of Other Property	<b>0</b> 00	0 00	0 00	0 00	0 00
Indirect Costs	0 00	0 00	0 00	0 00	0 00
Other Transfers In	0 00	0 00	0 00	0 00	0 00
Payments to Escrow Agent	0 00	0 00	0 00	0 00	0 00
Miscellaneous Other Financing Sources	0 00	0 00	0 00	0 00	0 00 9
Indirect Costs Transfers Out	0 00	0 00	0 00	0 00	000 🕱
Other Transfers Out	0 00	0 00	0 00	0 00	000 س
Payment to Refunded Bond Escrow Agent	0 00	0 00	0 00	0 00	0 00
Payment to Qualified Zone Academy Debt Escrow Agent	0 00	0 00	0 00	0 00	0 00
Miscellaneous Other Financing Uses	0 00	0 00	0 00	0 00	0 00
Total Other Financing Sources(Uses)	0 00	0 00	0 00	0 00	0 00
Net Change in Fund Balances	-496 25	9 377 15	0 00	0 00	0 00
Fund Balances / Retained Earnings					
July 1 2013	0 00	0 00	0 00	0 00	0 00
Prior period adjustments	0 00	0 00	0 00	0 00	0 00
July 1 2013 as restated	0 00	0 00	0 00	0 00	0 00
Increase(Decrease) in reserve for inventory	0 00	0 00	0 00	0 00	0 00
June 30 2014	-496 25	9 377 15	0 00	0 00	0 00
4					

Combining Budget Report Special Revenue Fund Type For the year ending June 30 2014

Original X Date Approved 06/27/2013

Amended _____ Date Approved

	2567 ARRA E2T2	2569 SPED PART 8 ARRA	2610 SPED PART B REGULAR	2620 SPED PRE SCHOOL	2811 TITLE 4 DRUG FREE
Revenues					
Local Sources	0 00	0 00	0 00	0 00	0 00
Intermediate Sources	0 00	0 00	0 00	0 00	0 00
State Sources	0 00	0 00	0 00	0 00	0 00
Federal Sources	0 00	0 00	119 358 90	28 421 30	0 00
Sixteenth Section Sources	0 00	0 00	0 00	0 00	0 00
Total Revenues	0 00	0 00	119 358 90	28 421 30	0 00
Expenditures					
Instruction	0 00	0 00	45 031 50	27 429 51	0 00
Support Services	0 00	0 00	43 280 33	22 787 60	0 00
Noninstructional Services	0 00	0 00	872 83	0 00	0 00
Sixteenth Section	0 00	0 00	0 00	0 00	0 00
Facilities Acquisition and Construction	0 00	0 00	0 00	0 00	0 00
Debt Service	0 00	0 00	0 00	0 00	0.00 0
Principal	0 00	0 00	0 00	0 00	0 00 🕥
Interest	0 00	0 00	0 00	0 00	0 00
Other	0 <b>00</b>	0 00	0 00	0 00	0 00
Total Expenditures	0 00	0 00	89 184 66	50 217 11	0 00
Excess(Deficiency) of Revenues Over Expenditures	0 00	0 00	30 174 24	21 795 81	0 00

- 1

X Date App

06/27/2013

Combining Budget Report Special Revenue Fund Type
For the year ending June 30 2014

Amended

Original

_ Date Approved

Other Financing Sources(Uses)	2567-ARRA E2T2	2589 SPED PART B ARRA	2610-SPED PART B REGULAR	2620-SPED PRE SCHOOL	2811 TITLE 4 DRUG FREE
Proceeds of General Obligation Bonds	0 00	0 00	0 00	0 00	0 00
Proceeds of Refunding Bonds	0 00	0 00	0 00	0 00	0 00
Proceeds of Loan(s)	0 00	0 00	0 00	0 00	0 00
Inception of Capital Lease(s)	0 00	0 00	0 00	<b>0 0</b> 0	0 00
Insurance Loss Recoveries	0 00	0 00	0 00	0 00	0 00
Sale of Transportation Equipment	0 00	0 00	0 00	0 00	0 00
Sale of Other Property	0 00	0 00	0 00	0 00	0 00
Indirect Costs	0 00	0 00	0 00	0 00	0 00
Other Transfers In	0 00	0 00	0 00	0 00	0 00
Payments to Escrow Agent	0 00	0 00	0 00	0 00	0 00
Miscellaneous Other Financing Sources	0 00	0 00	0 00	0 00	0 00
Indirect Costs Transfers Out	0 00	0 00	4 176 09	500 00	0 00
Other Transfers Out	0 00	0 00	0 00	0 00	0 00
Payment to Refunded Bond Escrow Agent	0 00	0 00	0 00	0 00	0 00 <b>∞</b> √
Payment to Qualified Zone Academy Debt Escrow Agent	0 00	0 00	0 00	0 00	o oo 🛱
Miscellaneous Other Financing Uses	0 00	0 00	0 00	0 00	0 00
Total Other Financing Sources(Uses)	0 00	0 00	-4 176 09	500 00	0 00
Net Change in Fund Balances	0 00	0 00	25 998 15	22 295 81	0 00
Fund Balances / Retained Earnings					
July 1 2013	0 00	0 00	0 00	0 00	0 00
Prior period adjustments	0 00	0 00	0 00	0 00	0 00
July 1 2013 as restated	0 00	0 00	0 00	0 00	0 00
Increase(Decrease) in reserve for inventory	0 00	0 00	0 00	0 00	0 00
June 30 2014	0 00	0 00	<b>25 9</b> 98 15	-22 295 81	0 00
1					

Combining Budget Report Special Revenue Fund Type For the year ending June 30, 2014

Original X Date

X Date Approved

06/27/2013

Amended

__ Date Approved

	2812 21ST CENTURY GRANT	2820 UNEMPLOYMENT COMP.	2830-FORESTRY ESCROW	2840 16TH SECTION INTEREST	2902 K 3 UNIVERSAL SCREENERS
Revenues					<u>-2 ;p-1-1-1-1</u>
Local Sources	0 00	0 00	0 00	0 00	0 00
Intermediate Sources	0 00	0 00	0 00	0 00	0 00
State Sources	0 00	0 00	0 00	0 00	0 00
Federal Sources	2 946 00	0 00	0 00	1 500 00	0 00
Sixteenth Section Sources	0 00	0 00	0 00	7 194 00	0 00
Total Revenues	2 946 00	0 00	0 00	8 694 00	0 00
Expenditures					
Instruction	2 229 00	0 00	0 00	0 0 <b>0</b>	0 00
Support Services	717 00	0 00	0 00	0 <b>00</b>	0 00
Noninstructional Services	0 00	0 00	0 00	0 00	0 00
Sixteenth Section	0 00	0 00	3 215 00	0 00	0 00
Facilities Acquisition and Construction	0 00	0 00	0 00	0 00	000 0
Debt Service	0 00	0 00	0 00	0 00	0 00 00
Principal	0.00	0 00	0 00	0 00	0 00
Interest	0 00	0 00	0 00	0 00	0 00
Other	0 00	0 00	0 00	0 00	0 00
Total Expenditures	2 946 00	0 00	3 215 00	0 00	0 00
Excess(Deficiency) of Revenues Over Expenditures	0 00	0 00	3 215 0 <b>0</b>	8 694 00	0 00

Original

X Date App

06/27/2013

Combining Budget Report Special Revenue Fund Type For the year ending June 30, 2014

Date Approved Amended

Other Financing Sources(Uses)	2812 21ST CENTURY GRANT	2820 UNEMPLOYMENT COMP	2830 FORESTRY ESCROW	2840 16TH SECTION INTEREST	2902 K 3 UNIVERSAL SCREENERS	
Proceeds of General Obligation Bonds	0 00	0 00	0 00	0 00	0 00	
Proceeds of Refunding Bonds	0 00	0 00	0 00	0 00	0 00	
Proceeds of Loan(s)	0 00	0 00	0 00	0 00	0 00	
Inception of Capital Lease(s)	0 00	0 00	0 00	0 00	0 00	
Insurance Loss Recoveries	0 00	0 00	0 00	0 00	0 00	
Sale of Transportation Equipment	0 00	0 00	0 00	0 00	0 00	
Sale of Other Property	0 00	0 00	0 00	0 00	0 00	
Indirect Costs	0 00	0 00	0 00	0 00	0 00	
Other Transfers In	0 00	0 00	0 00	0 00	0 00	
Payments to Escrow Agent	0 00	0 00	0 00	0 00	0 00	
Miscellaneous Other Financing Sources	<b>0 0</b> 0	0 00	0 00	0 00	0 00	
Indirect Costs Transfers Out	0 00	0 00	0 00	0 00	0 00	$\supset$
Other Transfers Out	0 00	0 00	0 00	1 500 00	0 00	
Payment to Refunded Bond Escrow Agent	0 00	0 00	0 00	0 00	0 00	က
Payment to Qualified Zone Academy Debt Escrow Agent	0 00	0 00	0 00	0 00	0 00	
Miscellaneous Other Financing Uses	0 00	0 00	0 00	0 00	<b>0 0</b> 0	
Total Other Financing Sources(Uses)	0 00	0 00	0 00	1 500 00	0 00	
Net Change in Fund Balances	0 00	0 00	3 215 00	7 194 00	0 00	
Fund Balances / Retained Earnings						
July 1 2013	0 00	0 00	0 00	0 00	0 00	
Prior period adjustments	0 00	0 00	0 00	0 00	0 00	
July 1 2013 as restated	0 00	0 00	0 00	0 00	0 00	
Increase(Decrease) in reserve for inventory	0 00	0 00	0 00	0 00	0 00	
June 30 2014	0 00	0 00	3 215 00	7 194 00	0 00	

# CLAY COUNTY SCHOOL DISTRICT Combining Budget Report Special Revenue Fund Type For the year ending June 30, 2014 Combining Totals Revenues Local Sources Original X Date Approved 06/27/2013 Date Approved District Amended Date Approved Date Approved

CLAY COUNTY SCHOOL DISTRICT		Original	Х	Date App	06/27/2013	
Combining Budget Report Special Revenue Fund Type For the year ending June 30 2014		Amended		_ Date Approved		<del></del>
Other Financing Sources(Uses)	<u>Combinina Totals</u>					
Proceeds of General Obligation Bonds	0 00					
Proceeds of Refunding Bonds	0 00					
Proceeds of Loan(s)	0 00					
Inception of Capital Lease(s)	0 00					
Insurance Loss Recoveries	0 00					
Sale of Transportation Equipment	0 00					
Sale of Other Property	0 00					
Indirect Costs	0 00					C1
Other Transfers In	35 000 00					6
Payments to Escrow Agent	0 00					က
Miscellaneous Other Financing Sources	0 00					
Indirect Costs Transfers Out	12 526 09					
Other Transfers Out	16 512 <b>0</b> 0					
Payment to Refunded Bond Escrow Agent	0 00					
Payment to Qualified Zone Academy Debt Escrow Agent	0 00					
Miscellaneous Other Financing Uses	0 00					
Total Other Financing Sources(Uses)	5 959 91					
Net Change in Fund Balances	27 496 68					
Fund Balances / Retained Earnings						
July 1 2013	0 00					
Prior period adjustments	2 500 00					
July 1 2013 as restated	2 500 00					
Increase(Decrease) in reserve for inventory	0 00					
June 30 2014	-24 996 68					

Combining Budget Report Capital Project Fund Type For the year ending June 30, 2014

X Date Approved Original

06/27/2013

Amended

___ Date Approved

	3021 BLDG, PROJECTS (LOCAL FUNDS)	Combining Totals
Revenues		
Local Sources	0 00	0 0 <b>0</b>
Intermediate Sources	0 00	0 <b>00</b>
State Sources	0 00	0 00
Federal Sources	0 00	0 00
Sixteenth Section Sources	0 00	0 00
Total Revenues	0 00	0 00
Expenditures		
Instruction	0 00	0 00
Support Services	0 00	0 00
Noninstructional Services	0 00	0 00
Sixteenth Section	0 00	0 00
Facilities Acquisition and Construction	0 00	0 00
Debt Service	0 00	0 00
Principa)	0 00	0 00
Interest	0 00	0 00
Other	0 00	0 00
Total Expenditures	0 00	0 00
Excess(Deficiency) of Revenues Over Expenditures	0 00	0 00

Combining Budget Report Capital Project Fund Type For the year ending June 30 2014		Onginal Amended	<u>x</u>	_ Date App _ Date Approved	06/27/2013	
Other Financing Sources(Uses)	3021 BLDG PROJECTS (LOCAL FUNDS)	Combin	ng Totals			
Proceeds of General Obligation Bonds	0 00		0 00			
Proceeds of Refunding Bonds	0 00		0 00			
Proceeds of Loan(s)	0 00		0 00			
Inception of Capital Lease(s)	0 00		0 00			
Insurance Loss Recoveries	0 00		0 00			
Sale of Transportation Equipment	0 00		0 00			
Sale of Other Property	0 00		0 00			
Indirect Costs	0 00		0 00			
Other Transfers In	0 00		0 00			
Payments to Escrow Agent	0 00		0 00			
Miscellaneous Other Financing Sources	0 00		0 00			94
Indirect Costs Transfers Out	0 00		0 00			33
Other Transfers Out	0 00		0 00			Cij
Payment to Refunded Bond Escrow Agent	0 00		0 00			
Payment to Qualified Zone Academy Debt Escrow Agent	0 00		0 00			
Miscellaneous Other Financing Uses	0 00		0.00			
Total Other Financing Sources(Uses)	0 00		0 00			
Net Change in Fund Balances	0 00		0 00			
Fund Balances / Retained Earnings						
July 1 2013	0 00		0 00			
Prior period adjustments	0 00		0 00			
July 1 2013 as restated	0 00		0 00			
Increase(Decrease) in reserve for inventory	0 00		0 00			

0 00

0 00

CLAY COUNTY SCHOOL DISTRICT

June 30 2014

CLAY COUNTY SCHOOL DISTRICT	Original	X
	Originar	

riginal X Date Approved 06/27/2013

	4901 DEBT RETIREMENT FUND	Combining Totals
Revenues		
Local Sources	0 00	0 00
Intermediate Sources	0 00	0 00
State Sources	0 00	0 00
Federal Sources	0 00	0 <b>00</b>
Sixteenth Section Sources	0 00	0 00
Total Revenues	0 00	0 00
Expenditures		
Instruction	0 00	0 00
Support Services	0 00	0 00
Noninstructional Services	0 00	0 00
Sixteenth Section	0 00	0 00
Facilities Acquisition and Construction	0 00	0 00
Debt Service	0 00	0 00
Principal	0 00	0 00
Interest	0 00	0 00
Other	0 00	0 00
Total Expenditures	0 00	0 00
Excess(Deficiency) of Revenues Over Expenditures	0 00	0 00

CLAY COUNTY SCHOOL DISTRICT		Original 3	C Date Apr	06/27/2013	
Combining Budget Report Debt Service Fund Typ For the year ending June 30, 2014	oe .	Amended	Date Approved		<b>-</b> -
Other Financing Sources(Uses)	4901-DEBT RETIREMENT FUND	Combining Tota	E		
Proceeds of General Obligation Bonds	0 00	0.0	)		
Proceeds of Refunding Bonds	0 00	0.0	)		
Proceeds of Loan(s)	0 00	0.0	)		
Inception of Capital Lease(s)	0 00	0 0	)		
Insurance Loss Recoveries	0 00	0.0	)		
Sale of Transportation Equipment	0 00	0.0	)		
Sale of Other Property	0 00	0.0	)		
Indirect Costs	0 00	0 0	)		
Other Transfers In	0 00	0.0	)		
Payments to Escrow Agent	0 00	0.0	)		
Miscellaneous Other Financing Sources	0 00	0.0	)		
Indirect Costs Transfers Out	0 00	0.0	)		396 8
Other Transfers Out	0 00	0 0	)		ကို
Payment to Refunded Bond Escrow Agent	0 00	0.0	)		***
Payment to Qualified Zone Academy Debt Escrow Agent	0 00	0.0	)		<del>-Pu-</del>
Miscellaneous Other Financing Uses	0 00	0 0	)		
Total Other Financing Sources(Uses)	0 00	0.0	)		
Net Change in Fund Balances	0 00	0 0	)		
Fund Balances / Retained Earnings					
July 1 2013	0 00	0.0			
Prior period adjustments	0 00	0.0	)		

0 00

0 00

0.00

0 00

0 00

0 00

July 1 2013 as restated

June 30 2014

Increase(Decrease) in reserve for inventory

CLAY COUNTY SCHOOL DISTRIC
----------------------------

Combining Budget Report Enterprise Fund Type For the year ending June 30, 2014

	Combining Totals	 	 
Revenues			
Local Sources	0 00		
Intermediate Sources	0 00		
State Sources	0 00		
Federal Sources	0 00		
Sixteenth Section Sources	0 00		
Total Revenues	0 00		
Expenditures			
Instruction	0 00		
Support Services	0 00		
Noninstructional Services	0 00		
Sixteenth Section	0 00		
Facilities Acquisition and Construction	0 00		<u></u>
Debt Service	0 00		39
Principal	0 00		
Interest	0 00		
Other	0 00		
Total Expenditures	0 00		
Excess(Deficiency) of Revenues Over Expenditures	0 00		

Combining Budget Report Enterprise Fund Type or the year ending June 30 2014		Original 2	C Date App	06/27/2013	<b>-</b> -
Other Financing Sources(Uses)	Combining Totals				1.0
Proceeds of General Obligation Bonds	0 00				
Proceeds of Refunding Bonds	0 00				
Proceeds of Loan(s)	0 00				
Inception of Capital Lease(s)	0 00				
Insurance Loss Recoveries	0 00				
Sale of Transportation Equipment	0 00				
Sale of Other Property	0 00				
Indirect Costs	0 00				
Other Transfers In	0 00				
Payments to Escrow Agent	0 00				
Miscellaneous Other Financing Sources	0 00				
Indirect Costs Transfers Out	0 00				
Other Transfers Out	0 00				$\infty$
Payment to Refunded Bond Escrow Agent	0 00				39
Payment to Qualified Zone Academy Debt Escrow Agent	0 00				ניז
Miscellaneous Other Financing Uses	0 00				
Total Other Financing Sources(Uses)	0 00				
Net Change in Fund Balances	0 00				
Fund Balances / Retained Earnings					
July 1 2013	0 00				

0 00

0 00

0 00

0 00

July 1 2013

June 30 2014

Prior period adjustments

July 1 2013 as restated

Increase(Decrease) in reserve for inventory

Combining Budget Report Internal Service Fund Type For the year ending June 30, 2014

Original X Date Approved 06/27/2013

Amended ____ Date Approved _____

	<u>Combinina Totala</u>
Revenues	
Local Sources	0 00
Intermediate Sources	0 00
State Sources	0 00
Federal Sources	0 00
Sixteenth Section Sources	0 00
Total Revenues	0 00
Expenditures	
Instruction	0 00
Support Services	0 00
Noninstructional Services	0 00
Sixteenth Section	0 00
Facilities Acquisition and Construction	0 00
Debt Service	0 00
Principal	0 00
Interest	0 00
Other	0 00
Total Expenditures	0 00
Excess(Deficiency) of Revenues Over Expenditures	0 00

CLAY COUNTY SCHOOL DISTRICT Original X Date App 06/27/2013 Combining Budget Report Internal Service Fund Type Amended Date Approved For the year ending June 30, 2014 Other Financing Sources(Uses) Combining Totals Proceeds of General Obligation Bonds 0 00 Proceeds of Refunding Bonds 0 00 Proceeds of Loan(s) 0 00 Inception of Capital Lease(s) 0 00 Insurance Loss Recoveries 0 00 Sale of Transportation Equipment 0 00 Sale of Other Property 0 00 Indirect Costs 0 00 Other Transfers In 0 00 Payments to Escrow Agent 0.00 Miscellaneous Other Financing Sources 0.00 Indirect Costs Transfers Out 0 00 Other Transfers Out 0 00 Payment to Refunded Bond Escrow Agent 0 00 Payment to Qualified Zone Academy Debt Escrow Agent 0.00 Miscellaneous Other Financing Uses 0 00 Total Other Financing Sources(Uses) 0 00

0 00

0 00

0.00

0.00

0.00

0 00

**Net Change in Fund Balances** 

Fund Balances / Retained Earnings

increase(Decrease) in reserve for Inventory

Prior period adjustments

July 1 2013 as restated

July 1 2013

June 30 2014

Combining Budget Report Permanent Fund Type For the year ending June 30 2014

Original X Date Approved 06/27/2013

Amended ____ Date Approved ____

	7211 SIXTEENTH SECTION PRINCIPAL FD	Combining Totals
Revenues	<u> - MAGILAT FÖ</u>	
Local Sources	0 00	0.00
Intermediate Sources	0 00	0 00
State Sources	0 00	0 00
Federal Sources	0 00	0 00
Sixteenth Section Sources	150 00	150 00
Total Revenues	150 <b>00</b>	150 00
Expenditures		
Instruction	0 00	0 00
Support Services	0 00	0 00
Noninstructional Services	0 00	0 00
Sixteenth Section	0 00	0 00
Facilities Acquisition and Construction	0 00	0 00
Debt Service	0 00	0 00
Principal	0 00	0 00
Interest	0 00	0 00
Other	0 00	0 00
Total Expenditures	0 00	0 00
Excess(Deficiency) of Revenues Over Expenditures	150 00	150 00

Original

X Date App

06/27/2013

Combining Budget Report Permanent Fund Type
For the year ending June 30 2014

Amended

_ Date Approved

Other Financing Sources(Uses)	7211 SIXTEENTH SECTION PRINCIPAL FD	Combining Totals	
Proceeds of General Obligation Bonds	0 00	0 00	
Proceeds of Refunding Bonds	0 00	0 00	
Proceeds of Loan(s)	0 00	0 00	
Inception of Capital Lease(s)	0 00	0 00	
Insurance Loss Recoveries	0 00	0 00	
Sale of Transportation Equipment	0 00	0 00	
Sale of Other Property	0 00	0 00	
Indirect Costs	0 00	0 00	
Other Transfers In	0 00	0 00	
Payments to Escrow Agent	0 00	0 00	
Miscellaneous Other Financing Sources	0 00	0 00	
Indirect Costs Transfers Out	0 00	0 00	ζ,
Other Transfers Out	150 00	150 00	<b>4</b> 03
Payment to Refunded Bond Escrow Agent	0 00	0 00	₹7
Payment to Qualified Zone Academy Debt Escrow Agent	0 00	0 00	
Miscellaneous Other Financing Uses	0 00	0 00	
Total Other Financing Sources(Uses)	150 00	150 00	
Net Change in Fund Balances	0 00	0 00	
Fund Balances / Retained Earnings			
July 1 2013	0 00	0 00	
Prior period adjustments	0 00	0 00	
July 1 2013 as restated	0 00	0 00	
Increase(Decrease) in reserve for inventory	0 00	0 00	
June 30 2014	0 00	0 00	

Combining Budget Report Fiduciary Fund Type For the year ending June 30, 2014

 Original
 X
 Date Approved
 06/27/2013

 Amended
 ________
 Date Approved
 _________

	7310 PAYROLL CLEARING	7500-ACCOUNTS PAYABLE CLEARING FUND	Combining Totals	
Revenues		-		
Local Sources	0 00	0 00	0 00	
Intermediate Sources	0 00	0 00	0 00	
State Sources	0 00	0 00	0 00	
Federal Sources	0 00	0 00	0 00	
Sixteenth Section Sources	0 00	0 00	0 00	
Total Revenues	0 00	0 00	0 00	
Expenditures				
Instruction	0 00	0 00	0 00	
Support Services	0 00	0 00	0 00	
Noninstructional Services	0 00	0 00	0 00	
Sixteenth Section	0 00	0 00	0 00	
Facilities Acquisition and Construction	0 00	0 00	0 00	03
Debt Service	0 00	0 <b>00</b>	0 00	<b>*</b>
Principal	0 00	0 00	0 00	
Interest	0 00	0 00	0 00	•
Other	0 00	0 00	0 00	
Total Expenditures	0 00	0 00	0 00	
Excess(Deficiency) of Revenues Over Expenditures	0 00	0 00	0 00	

Combining Budget Report Fiduciary Fund Type

or the year ending June 30 2014

Original X Date Appi 06/27/2013

Amended _____ Date Approved _____

Other Financing Sources(Uses)	7310 PAYROLL CLEARING	7500 ACCOUNTS PAYABLE CLEARING FUND	Combining Totals	
Proceeds of General Obligation Bonds	0 00	0 00	0 00	
Proceeds of Refunding Bonds	0 00	0 00	0 00	
Proceeds of Loan(s)	0 00	0 00	0 00	
Inception of Capital Lease(s)	0 00	0 00	0 00	
Insurance Loss Recoveries	0 00	0 00	0 00	
Sale of Transportation Equipment	0 00	0 00	<b>0 0</b> 0	
Sale of Other Property	0 00	0 00	0 00	
Indirect Costs	0 00	0 00	0 00	
Other Transfers In	0 00	0 00	0 00	₩
Payments to Escrow Agent	0 00	0 00	0 00	
Miscellaneous Other Financing Sources	0 00	0 00	0 00	4
Indirect Costs Transfers Out	0 00	0 00	0 00	
Other Transfers Out	0 00	0 00	0 00	
Payment to Refunded Bond Escrow Agent	0 00	0 00	0 00	
Payment to Qualified Zone Academy Debt Escrow Agent	0 00	0 00	0 00	
Miscellaneous Other Financing Uses	0 00	0 00	0 00	
Total Other Financing Sources(Uses)	0 00	0 00	0 00	
Net Change in Fund Balances	0 00	0 00	0 00	
Fund Balances / Retained Earnings				
July 1 2013	0 00	0 00	0 00	
Prior period adjustments	0 00	0 00	0 00	
July 1 2013 as restated	0 00	0 00	0 00	
Increase(Decrease) in reserve for inventory	0 00	0 00	0 00	
June 30 2014	0 00	0 00	0 00	
4				

For the year ending June 30, 2014

Original X Date Approved 06/27/2013 Amended _____ Date Approved

The above Original Combining Budget Report has been approved by the school board as noted in our board minutes dated 6/27/20/3

**Board President** 

(signature)

(printed name)

Date

(signature)

6/27/13

**Board Secretary** 

(printed name)

Combined Budget For the year ending June 30 2014

Original	<u>X</u>	Date Approved	06/27/2013
Amended		Date Approved	

		Governmental Fund Types			Proprietary Fund Types			
	General	Special Revenue	Capital Projects	Debt Service	Permanent Trust	Enterprise	Internal Service	Total
levenues								
Local Sources	\$811 529 00	\$13 700 00	<b>\$0</b> 00	\$0 00	\$0.00	\$0.00	\$0.00	\$825 229 00
Intermediate Sources	\$0 00	\$0.00	<b>\$0</b> 00	\$0.00	\$0.00	\$0.00	\$0 00	\$0.00
State Sources	<b>\$</b> 975 1 <b>2</b> 8 03	\$18 779 00	\$0 00	\$0.00	\$0 00	\$0 00	\$0.00	\$993 907 03
Federal Sources	\$23 000 00	\$557 555 50	\$0.00	<b>\$0 0</b> 0	\$0 00	\$0.00	\$0.00	\$580 555 50
Sixteenth Section Sources	\$0 <b>0</b> 0	\$7 194 00	\$0 00	\$0.00	\$150 00	<b>\$0 0</b> 0	\$0.00	\$7 344 00
Total Revenues	\$1 809 657 03	\$597 228 50	\$0.00	\$0 00	\$150 00	\$0.00	\$0.00	\$2 407 035 53
Expenditures Instruction	\$770 564 <b>3</b> 8	\$241 <b>8</b> 68 98	\$0 <b>0</b> 0	\$0 00	\$0 00	\$0 00	\$0 00	<b>\$</b> 1 012 433 36
Support Services	#4 BEO 000 07	\$217 443 50	\$0.00					·
Noninstructional Services	\$1 859 629 87 \$0 00	\$168 157 61	\$0.00	\$0 00 <b>\$0</b> 00	\$0 00 <b>\$0</b> 00	\$0 00 <b>\$0 0</b> 0	\$0 00 \$0 00	\$2 077 073 37 \$168 157 61
Sixteenth Section	\$0 00	\$3 215 00	\$0 00	\$0.00	\$0.00	\$0 00	\$0.00	\$3 215 00
Facilities Acquisition and Construction	\$0 00	<b>\$0</b> 00	\$0 00	\$0 00	\$0 00	\$0.00	\$0 00	\$0 00
Debt Service	\$0 00	\$0 00	\$0.00	\$0 00	\$0 00	\$0.00	\$0 00	\$0 00
Principal	<b>\$0 0</b> 0	\$0 00	<b>\$0 0</b> 0	\$0 00	\$0.00	\$0.00	\$0 00	\$0 00
Interest	\$0 00	\$0.00	\$0.00	\$0.00	\$0.00	\$0.00	\$0.00	\$0.00
Other	\$0.00	\$0.00	\$0.00	\$0.00	\$0 00	\$0.00	\$0 00	\$0.00
Total Expenditures	\$2 630 194 25	\$630 685 09	\$0.00	\$0 00	\$0.00	\$0.00	\$0.00	\$3 260 879 34
Excess(Deficiency) of Revenues Over Expenditures	\$(820 537 22)	\$(33 456 59)	<b>\$0 0</b> 0	\$0.00	\$150 00	\$0 00	\$0 00	\$(853 843 81)

Combined Budget For the year ending June 30, 2014

Original	<u>X</u>	Date Approved	06/27/2013
Amended		Date Approved	

#### **Governmental Fund Types**

#### **Proprietary Fund Types**

	General	Special Revenue	Capital Projects	Debt Service	Permanent Trust	Enterprise	Internal Service	Total
Other Emerging Sources (Heas)				·				
Other Financing Sources (Uses)								
Proceeds of General Obligation Bonds	\$0 00	\$0 00	<b>\$0 00</b>	\$0 00	\$0 00	\$0 00	\$0 00	\$0 00
Proceeds of Refunding Bonds	\$0.00	\$0 00	\$0 00	\$0.00	\$0.00	\$0 00	\$0.00	\$0.00
Proceeds of Loan(s)	\$0 00	\$0 00	\$0 00	\$0 00	\$0 00	\$0.00	\$0.00	\$0.00
Inception of Capital Lease(s)	\$0 00	\$0 00	\$0 00	\$0 00	\$0 00	\$0 <b>00</b>	<b>\$0</b> 00	\$0.00
Insurance Loss Recoveries	\$0 00	\$0 00	\$0 00	\$0 00	\$0 00	\$0 00	\$0 00	\$0 00
Sale of Transportation Equipment	\$0.00	\$0.00	\$0.00	\$0 00	\$0 00	\$0 00	\$0.00	\$0 00
Sale of Other Property	\$200 00	\$0.00	\$0 00	\$0 00	\$0 00	\$0 00	\$0.00	\$200 00
Indirect Costs	\$7 000 00	\$0.00	\$0 00	\$0.00	\$0.00	<b>\$</b> 0 <b>00</b>	\$0.00	\$7 000 00
Other Transfers In	\$177 361 00	\$35 000 00	\$0.00	\$0.00	\$0 00	\$0 00	\$0.00	\$212 361 00
Payments to Escrow Agent	\$0.00	\$0 00	\$0.00	\$0 00	<b>` \$0</b> 00	\$0 00	\$0.00	\$0 00
Miscellaneous Other Financing Sources	\$0 00	\$0 00	\$0 00	\$0 00	\$0.00	\$0.00	\$0.00	\$0 00
Indirect Costs Transfers Out	\$0 00	\$12 528 09	\$0.00	\$0.00	\$0 00	\$0.00	\$0.00	\$12 528 09
Other Transfers Out	\$195 699 29	\$16 512 00	\$0 00	\$0 00	\$150 00	\$0 00	\$0.00	\$212 361 29
Payment to Refunded Bond Escrow Agent	\$0 00	\$0 00	\$0 00	\$0.00	\$0 00	\$0.00	\$0.00	\$0 00
Payment to Qualified Zone Academy Debt Escrow Agent	<b>\$0</b> 00	\$0 00	\$0 00	\$0 00	\$0 00	\$0.00	\$0 00	\$0 00
Miscellaneous Other Financing Uses	\$0 00	\$0 00	\$0 00	\$0 00	\$0.00	\$0.00	\$0 00	\$0 00
Total Other Financing Sources (Uses)	\$(11 138 29)	\$5 959 91	\$0 00	\$0.00	\$(150 00)	\$0 00	\$0 00	\$(5 328 38)
Net Change in Fund Balances	\$(831 675 51)	\$(27 496 68)	\$0 <b>00</b>	\$0.00	\$0 O <b>O</b>	\$0 00	\$0.00	\$(859 172 19)
i i								

Combined Budget For the year ending June 30 2014 Original Χ 06/27/2013 Date Approved Amended Date Approved

**Governmental Fund Types** 

**Proprietary Fund Types** 

	General	Special Revenue	Capital Projects	Debt Service	Permanent Trust	Enterprise	Internal Service	Total	
Fund Balances / Retained Earnings									
July 1 2013	\$0 00	\$0 00	<b>\$0 0</b> 0	\$0.00	\$0.00	\$0 00	\$0 00	\$0 00	
Prior Period Adjustments	\$0 00	\$2 500 00	\$0.00	\$0 00	\$0 00	\$0.00	\$0 00	\$2 500 00	
July 1 2013 as restated	\$0.00	\$2 500 00	\$0.00	\$0 00	\$D <b>00</b>	\$0 00	\$0.00	\$2 500 00	ထ
Increase(Decrease) in Reserve for Inventory	\$0 00	\$0 00	\$0 00	\$0.00	\$0.00	\$0 00	\$0.00	\$0 00	40
Residual equity transfer In(Out)	\$0 00	<b>\$0 0</b> 0	\$0 00	<b>\$0</b> 00	\$0 00	\$0 00	\$0 00	\$0.00	
June 30 2014	\$(831 675 51)	\$(24 996 68)	\$0 00	\$0 00	\$0.00	\$0 00	\$0.00	\$(856 672 19)	

The above Original Combined Budget Report has been approved by the school board as noted in our board minutes dated  $\frac{6/27/2013}{}$ 

Board President

(signature)

Board Secretary

(signature)

(printed name)

(printed name)

Date  $\frac{6/27/20/3}{20/3}$ 

united 06/18/2013 10/34/07AM

Combined Budget	
For the year ending June 30	2014

Governmental Fund Types

Proprietary Fund Types

	General	Special Revenue	Capital Projects	Debt Service	Permanent Trust	Enterprise	Internal Service	Total
Revenues								
Local Sources	\$811 529 00	\$13 700 0 <b>0</b>	\$0.00	\$0.00	<b>\$0</b> 0 <b>0</b>	\$0.00	\$0.00	\$825 229 00
Intermediate Sources	<b>\$0</b> 00	\$0.00	\$0.00	\$0 00	\$0.00	\$0.00	\$0.00	\$0.00
State Sources	\$975 128 03	\$18 779 00	\$0.00	\$0.00	\$0 00	\$0.00	\$0.00	\$993 907 03
Federal Sources	\$23 000 00	\$557 555 50	\$0.00	\$0 00	\$0 <b>00</b>	\$0.00	\$0.00	\$580 555 50
Sixteenth Section Sources	\$0.00	\$7 194 00	\$0 0 <b>0</b>	\$0 00	\$150 00	\$0 0 <b>0</b>	\$0.00	\$7 344 00
Total Revenues	\$1 809 657 03	\$597 228 50	\$0.00	\$0 00	\$150.00	\$0.00	\$0.00	\$2 407 035 53
Expenditures								
Instruction	\$770 564 38	\$241 868 98	\$0.00	\$0 00	\$0 00	\$0 00	\$0 00	\$1 012 433 36
Support Services	\$1 859 629 87	\$217 443 50	\$0 0 <b>0</b>	\$0 00	\$0.00	\$0 00	\$0.00	\$2 077 073 37
Noninstructional Services	\$0 00	\$168 157 61	\$0 00	\$0 00	\$0 00	\$0.00	\$0.00	\$168 157 61
Sixteenth Section	\$0 00	\$3 215 00	\$0 00	\$0 00	\$0 00	\$0.00	\$0 00	\$3 215 00
Facilities Acquisition and Construction	\$0 00	<b>\$0 00</b>	\$0 00	\$0 00	\$0.00	\$0 00	\$0.00	\$0.00
Debt Service	<b>\$0</b> 00	\$0.00	\$0.00	\$0.00	\$0.00	\$0 Q <b>0</b>	\$0.00	\$0.00
Principal	\$0 00	\$0 00	\$0.00	\$0 00	\$0.00	\$0.00	\$0 00	\$0.00
Interest	\$0.00	\$0.00	\$0 00	\$0 00	\$0 00	\$0.00	\$0.00	<b>\$0</b> 00
Other	\$0 00	\$0 00	\$0.00	\$0 00	\$0 00	\$0.00	\$0 00	\$0.00
Total Expenditures	\$2 630 194 25	\$630 685 09	\$0 00	\$0.00	\$0 00	\$0 00	\$0 00	\$3 260 879 34
Excess(Deficiency) of Revenues Over Expenditures	\$(820 537 22)	\$(33 456 59)	\$0.00	\$a oo	\$150 0 <b>0</b>	\$0 00	\$0 00	\$(853 843 81)

409

-

Printed 06/18/2013 10 34 07AM

THE PERSON NAMED IN

- 149

Page 1 of 3

Combined Budget
For the year ending June 30 2014

Original	X	Date Approved	06/27/2013
Amended		Date Approved	

**Governmental Fund Types** 

Proprietary Fund Types

-	General	Special Revenue	Capital Projects	Debt Service	Permanent Trust	Enterprise	Internal Service	Total
ther Financing Sources (Uses)								
Proceeds of General Obligation Bonds	\$0 00	\$0 00	\$0.00	\$0 00	\$0 00	\$0 00	\$0.00	\$0 00
Proceeds of Refunding Bonds	\$0 00	\$0.00	\$0.00	\$0.00	\$0.00	\$0.00	\$0.00	\$0.00
Proceeds of Loan(s)	\$0.00	\$0.00	\$0.00	<b>\$0</b> 00	\$0 00	\$0.00	\$0.00	\$0.00
Inception of Capital Lease(s)	\$0 00	\$0.00	<b>\$0</b> 00	<b>\$0</b> 00	\$0 00	\$0.00	\$0.00	\$0.00
Insurance Loss Recovenes	\$0 00	\$0 00	\$0 00	\$0.00	\$0.00	\$0.00	\$0.00	\$0.00
Sale of Transportation Equipment	<b>\$0 0</b> 0	\$0 00	\$0 00	\$0 00	\$0 00	\$0.00	\$0 00	\$0 00
Sale of Other Property	\$200 00	\$0 00	\$0 00	\$0 00	\$0 00	\$0.00	\$0 <b>0</b> 0	\$200 00
Indirect Costs	\$7 000 00	\$0.00	\$0.00	\$0 00	\$0 00	\$0.00	\$0 00	\$7 000 00
Other Transfers In	\$177 361 00	\$35 000 00	\$0 00	\$0 00	\$0.00	\$0.00	\$0.00	\$212 361 00
Payments to Escrow Agent	\$0 00	\$0.00	\$0.00	\$0.00	<b>\$0</b> 00	\$0 00	\$0 00	<b>\$0</b> 00
Miscellaneous Other Financing Sources	\$0 00	\$0 00	\$0 00	\$0 00	\$0.00	\$0.00	\$0 00	<b>\$0</b> 00
Indirect Costs Transfers Out	<b>\$0 0</b> 0	\$12 528 09	\$0.00	\$0 00	\$0 00	\$0.00	\$0.00	\$12 528 09
Other Transfers Out	\$195 <b>699 29</b>	\$16 512 00	\$0 00	\$0.00	\$150 00	\$0.00	\$0.00	\$212 361 29
Payment to Refunded Bond Escrow Agent	\$0.00	\$0 00	\$0 00	\$0 00	\$0 00	\$0 00	\$0 00	\$0.00
Payment to Qualified Zone Academy Debt Escrow Agent	\$0 00	\$0.00	\$0 <b>00</b>	\$0 00	\$0.00	<b>\$0 0</b> 0	\$0.00	\$0 00
Miscellaneous Other Financing Uses	\$0 00	\$0.00	\$0 00	\$0.00	\$0.00	<b>\$0</b> 00	\$0.00	\$0 00
Total Other Financing Sources (Uses)	\$(11 138 29)	\$5 959 91	\$0 <b>00</b>	\$0 00	\$(150 00)	\$0.00	\$0 00	\$(5 328 38)
Net Change in Fund Balances	\$(831 675 51)	\$(27 496 68)	\$0.00	\$0.00	\$0 00	\$0.00	\$0 00	\$(859 172 19)

- Carlotte

Combined Budget	
For the year ending June 30	2014

**Governmental Fund Types** 

Proprietary Fund Types

	General	Special Revenue	Capital Projects	Debt Service	Permanent Trust	Enterprise	Internal Service	Total
Fund Balances / Retained Earnings								
July 1 2013	\$0 00	\$0.00	\$0 00	\$0 00	\$0 00	\$0 00	\$0 00	\$0 00
Prior Period Adjustments	<b>\$0</b> 00	\$2 500 0 <b>0</b>	\$0.00	\$0 00	<b>\$0</b> 00	\$0 00	\$0 00	\$2 500 00
July 1 2013 as restated	\$0 00	\$2 500 00	\$0 00	\$0 00	<b>\$0</b> 00	\$0.00	\$0 00	\$2 500 00
Increase(Decrease) in Reserve for Inventory	\$0 00	\$0 00	\$0 00	\$0 00	\$0 00	\$0 00	\$0 00	\$0 00
Residual equity transfer In(Out)	\$0 00	\$0 00	\$0 00	\$0 00	\$0 00	\$0 00	\$0 00	\$0.00
June 30 2014	\$(831 675 51)	\$(24 996 68)	\$0 00	\$0.00	\$0 00	\$0 00	\$0 00	\$(856 672 19)

The above Original Combined Budget Report has been approved by the school board as noted in our board minutes dated  $\frac{6/27/2013}{}$ 

Board President

Mile Johnson

(signature)

Date

6/27/2013

Board Secretary

who Harpole

(signature)

(printed name)

(printed name)

Date

ate <u>6/27/2013</u>

411

3 C

## IN THE MATTER OF RECEIVING THE FINAL NOTICE FOR HOMESTEAD CHARGEBACKS FOR YEAR 2012 FROM THE MS DEPARTMENT OF REVENUE

There came on this day for consideration the matter of receiving the final notice for Homestead Chargebacks for year 2012 from the MS Department of Revenue

After motion by Luke Lummus and second by Lynn Horton this Board doth vote unanimously to authorize to spread on the minutes the final notice for the Homestead Chargeback for year 2012 as received from the MS Department of Revenue

SO ORDERED this the 22nd day of August, 2013

President



- հղիուիրիոյլնիլիլիիկիկիկիկիկիրիկիրիոյիլիունիր

AMY GRAY BERRY CLAY CO BOARD OF SUPERVISORS PO BOX 815 WEST POINT MS 39773-0815 Date Letter ID August 07 2013 L0898824704

SPARKS JEANNIE OBARR 17613 HAPPY HOLLOW RD WOODLAND MS 39776 Parcel Number 006050050000 Reimbursement Year 2012 School District Clay County

We received your request to adjust and allow the Homestead Exemption reimbursement for the applicant listed above

The disallowance cannot be reversed because of the following reason(s)

Prior to February 1 the applicant and/or the applicant's spouse had unpaid Income Tax for the tax year 94-96

If you should have any questions please contact us at the number below. Please have a copy of this letter with you when you call

Sincerely Tax Administrator

P O Box 1033 Jackson, MS 39215-1033 Phone (601) 923-7700 Fax (601) 923-7714

Visit www dor ms gov for tax information and online filing. If you call please have this letter with you

Form # mL0006 v 4



_ գրիլիիլիանչարվությունիր ուղել իրականական հայարականին

AMY GRAY BERRY CLAY CO BOARD OF SUPERVISORS PO BOX 815 WEST POINT MS 39773-0815 Date Letter ID August 07 2013

L1841199616

HARPER MARGARET K 323 L W HARPER RD WESTPOINT MS 39773

Parcel Number 079150030000 096210010000 Reimbursement Year 2012 School District Westpoint

We received your request to adjust and allow the Homestead Exemption reimbursement for the applicant listed above

Your request is approved. The charges against your reimbursement are reversed

Fund	Rate	Amount
County Funds	\$50 00	\$50 00
Westpoint School Funds	\$50 00	\$50 00
City of (Name) Funds	\$0 00	<u>\$0 00</u>
Total Credit Amount		\$100 00

If you should have any questions please contact us at the number below Please have a copy of this letter with you when you call

Sincerely


Tax Administrator

414

P O Box 1033 Jackson, MS 39215-1033 Phone (601) 923-7700 Fax (601) 923-7714

Form # mL0006 v 4





415

GGBD&#1 39773

### IN THE MATTER OF A PUBLIC HEARING TO HEAR THE OBJECTION TO THE LANDROLL FOR YEAR 2013 FILED BY WALMART CORPORATION

There came on this day for consideration the matter of a public hearing to hear the objection to the Land Roll for year 2013 filed by Wal-Mart Corporation

It appears to this Board the land rolls were timely filed by the Tax Assessor/Collector of Clay County by Monday, July 1, 2013 and the Board equalized and approved the said rolls and advertised to the public the Land Roll and Personal Property rolls were open for public inspection and if anyone objected to the said value of their property to file with the Clerk of the Board in writing the objection, and,

It appears on Friday, August 2, 2013, the Clerk received in writing an objection filed by Wal-Mart Corporation on parcel no 093 22A 0110000 and 093 22A 0111000, and,

It appears to this Board the said objection was turned over to the appraisers on August 5, 2013 to resolve the said issues and being that no agreement was able to be resolved, the Board tentatively set Thursday August 22, 2013 as the day to hold a hearing to determine the ment of the objection filed by Wal-Mart Corporation as attached hereto as Exhibit A, and,

It appears to this Board no Wal-Mart representative was present the hearing took place via a conference call from the Board room with Valerie Hilliard Property Tax Manager for Wal-Mart properties as the spokesperson of the organization, and,

It appears Mrs Valerie Hilliard was allowed a substantial amount of time to plead her case and make known to the Board the objection issue after which Mike Sanders of Sanders and Associates then was given substantial time to voice the reason for not honoring the objection

After motion by Luke Lummus and second by Floyd McKee this Board doth vote unanimously for the current assessed valuation to stand on the Wal-Mart Properties on the said parcels referenced to above

SO ORDERED this the  $22^{nd}$  day of August, 2013

416

President



WAL-MART STORES INC PROPERTY TAX DEPARTMENT P O Box 8050 Mail Stop 0555 BENTONVILLE AR 72716-0555 PHONE (479) 277-4055

VALERIE HILLIARD

PROPERTY TAX MANAGER

August 1 2013

Clay County Chancery Clerk 205 Court St West Point MS 39773

RE 2013 Value Appeal - Parcel # 093A-22A-0011000 093A-22A-0011100

Dear Chancery Clerk

As an authorized representative of Wal-Mart Stores Inc. I wish to appeal the 2013 property tax assessment for the above referenced parcels

The current assessed value exceeds market value. The subject properties have been listed for sale since 2010 Market participants show no interest in the aforementioned parcels. The parcels have been reduced from original listing price due to the following

- Market
- 2 Outlots are located in a 100 year floodplain
- 3 According to engineering the lots will require fill-in order to build on it
- Ingress and Egress concerns no access from highway only through adjoining parcel 4
- Outlots have been on the market for sale since 2010

**Opinion Value** 093A-22A-0011000

\$143 000

093A-22A-0011100

\$90 000

It is Wal-Mart's intent to resolve any value differences prior to a formal hearing. However, I would request at least two weeks advance notification prior to a formal hearing so travel arrangements can be secured

If there are any questions concerning this request please feel free to contact me

Sincerely


Valerie Hilliard

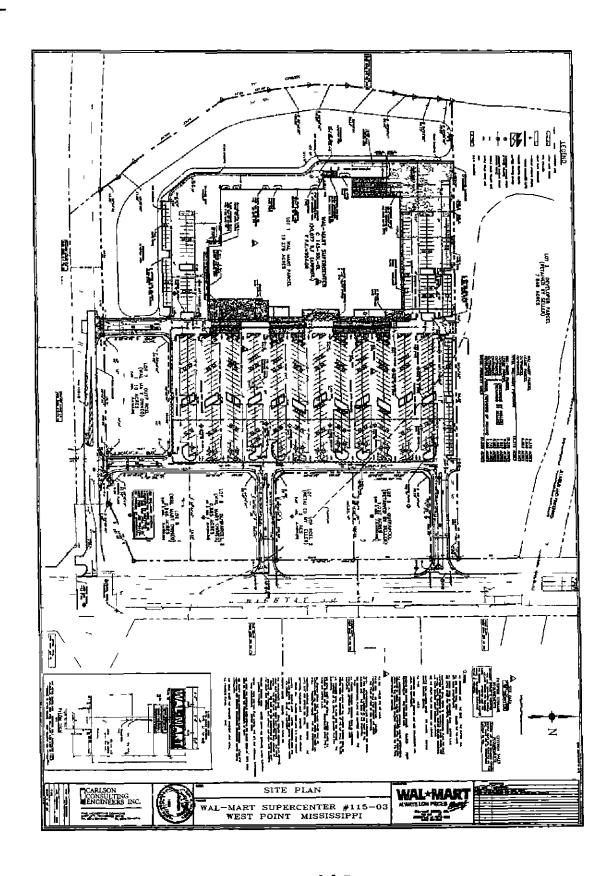
Property Tax Manager

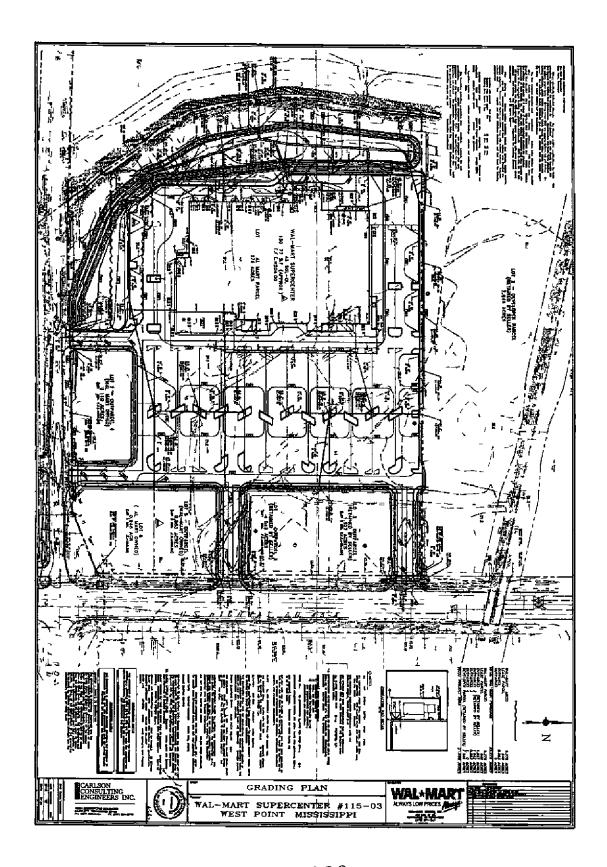
O (479)204-5612

M (479)685-9982

valerie hilliard@wal-mart com







Carlson Consulting Engineers
7068 Ledgestone Commons
Bartlett TN 38133
Joe Justin
(901) 384-0404
(901) 384-0710
Joejustin@carlsonconsulting net

### **ENGINEER'S FACT SHEET**

		West Point M	<u>s</u>				
Store Ty	pe ,	Supercenter					
Store Siz	e l	143 Proto	Si	tore Number	115		
Date of t	his Report	Friday May 04	\$ 2007				
OUTLO	TIEXCESS	PROPERTY		ŞETB	ACKS	··	ZONING
-,	Pies di (icide	Gas lot	Minimum	building setb	acks for each p	roperty	Current zoning
Lot#	Size (in Acres)	Square footage	Front	Left Side	Right Side	Back	Zoning
Lot 5	0 88 AC	38,510	50	15	15	20	<u>C-3</u>
Lot 6	0 95 AC	41,189	50	15	15	20	<u>C-3</u>
Lot 7	1 11 AC	48,348	50	15	15		
le e rect	numant a semi-th				Yes		
	aurant permitte				Yes		
•	seating permit				Yes		İ
Is a driv	e thru permitte	ed?			res		
What ju	nsdiction is the	property in?			City of West	Point	
Are any	of the outlot p	roperties in a F	lood Plain?		Yes		
							l in this package.
lf each o	outlot have a s	eparate zoning	please desc	ribe below or	you may also a	dd any additioi	nal notes on the zor
							<del> </del>
i							
<u></u>						••	
RKING	REQUIREME	<u>NTS</u>					ļ
Wal Ma	rt's required pa	arking ratio					
	Restaurant	15 / 1 000					
							1
				Page 1 of 9			1

	Retail 5 / 1 000		
	[Netal] [ 07   000]		{
	City or County's parking requirement or than Wal Mart's	No	
=	what is the requirement?	L	
700	Restaurant		
	Retail		
	<del></del>		1
GNAGI	<u>E.</u>		
f What	type of signage is allowed for the outlo	S Both	
2 If othe	er please define	<u> </u>	
What 25 fee	is the maximum height allowed for the	signage	
25 ret	er		l l
	- A	I for the annual for	
	is the maximum square footage allower quare feet	d for line signage?	<del></del>
	,444,51660		
			İ
	in how the square footage is calculated	<del></del>	<del>`</del>
logos			
Ĺ		why and give options to change the signage regulation	ns
6 If Oth	ner or No signage is permitted explain v	why and give options to change the signage regulation	ns
6 If Oth	er or No signage is permitted explain v		ns
3 If Oth	ner or No signage is permitted explain v		ns .
3 If Oth	ner or No signage is permitted explain v		ns
7 Is roo	oer or No signage is permitted explain in the signage permitted?  It is the maximum size?		ns
7 Is roo	of signage permitted?  It is the maximum size?	No Yes	ns
7 Is roc 8 What 9 Are v	of signage permitted?  It is the maximum size?  It is the maximum size?  It is the maximum size?	Yes Yes	ns
7 Is roo 8 What 9 Are v 0 Is Ne 1 How	of signage permitted?  It is the maximum size?	Yes Yes Yes Yes Signage and what is required? If for variance to the Planning and Devleopment D	
7 Is roo 8 What 9 Are v 0 Is Ne 1 How Varia	of signage permitted?  It is the maximum size?  It is the wariance permitted?  It is the variance process for outlot are cally a month and half with submittance request will be heard and decide	Yes Yes Yes Signage and what is required? If for variance to the Planning and Devleopment End by the Planning Commission	
7 Is roo 8 What 9 Are v 0 Is Ne 1 How Varia	of signage permitted?  It is the maximum size?  It is the maximum size?  It is the maximum size?  It is the warrance process for outlot stance request will be heard and decide the signage permitted?	Yes Yes Yes Signage and what is required? If for variance to the Planning and Devleopment Devleopment Devleopment Devleopment Devleopment Devleopment Devleopment Devleopment Devleopment Devleopment Devleopment Devleopment Devleopment Devleopment Devleopment Devleopment Devleopment Devleopment Devleopment Devleopment Devleopment Devleopment Devleopment Devleopment Devleopment Devleopment Devleopment Devleopment Devleopment Devleopment Devleopment Devleopment Devleopment Devleopment Devleopment Devleopment Devleopment Devleopment Devleopment Devleopment Devleopment Devleopment Devleopment Devleopment Devleopment Devleopment Devleopment Devleopment Devleopment Devleopment Devleopment Devleopment Devleopment Devleopment Devleopment Devleopment Devleopment Devleopment Devleopment Devleopment Devleopment Devleopment Devleopment Devleopment Devleopment Devleopment Devleopment Devleopment Devleopment Devleopment Devleopment Devleopment Devleopment Devleopment Devleopment Devleopment Devleopment Devleopment Devleopment Devleopment Devleopment Devleopment Devleopment Devleopment Devleopment Devleopment Devleopment Devleopment Devleopment Devleopment Devleopment Devleopment Devleopment Devleopment Devleopment Devleopment Devleopment Devleopment Devleopment Devleopment Devleopment Devleopment Devleopment Devleopment Devleopment Devleopment Devleopment Devleopment Devleopment Devleopment Devleopment Devleopment Devleopment Devleopment Devleopment Devleopment Devleopment Devleopment Devleopment Devleopment Devleopment Devleopment Devleopment Devleopment Devleopment Devleopment Devleopment Devleopment Devleopment Devleopment Devleopment Devleopment Devleopment Devleopment Devleopment Devleopment Devleopment Devleopment Devleopment Devleopment Devleopment Devleopment Devleopment Devleopment Devleopment Devleopment Devleopment Devleopment Devleopment Devleopment Devleopment Devleopment Devleopment Devleopment Devleopment Devleopment Devleopment Devleopment Devleopment Devleopment Devleopment Devleopment Devleopment Devleopment	
7 Is roo 8 What 9 Are v 0 Is Ne 1 How Varia	of signage permitted?  It is the maximum size?  It is the wariance permitted?  It is the variance process for outlot are cally a month and half with submittance request will be heard and decide	Yes Yes Yes Signage and what is required? If for variance to the Planning and Devleopment Devleopment Devleopment Devleopment Devleopment Devleopment Devleopment Devleopment Devleopment Devleopment Devleopment Devleopment Devleopment Devleopment Devleopment Devleopment Devleopment Devleopment Devleopment Devleopment Devleopment Devleopment Devleopment Devleopment Devleopment Devleopment Devleopment Devleopment Devleopment Devleopment Devleopment Devleopment Devleopment Devleopment Devleopment Devleopment Devleopment Devleopment Devleopment Devleopment Devleopment Devleopment Devleopment Devleopment Devleopment Devleopment Devleopment Devleopment Devleopment Devleopment Devleopment Devleopment Devleopment Devleopment Devleopment Devleopment Devleopment Devleopment Devleopment Devleopment Devleopment Devleopment Devleopment Devleopment Devleopment Devleopment Devleopment Devleopment Devleopment Devleopment Devleopment Devleopment Devleopment Devleopment Devleopment Devleopment Devleopment Devleopment Devleopment Devleopment Devleopment Devleopment Devleopment Devleopment Devleopment Devleopment Devleopment Devleopment Devleopment Devleopment Devleopment Devleopment Devleopment Devleopment Devleopment Devleopment Devleopment Devleopment Devleopment Devleopment Devleopment Devleopment Devleopment Devleopment Devleopment Devleopment Devleopment Devleopment Devleopment Devleopment Devleopment Devleopment Devleopment Devleopment Devleopment Devleopment Devleopment Devleopment Devleopment Devleopment Devleopment Devleopment Devleopment Devleopment Devleopment Devleopment Devleopment Devleopment Devleopment Devleopment Devleopment Devleopment Devleopment Devleopment Devleopment Devleopment Devleopment Devleopment Devleopment Devleopment Devleopment Devleopment Devleopment Devleopment Devleopment Devleopment Devleopment Devleopment Devleopment Devleopment Devleopment Devleopment Devleopment Devleopment Devleopment Devleopment Devleopment Devleopment Devleopment Devleopment Devleopment Devleopment Devleopment Devleopment	
7 Is roo 8 What 9 Are v 0 Is Ne 1 How Varia	of signage permitted?  It is the maximum size?  It is the maximum size?  It is the maximum size?  It is the warrance process for outlot stance request will be heard and decide the signage permitted?	Yes Yes Yes Signage and what is required? If for variance to the Planning and Devleopment Devleopment Devleopment Devleopment Devleopment Devleopment Devleopment Devleopment Devleopment Devleopment Devleopment Devleopment Devleopment Devleopment Devleopment Devleopment Devleopment Devleopment Devleopment Devleopment Devleopment Devleopment Devleopment Devleopment Devleopment Devleopment Devleopment Devleopment Devleopment Devleopment Devleopment Devleopment Devleopment Devleopment Devleopment Devleopment Devleopment Devleopment Devleopment Devleopment Devleopment Devleopment Devleopment Devleopment Devleopment Devleopment Devleopment Devleopment Devleopment Devleopment Devleopment Devleopment Devleopment Devleopment Devleopment Devleopment Devleopment Devleopment Devleopment Devleopment Devleopment Devleopment Devleopment Devleopment Devleopment Devleopment Devleopment Devleopment Devleopment Devleopment Devleopment Devleopment Devleopment Devleopment Devleopment Devleopment Devleopment Devleopment Devleopment Devleopment Devleopment Devleopment Devleopment Devleopment Devleopment Devleopment Devleopment Devleopment Devleopment Devleopment Devleopment Devleopment Devleopment Devleopment Devleopment Devleopment Devleopment Devleopment Devleopment Devleopment Devleopment Devleopment Devleopment Devleopment Devleopment Devleopment Devleopment Devleopment Devleopment Devleopment Devleopment Devleopment Devleopment Devleopment Devleopment Devleopment Devleopment Devleopment Devleopment Devleopment Devleopment Devleopment Devleopment Devleopment Devleopment Devleopment Devleopment Devleopment Devleopment Devleopment Devleopment Devleopment Devleopment Devleopment Devleopment Devleopment Devleopment Devleopment Devleopment Devleopment Devleopment Devleopment Devleopment Devleopment Devleopment Devleopment Devleopment Devleopment Devleopment Devleopment Devleopment Devleopment Devleopment Devleopment Devleopment Devleopment Devleopment Devleopment Devleopment Devleopment Devleopment Devleopment Devleopment Devleopment	
7 Is roo 8 What 9 Are v 0 Is Ne 1 How Varia	of signage permitted?  It is the maximum size?  It is the maximum size?  It is the maximum size?  It is the warrance process for outlot stance request will be heard and decide the signage permitted?	Yes Yes Yes Signage and what is required? If for variance to the Planning and Devleopment Devleopment Devleopment Devleopment Devleopment Devleopment Devleopment Devleopment Devleopment Devleopment Devleopment Devleopment Devleopment Devleopment Devleopment Devleopment Devleopment Devleopment Devleopment Devleopment Devleopment Devleopment Devleopment Devleopment Devleopment Devleopment Devleopment Devleopment Devleopment Devleopment Devleopment Devleopment Devleopment Devleopment Devleopment Devleopment Devleopment Devleopment Devleopment Devleopment Devleopment Devleopment Devleopment Devleopment Devleopment Devleopment Devleopment Devleopment Devleopment Devleopment Devleopment Devleopment Devleopment Devleopment Devleopment Devleopment Devleopment Devleopment Devleopment Devleopment Devleopment Devleopment Devleopment Devleopment Devleopment Devleopment Devleopment Devleopment Devleopment Devleopment Devleopment Devleopment Devleopment Devleopment Devleopment Devleopment Devleopment Devleopment Devleopment Devleopment Devleopment Devleopment Devleopment Devleopment Devleopment Devleopment Devleopment Devleopment Devleopment Devleopment Devleopment Devleopment Devleopment Devleopment Devleopment Devleopment Devleopment Devleopment Devleopment Devleopment Devleopment Devleopment Devleopment Devleopment Devleopment Devleopment Devleopment Devleopment Devleopment Devleopment Devleopment Devleopment Devleopment Devleopment Devleopment Devleopment Devleopment Devleopment Devleopment Devleopment Devleopment Devleopment Devleopment Devleopment Devleopment Devleopment Devleopment Devleopment Devleopment Devleopment Devleopment Devleopment Devleopment Devleopment Devleopment Devleopment Devleopment Devleopment Devleopment Devleopment Devleopment Devleopment Devleopment Devleopment Devleopment Devleopment Devleopment Devleopment Devleopment Devleopment Devleopment Devleopment Devleopment Devleopment Devleopment Devleopment Devleopment Devleopment Devleopment Devleopment Devleopment Devleopment Devleopment Devleopment	

ATT	<u>ING</u>			
ls it	requ	red that the property be platted?	Yes	
	1a	If no please explain		<del>-</del>
	1ь	If yes has the plat been recorded?	Yes	
		What is the book page or volume?	Plat Book 4 Pages 36 ar	nd 37
		What was the date it was recorded?	·	
		6-Sep-06		· · · · · · · · · · · · · · · · · · ·
		pperty has not been platted please describe the proce		ble for the cost of platting
Ais	o ind	icate an approximate time line for this to be completed		
Ì				
Į.				<b>\</b>
				<u>,</u>
_			<del></del>	
<u> </u>	–		<del></del>	
L TREE	 ET &	HIGHWAY CUTS	<del> </del>	
		HIGHWAY CUTS s runsduction on this site?		
	no ha	s jurisdiction on this site?	DOT on Hwy 45 and C	Oity on Airport Road
1 W	no ha 1a	s jurisdiction on this site?  If Other please define	DOT on Hwy 45 and C	City on Airport Road
1 W	no ha 1a a peri	s jurisdiction on this site? If Other please define mit required?	Yes	City on Airport Road
1 Wi	no ha 1a a peri 2a	s jurisdiction on this site?  If Other please define  mit required?  If yes is a bond required?	} <del></del>	City on Airport Road
1 Wh 2 Is:	no ha 1a a peri 2a Il the	s jurisdiction on this site?  If Other please define  mit required?  If yes is a bond required?  D O T City or County allow direct access and curb	Yes	City on Airport Road
1 Wr 2 Is: 3 Wi	no ha 1a a peri 2a ili the	s jurisdiction on this site?  If Other please define  mit required?  If yes is a bond required?	Yes	City on Airport Road
1 Wr 2 Is: 3 Wi	no ha  1a a peri 2a II the ts fro	s jurisdiction on this site?  If Other please define mit required?  If yes is a bond required?  DOT City or County allow direct access and curb in the main street or highway in front of the Wallims?	Yes No	City on Airport Road
1 Wr 2 Is: 3 Wi	no ha  1a a peri 2a II the ts fro	s jurisdiction on this site?  If Other please define mit required?  If yes is a bond required?  DOT City or County allow direct access and curb mithe main street or highway in front of the Walliams?	Yes No	City on Airport Road
1 Wr 2 Is: 3 Wi	no ha  1a a peri 2a II the ts fro	s jurisdiction on this site?  If Other please define mit required?  If yes is a bond required?  DOT City or County allow direct access and curb in the main street or highway in front of the Wallims?	Yes No	City on Airport Road
1 Wr 2 Is: 3 Wi	no ha  1a a peri 2a II the ts fro	s jurisdiction on this site?  If Other please define mit required?  If yes is a bond required?  DOT City or County allow direct access and curb in the main street or highway in front of the Wallims?	Yes No	City on Airport Road
1 Wh 2 Is: 3 Wi cu Ma	no ha  1a a peri 2a III the ts froad/Sa 3a	If Other please define mit required?  If yes is a bond required?  DOT City or County allow direct access and curb in the main street or highway in front of the Wallims?  If no please explain  Outlots will have to access internal to the Wall Main.	Yes No No not lot.	City on Airport Road
1 Wh 2 Is: 3 Wi cu Ma	no ha  1a  1a  2a  2a  3a  3a	If Other please define mit required?  If yes is a bond required?  DOT City or County allow direct access and curb mit he main street or highway in front of the Wallims?  If no please explain  Outlots will have to access internal to the Walling and the wall may be accessed by the wall may be accessed.	Yes No	City on Airport Road
1 Wh 2 Is: 3 Wi cu Ma	no ha  1a  1a  2a  2a  3a  3a	If Other please define mit required?  If yes is a bond required?  DOT City or County allow direct access and curb mithe main street or highway in front of the Wallims?  If no please explain  Outlots will have to access internal to the Wallins and the wall may be accessed by the wall may be accessed by the wall may be accessed by the wall may be accessed by the wall may be accessed by the wall may be accessed by the wall may be a median in tront of the property can it be cut?	Yes No No not lot.	City on Airport Road
1 Wh 2 Is: 3 Wi cu Ma	no ha  1a  1a  2a  2a  3a  3a	If Other please define mit required?  If yes is a bond required?  DOT City or County allow direct access and curb mit he main street or highway in front of the Wallims?  If no please explain  Outlots will have to access internal to the Walling and the wall may be accessed by the wall may be accessed.	Yes No No not lot.	City on Airport Road
1 Wh 2 Is: 3 Wi cu Ma	no ha  1a  1a  2a  2a  3a  3a	If Other please define mit required?  If yes is a bond required?  DOT City or County allow direct access and curb mithe main street or highway in front of the Wallims?  If no please explain  Outlots will have to access internal to the Wallins and the wall may be accessed by the wall may be accessed by the wall may be accessed by the wall may be accessed by the wall may be accessed by the wall may be accessed by the wall may be a median in tront of the property can it be cut?	Yes No No not lot.	City on Airport Road
1 Wh 2 Is: 3 Wi cu Ma	no ha  1a  1a  2a  2a  3a  3a	If Other please define mit required?  If yes is a bond required?  DOT City or County allow direct access and curb mithe main street or highway in front of the Wallims?  If no please explain  Outlots will have to access internal to the Wallins and the wall may be accessed by the wall may be accessed by the wall may be accessed by the wall may be accessed by the wall may be accessed by the wall may be accessed by the wall may be a median in tront of the property can it be cut?	Yes No No not lot.	City on Airport Road
1 Wh 2 Is: 3 Wi cu Ma	1a 1a peri 2a peri 2a Ill the ts fro 3a there	If Other please define mit required?  If yes is a bond required?  DOT City or County allow direct access and curb mithe main street or highway in front of the Wallims?  If no please explain  Outlots will have to access internal to the Wallins and main street or highway in front of the Wallins and please explain.	Yes No No not lot.	City on Airport Road
1 Wh 2 Is: 3 Wi cu Ma	1a 1a peri 2a peri 2a Ill the ts fro 3a there	If Other please define mit required?  If yes is a bond required?  DOT City or County allow direct access and curb in the main street or highway in front of the Walliams?  If no please explain  Outlots will have to access internal to the Walliams a median in rront of the property can it be cut?  Please describe  No median	Yes No No not lot.	City on Airport Road

		future highway/street changes anticipated?	No
	5a	if yes please describe along with the time line and local	ation
	Are side	walks required?	No
	6a	If so what type and size	
			Yes
		affic study made for Wal-Mart?	Yes
		If yes were the outlot(s) included?	1
	/ D	What was the estimated traffic for each parcel?  24-Hour Two-Way Weekday Volume	
		Lot 5 789 Lot 6 1 078 Lot 7 354	
	7.	Will an additional traffic study be required for each user?	INO.
		If yes, please explain why and the timeline after subm	
	70	" yes, please expent wity and the unterme and subm	inted
		<u> </u>	
	LITIES		
7			
<u>၂</u>			
<u>1</u>	<u>Water</u>		T
		erline stubbed to the outlot property line(s)?	No
	is a wat	ease explain where water is accessed	No
	is a wat		No
	is a wat	ease explain where water is accessed	No
· ]	is a wat If no pla Water n	ease explain where water is accessed	City of West Point
. ]	is a wat If no plu Water I	ease explain where water is accessed s available along the frontage of the property	
· }	is a wat if no pla Water r. What is What is	ease explain where water is accessed s available along the frontage of the property the jurisdiction of the water line?	City of West Point
· ]	is a wat if no plu Water r  What is What is What is	the size of the water main?	City of West Point
3	Is a wat If no pla Water n What is What is What is What is	the jurisdiction of the water main? the normal pressure?	City of West Point  10 inch  Static pressure 63 5 psi
3	Is a wat If no ple Water r. What is What is What is What is What is	the jurisdiction of the water line? the normal pressure? the Tap Fee?	City of West Point  10 inch  Static pressure 63 5 psi  Depends on tap size (\$800 for a 2" tap)  Cost is included in tap fee  Yes
3 1 5 5 7 7 3 3	What is What is What is What is What is Can the	the size of the water main? the normal pressure? the Tap Fee? the 1 1/2 meter fee?	City of West Point  10 inch  Static pressure 63 5 psi  Depends on tap size (\$800 for a 2" tap)  Cost is included in tap fee
3 1 5 5 7 3 3 9	What is What is What is What is What is What is What is What is What is What is Can the	the jurisdiction of the water line? the size of the water main? the normal pressure? the Tap Fee? the 1 1/2 meter fee?	City of West Point  10 inch  Static pressure 63 5 psi  Depends on tap size (\$800 for a 2" tap)  Cost is included in tap fee  Yes
3 1 5 5 7 3 9	What is What is What is What is What is What is Are back	the jurisdiction of the water line? the size of the water main? the normal pressure? the Tap Fee? the 1 1/2 meter fee? those bibs & imigation be on a separate meter? the size of the line required?	City of West Point  10 inch  Static pressure 63 5 psi  Depends on tap size (\$800 for a 2" tap)  Cost is included in tap fee  Yes  Depends on what will be constructed


Is sanitary sewer ava	dable at the prop	erty line(s)?		Yes			l
What is the size of the		,,		8"			
3 What is the Junsdiction		ine?		City of West Point			j
Nearest manhole	Lot 5	Rım El	Wye Stub	Inv El Out	190 48		   
	Lot 6	Rım El	199 5	Inv El Out	189 16		1
	Lot 7	Rım Él	Stub	Inv El Out	189 76		
s Is a grease trap requi	red for a restaur			Yes			
6 Are tap fees based o	n water usage?			No			İ
7 Is the tap to be made	by the city or all	local plumbe	n	Crty			T
8 What is the sewer tag	o fee?			\$200 for 6° se	ewer		
9 Are there any special	l assessments?			No			
0 Is there a current mo	ratorium or a cha	ance for one	in the future?	No			
							ĺ
1 to an apparent	and for example:			Yes			
1 Is an easement requ		sewer/		Yes			-
11a Will it be pla	atted?			[,63			
					ı		1
	A 1-1-1	a canta ruci	am ha usad?	lar/A I			1
2 If sanitary sewer is n	ot avallable can	a sepuc sys	tem be used a	IVA			
2 If sanitary sewer is n 12a What type?		a sepuc sys	tem be used	IVA			<u> </u>
			em be used				<u> </u>
12a What type?			em be used	IVA	· · · · · · · · · · · · · · · · · · ·		
12a What type?		————			· <del></del>		
12a What type?		a sepiic sys	em be used	, iva			
12a What type?  N/A  12b Remarks		a sepiic sys	em be used	108			
12a What type?		a sepuc sys	em be used	108			
12a What type?  N/A  12b Remarks		a sepuc sys	em be used	108			
12a What type?  N/A  12b Remarks		a sepuc sys	em be used				
12a What type?  N/A  12b Remarks		a sepuc sys	em be used	N/A			
12a What type?  N/A  12b Remarks  N/A	be paved over?		em be used				
12a What type?  N/A  12b Remarks  N/A  3 Can the septic field I	be paved over?		em be used	N/A			
12a What type?  N/A  12b Remarks  N/A  3 Can the septic field I 4 Has a percolation te 14a When?	be paved over? st been performe			N/A N/A N/A			
12a What type?  N/A  12b Remarks  N/A  3 Can the septic field I 4 Has a percolation te 14a When? 14b What were	be paved over?			N/A N/A N/A			
12a What type?  N/A  12b Remarks  N/A  3 Can the septic field I 4 Has a percolation te 14a When?	be paved over? st been performe			N/A N/A N/A			
12a What type?  N/A  12b Remarks  N/A  3 Can the septic field I 4 Has a percolation te 14a When? 14b What were	be paved over? st been performe			N/A N/A N/A			
12a What type?  N/A  12b Remarks  N/A  3 Can the septic field I 4 Has a percolation te 14a When? 14b What were  N/A	be paved over? st been performe the results? (1)	ed? n 30 minutes	is required f	N/A N/A N/A or a restaurant)			
12a What type?  N/A  12b Remarks  N/A  3 Can the septic field If 4 Has a percolation te 14a When? 14b What were  N/A  14c If the test of	be paved over? st been performe	ed? n 30 minutes	is required f	N/A N/A N/A or a restaurant)			
12a What type?  N/A  12b Remarks  N/A  3 Can the septic field I 4 Has a percolation te 14a When? 14b What were  N/A	be paved over? st been performe the results? (1)	ed? n 30 minutes	is required f	N/A N/A N/A or a restaurant)			
12a What type?  N/A  12b Remarks  N/A  3 Can the septic field If 4 Has a percolation te 14a When? 14b What were  N/A  14c If the test of	be paved over? st been performe the results? (1)	ed? n 30 minutes	is required f	N/A N/A N/A or a restaurant)			
12a What type?  N/A  12b Remerks  N/A  13 Can the septic field it 4 Has a percolation te 14a When? 14b What were  N/A  14c If the test of  N/A	be paved over? st been performe the results? (1 i	ed? in 30 minutes	is required for	N/A N/A or a restaurant) are the alterna	tive solutions'		
12a What type?  N/A  12b Remarks  N/A  3 Can the septic field If 4 Has a percolation te 14a When? 14b What were  N/A  14c If the test of	be paved over? st been performe the results? (1 i	ed? in 30 minutes	is required for	N/A N/A or a restaurant) are the alterna	tive solutions'		ed

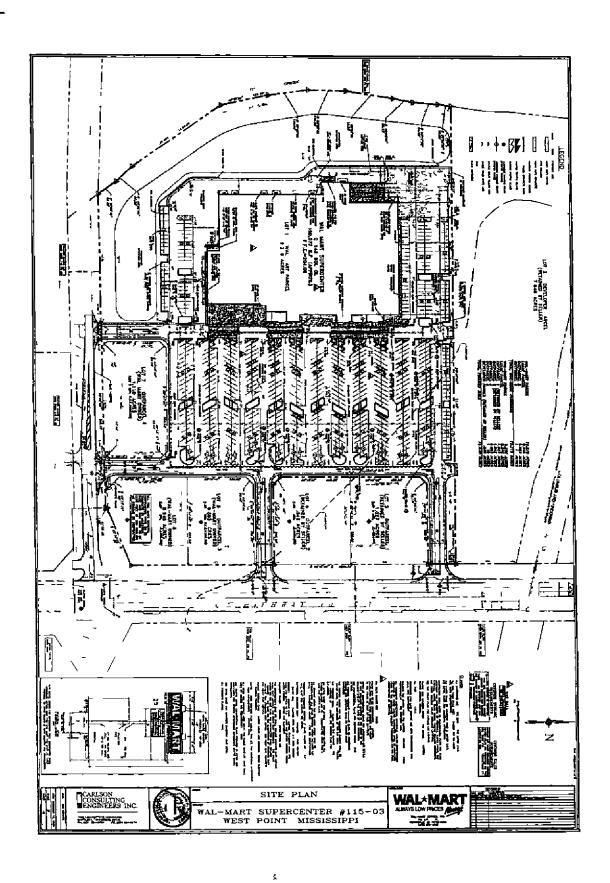
Storm sewer is available			
Has Wall Mart's detention facility been sized to accept the drainage	Yes		
2a Please state the criteria			
The pond and storm sewer system has been desi	gned for the b	uild-out of the or	utparcels
Is the Wai Mart detention pond included in any of the outlots?	No	]	
Has the storm sewer line been stubbed to the outlot(s)?	Yes	}	
Who has junsdiction of the storm sewer?	Private		
What is the size of the storm sewer?	24"		
What is the depth?	4 1 feet		<u> </u>
What is the tap fee?	N/A		
Are calch basins required?	No		]
Is an easement required for storm sewer?	No	}	1
**Note Purchaser will have to comply fully with any feder permits or other authorizations or approvals or other requ control of erosion or sediment discharges from construct Water Act, 33 U.S.C. 1251 et seq. and the Storm Water G Construction Activities (collectively the "Storm Water Rei a Storm Water Pollution Prevention Plan (if applicable) to	nrements relat ion projects in eneral Permit t quirements") in	ting to storm wa ncluding but not for Discharges a ncluding without	ter discharges or I fimited to the Cle ssociated with I limitation prepar
permits or other authorizations or approvals or other requestriction of erosion or sediment discharges from construct Water Act, 33 U.S.C. 1251 et seq. and the Storm Water G. Construction Activities (collectively the "Storm Water Rel	nrements relation projects in eneral Permit t quirements") n avoid negative	ting to storm wa ncluding but not for Discharges a ncluding without	ter discharges or I fimited to the Cle ssociated with I limitation prepar
permits or other authorizations or approvals or other requestriction of erosion or sediment discharges from construct Water Act, 33 U S C 1251 et seq and the Storm Water G Construction Activities (collectively the "Storm Water Rea Storm Water Pollution Prevention Plan (if applicable) to sediment controls during earth disturbing activities if an Electric	irrements relation projects in eneral Permit i quirements") in avoid negative	ting to storm wa ncluding but not for Discharges a ncluding withou ely impacting an	ter discharges or I fimited to the Cle ssociated with I limitation prepar ly erosion or
permits or other authorizations or approvals or other requestriction of erosion or sediment discharges from construct Water Act, 33 U S C 1251 et seq and the Storm Water G Construction Activities (collectively the "Storm Water Rela Storm Water Pollution Prevention Plan (if applicable) to sediment controls during earth disturbing activities if an Electric  What is the location of the electric	irrements relation projects in eneral Permit i quirements") in avoid negativi y	ting to storm wa ncluding but not for Discharges a ncluding withou ely impacting an	ter discharges or I fimited to the Cle ssociated with I limitation prepar
permits or other authorizations or approvals or other requestriction of erosion or sediment discharges from construct Water Act, 33 U.S.C. 1251 et seq. and the Storm Water G. Construction Activities (collectively the "Storm Water Rea Storm Water Pollution Prevention Plan (if applicable) to sediment controls during earth disturbing activities if an Electric.  What is the location of the electric.	irrements relation projects in eneral Permit i quirements") in avoid negative	ting to storm wa ncluding but not for Discharges a ncluding withou ely impacting an	ter discharges or I fimited to the Cle ssociated with I limitation prepar ly erosion or
permits or other authorizations or approvals or other requestriction of erosion or sediment discharges from construct Water Act, 33 U.S.C. 1251 et seq. and the Storm Water G. Construction Activities (collectively the "Storm Water Rea a Storm Water Pollution Prevention Plan (if applicable) to sediment controls during earth disturbing activities if an Electric.  What is the location of the electric is it overhead or underground?  What is the voltage?	irrements relation projects in eneral Permit in quirements") in avoid negative v East side of Overhead	ting to storm wa ncluding but not for Discharges a ncluding withou ely impacting an	ter discharges or I fimited to the Cle ssociated with I limitation prepar ly erosion or
permits or other authorizations or approvals or other requestriction of erosion or sediment discharges from construct Water Act, 33 U.S.C. 1251 et seq. and the Storm Water G. Construction Activities (collectively the "Storm Water Rea Storm Water Pollution Prevention Plan (if applicable) to sediment controls during earth disturbing activities if an Electric  What is the location of the electric is it overhead or underground?  What is the voltage?  What is the phase?	irrements relation projects in eneral Permit i quirements") in avoid negativi y	ting to storm wa ncluding but not for Discharges a ncluding withou ely impacting an	ter discharges or I fimited to the Cle ssociated with I limitation prepar ly erosion or
permits or other authorizations or approvals or other requestriction of erosion or sediment discharges from construct Water Act, 33 U.S.C. 1251 et seq. and the Storm Water G. Construction Activities (collectively the "Storm Water Rea a Storm Water Pollution Prevention Plan (if applicable) to sediment controls during earth disturbing activities if an Electric What is the location of the electric is it overhead or underground? What is the voltage? What is the phase? What is the wire?	irrements relation projects in eneral Permit in eneral Permit in avoid negative y  East side of Overhead  3 phase	ting to storm wa neluding but not for Discharges a neluding withou ely impacting an f Hwy 45 and Soi	ter discharges or I fimited to the Cle ssociated with I limitation prepar y erosion or  uth side of Airpon
permits or other authorizations or approvals or other required control of erosion or sediment discharges from construct Water Act, 33 U S C 1251 et seq and the Storm Water G Construction Activities (collectively the "Storm Water Rea a Storm Water Pollution Prevention Plan (if applicable) to sediment controls during earth disturbing activities if an Electric  What is the location of the electric is it overhead or underground?  What is the voltage?  What is the phase?  What is the jurisdiction of the electricity?	irrements relation projects in eneral Permit in quirements") in avoid negative v  East side of Overhead  3 phase	ting to storm wa ncluding but not for Discharges a ncluding withou ely impacting an	ter discharges or I fimited to the Cle ssociated with I limitation prepar y erosion or  uth side of Airpon
permits or other authorizations or approvals or other required control of erosion or sediment discharges from construct Water Act, 33 U S C 1251 et seq and the Storm Water G Construction Activities (collectively the "Storm Water Rea a Storm Water Pollution Prevention Plan (if applicable) to sediment controls during earth disturbing activities if an Electric  What is the location of the electric is it overhead or underground?  What is the voltage?  What is the phase?  What is the jurisdiction of the electricity?	irrements relation projects in eneral Permit in quirements") in avoid negatively  East side of Overhead  3 phase  4 County El	ting to storm wa neluding but not for Discharges a neluding withou ely impacting an f Hwy 45 and Soi	ter discharges or I fimited to the Cle ssociated with I limitation prepar y erosion or  uth side of Airpon
permits or other authorizations or approvals or other required control of erosion or sediment discharges from construct Water Act, 33 U.S.C. 1251 et seq. and the Storm Water G. Construction Activities (collectively the "Storm Water Rea a Storm Water Pollution Prevention Plan (if applicable) to sediment controls during earth disturbing activities if an Electric  What is the location of the electric is it overhead or underground?  What is the voltage?  What is the phase?  What is the jurisdiction of the electricity?  Is underground service required?  7a. If yes, will the power company bring conduit and wire.	irrements relation projects in eneral Permit in quirements") in avoid negatively  East side of Overhead  3 phase  4 County El	ting to storm wa neluding but not for Discharges a neluding withou ely impacting an f Hwy 45 and Soi	ter discharges or I fimited to the Cle ssociated with I limitation prepar y erosion or  uth side of Airpon
permits or other authorizations or approvals or other required control of erosion or sediment discharges from construct Water Act, 33 U.S.C. 1251 et seq. and the Storm Water G. Construction Activities (collectively the "Storm Water Rea a Storm Water Pollution Prevention Plan (if applicable) to sediment controls during earth disturbing activities if an Electric.  What is the location of the electric is it overhead or underground?  What is the voltage?  What is the phase?  What is the jurisdiction of the electricity?  Is underground service required?  7a If yes will the power company bring conduit and wire to the transformer and/or building?	irrements relation projects in eneral Permit in eneral Permit in eneral permit in eneral permit in eneral permit in eneral permit in eneral permit in eneral permit in eneral permit in eneral permit in eneral permit in eneral permit in eneral permit in eneral permit in eneral permit in eneral permit in eneral permit in eneral permit in eneral permit in eneral permit in eneral permit in eneral permit in eneral permit in eneral permit in eneral permit in eneral permit in eneral permit in eneral permit in eneral permit in eneral permit in eneral permit in eneral permit in eneral permit in eneral permit in eneral permit in eneral permit in eneral permit in eneral permit in eneral permit in eneral permit in eneral permit in eneral permit in eneral permit in eneral permit in eneral permit in eneral permit in eneral permit in eneral permit in eneral permit in eneral permit in eneral permit in eneral permit in eneral permit in eneral permit in eneral permit in eneral permit in eneral permit in eneral permit in eneral permit in eneral permit in eneral permit in eneral permit in eneral permit in eneral permit in eneral permit in eneral permit in eneral permit in eneral permit in eneral permit in eneral permit in eneral permit in eneral permit in eneral permit in eneral permit in eneral permit in eneral permit in eneral permit in eneral permit in eneral permit in eneral permit in eneral permit in eneral permit in eneral permit in eneral permit in eneral permit in eneral permit in eneral permit in eneral permit in eneral permit in eneral permit in eneral permit in eneral permit in eneral permit in eneral permit in eneral permit in eneral permit in eneral permit in eneral permit in eneral permit in eneral permit in eneral permit in eneral permit in eneral permit in eneral permit in eneral permit in eneral permit in eneral permit in eneral permit in eneral permit in eneral permit in eneral permit in eneral permit in eneral permit in eneral permit in eneral permit in eneral permit in eneral permit in eneral permit in eneral pe	ting to storm wa neluding but not for Discharges a neluding withou ely impacting an f Hwy 45 and Soi	ter discharges or I fimited to the Cle ssociated with I limitation prepar y erosion or  uth side of Airpon
permits or other authorizations or approvals or other required of erosion or sediment discharges from construct Water Act, 33 U.S.C. 1251 et seq. and the Storm Water G. Construction Activities (collectively the "Storm Water Rela Storm Water Pollution Prevention Plan (if applicable) to sediment controls during earth disturbing activities if an Electric  What is the location of the electric is it overhead or underground?  What is the voltage?  What is the phase?  What is the junsdiction of the electricity?  Is underground service required?  7a If yes will the power company bring conduit and wire to the transformer and/or building?	irrements relation projects in eneral Permit; quirements") in avoid negative y  East side of Overhead  3 phase  4 County El No	ting to storm wa neluding but not for Discharges a neluding withou ely impacting an f Hwy 45 and Soi	ter discharges or I fimited to the Cle ssociated with I limitation preparty erosion or uth side of Airpon

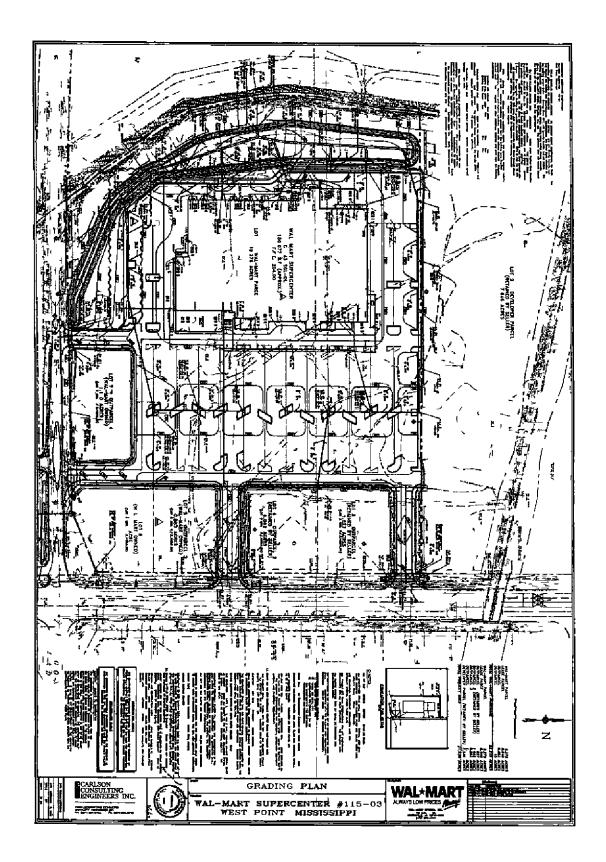
7d Can the outlots be serviced with either a pole mounted or pad mounted transformer?	d
is the primary service connected to the existing transformer?	Select One
8a Is there any service charges or connection fees?	Yes
8b What is the cost?	\$25 meter set fee
is an additional utility easement required for electric service to the outlot(s)?	No
<u>Gas</u>	
What is the location of the gas line?	West side of Hwy 45 and north side of Airport
What is the maximum amount available?	Not known
What is the jurisdiction of the gas line?	Atmos Energy Corp
What type of commitment will the gas company give?	Not known
Will the gas company bring the line to the building?	Yes
5a What is the estimated cost to do so?	Depends on required length of gas line
5b What is the size of the gas line?	2*
5c What is the pressure of the gas line?	Not known
5d What is the BTU/CF rating?	Not known
5e What is the specific gravity?	Not known
5f Is a meter fee required?	No
or is a motor too required.	
6 Is an easement required for gas?	No
<u>Telephone</u>	
1 What is the location of the telephone line?	East side of Hwy 45 and South side of Airport
2 Is under ground service required?	Na
3 Who is responsible for bringing telephone lines to the building	7
Owner responsible for installing conduit and telephone c	ompany wili instali cables
ELEC	
FEES  1 Are there any unusually expensive fees or assessments	[
relating to the future development of this property? If so pleast describe in detail and attach a schedule if available	se No
2 Explain	
N/A	
	)
DANI DANA AADTO	Ţ
BUILDING CODES	<u> </u>
	· ·
Page 7 of	i9 (

	Civil does not have that Information	
L	1a What is the date they were adopted	
,	What is the building permit fee schedule?	
	Civil does not have that information	
L	Are the parcels located in a fire zone or district?	No
	Are there any special fire department requirements in addition to standard plans?	No
	SITE / LANDSCAPING	
l	Is there a landscaping ordinances in place?	Yes
	1a What is the ordinance number	13 2 3
	1b What is the date it was adopted?	1/1/2000
2	What type of solid waste disposal is permitted?	
	2a Compaction	Select Yes/No
	2b Bulk pick up	Select Yes/No
	2c Front toader	Select Yes/No
	2d Side loader	Select Yes/No
	2e Rear loader	Select Yes/No
	2f Who are the service providers of solid waste?	
3	**Wal Mart requires minimum of concrete block so Is this requirement adequate for the jurisdiction?	reening for compactors and dumpsters.  Yes
	is a drain required in the trash area?  Are hot and cold water hose bibs required in the trash area?	Select Yes/No Select Yes/No
	SOILS / ENVIRONMENTAL	
	Will the outlot/excess property be rough graded and the utilities brought to the property line?	1
2	Are they compacted to Wal Mart's specs?	Yes]

Did the Phase 1 Environmental report indicate contamination?	No	
3a Report prepared by	Terracon	
3b Dated	10/19/2006	
Is any portion of this property in a flood plain or wetland area?	Yes	
4a Please explain (This should be noted clearly on the g The outlots are located within the 100 year floodple 5 6 and 7 is 203 50  TRAFFIC		for Lots
	r esta ?	
What is the average daily traffic of the roads that connect to our 249 on Airport Road and 15 436 on Hwy 45	site.	
		•
What is the volume of traffic per day on the roads that connect	to our site?	
	Í	
What are the traffic counts per year on the roads that connect to	o our site?	
That are the name cooms per year on the roads that controls to		
<u> </u>		
develop these parcels  PLEASE MAKE ANY ADDITIONAL NOTES THAT ARE IMPO	DRTANT TO THIS PROJECT IN THE BOX	BELOW
	İ	
	j	
l .		
CONTACTS		
CONTACTS  You should attach a document to your e mail with all the local	contacts (from your cover sheet)	
<del></del>	contacts (from your cover sheet)	
<del></del>	contacts (from your cover sheet)	
<del></del>	contacts (from your cover sheet)	
<del></del>	contacts (from your cover sheet)	
You should attach a document to your e mail with all the local		







Carlson Consulting Engineers
7068 Ledgestone Commons
Bertlett TN 38133
Joe Justin
(901) 384-0404 (901) 384-0710 joejustin@carlsonconsulting net

#### **ENGINEER'S FACT SHEET**

Location of Project	West Point, MS	
Store Type	Supercenter	
Store Size	143 Proto	Store Number 115
Date of this Report	Friday May 04 2007	

OUTLO	T / EXCESS	PROPERTY	<u>SETBACKS</u>			ZONING	
	Pleas do (loci de (	Gas lot	Minimum building setbacks for each property				Current zoning
Lot#	Size (in Acres)	Square footage	Front	Left Side	Right Side	Back	Zoning
Lot 5	0 88 AC	38,510	50	15	15	20	€-3
Lot 6	0 95 AC	41,189	50	15	15	20	Ç-3
Lot 7	1 11 AC	48,348	50	15	15	20	C-3

	ot 7	1 11 AC	48,348	50	15	15	20	C-3
N	I <u>NG</u>							
		he zoning for the	authorie Vayeas	e ntaparh/2				
	C 3	rie zonang tor trie	e Obligate Notes	is higherry:				
١								
١								l l
	s a resta	urant permitted	?	<u> </u>	Ye	s		
ı	s patio s	eating permitted	17		Ye	s		
. [	s a drive	thru permitted?	ı		Ye	5		l
					_			<u> </u>
,	What jun	sdiction is the pi	roperty in?		Cit	y of West Po	int	
<b>.</b>		of the outlot prop			Ye			
		he Classificatio						
•	lf each o	utlot have a sep	arate zoning ple	ase describe	below or you	may also add	l any additional	notes on the zonii
г								
								ľ
ļ								
ļ							<del></del>	<del>- i</del> -
ΑF	<u>KING F</u>	<u>REQUIREMEN</u>	<u>TS</u> _					
1	Wal Mar	ts required park	ing ratio					
		Restaurant	15 / 1 000					

	<u></u>
	Retail5 / 1 000
2	Is the City or County's parking requirement
	greater than Wal Mart's
	If Yes what is the requirement?
	Restaurant
	Retail
SIG	NAGE
1	What type of signage is allowed for the outlots
2	If other please define
3	What is the maximum height allowed for the signage
	25 feet
	<u> </u>
4	What is the maximum square footage allowed for the signage?
	100 square feet
5	Explain how the square footage is calculated  Square footage is calculated on the actual size of the sign not just he square footage of the lettering and
	logos
6	If Other or No signage is permitted explain why and give options to change the signage regulations
7	Is roof signage permitted?
	What is the maximum size?
o	Vyhat is une maximum size
	Are wall logo s and/or signs permitted?
	Is Neon signage permitted?
11	How long is the variance process for outlot signage and what is required?  Typically a month and half with submittal for variance to the Planning and Devleopment Department. The
	variance request will be heard and decided by the Planning Commission
12	Describe all reviews hearings variances and general requirements known at this time
	Make application to the City for building sign and pay associated fees
	1

ATTING	Yes	
Is it required that the property be platted?	103	
1a If no please explain	<del></del>	<del></del> _
dh. If you have the plat been reported?	Yes	1
1b If yes has the plat been recorded?  1c What is the book page of volume?	Plat Book 4 Pages 36 and 37	
1d What was the date it was recorded?		<del></del>
6-Sep-06		<del></del>
If the property has not been platted please describe the proce		cost of platting
Also indicate an approximate time line for this to be completed	1 	<del></del> -
1		1
		ļ
<u></u>		
DOET & LIFELINIAN CLITC	<del></del>	
REET & HIGHWAY CUTS  Who has jurisdiction on this site?	DOT on Hun 45 and City on Al	most Payd
Who has jurisdiction on this site?  1a If Other please define	DOT on Hwy 45 and City on Al	rport Road
Who has jurisdiction on this site?  1a If Other please define  Is a permit required?	Yes	rport Road
Who has jurisdiction on this site?  1a If Other please define? ! Is a permit required?  2a If yes is a bond required?	<del></del>	rport Road
Who has jurisdiction on this site?  1a If Other please define ! Is a permit required?  2a If yes is a bond required?  Will the DOT City or County allow direct access and curb	Yes No	rport Road
Who has jurisdiction on this site?  1a If Other please define? ! Is a permit required?  2a If yes is a bond required?	Yes	rport Road
Who has jurisdiction on this site?  1a If Other please define? Is a permit required?  2a If yes is a bond required? Will the DOT City or County allow direct access and curb cuts from the main street or highway in front of the Wal Mart/Sams?  3a If no please explain	Yes No No	rport Road
Who has jurisdiction on this site?  1a If Other please define? Is a permit required?  2a If yes is a bond required? Will the D.O.T. City or County allow direct access and curb cuts from the main street or highway in front of the Wal Mart/Sams?	Yes No No	rport Road
Who has jurisdiction on this site?  1a If Other please define? Is a permit required?  2a If yes is a bond required? Will the DOT City or County allow direct access and curb cuts from the main street or highway in front of the Wal Mart/Sams?  3a If no please explain	Yes No No	rport Road
Who has jurisdiction on this site?  1a If Other please define? Is a permit required?  2a If yes is a bond required? Will the DOT City or County allow direct access and curb cuts from the main street or highway in front of the Wal Mart/Sams?  3a If no please explain	Yes No No	rport Road
Who has jurisdiction on this site?  1a If Other please define  Is a permit required?  2a If yes is a bond required?  Will the DOT City or County allow direct access and curb cuts from the main street or highway in front of the Wal Mart/Sam's?  3a If no please explain  Outlots will have to access internal to the Wal Mart/Sam's.	Yes No No	rport Road
Who has jurisdiction on this site?  1a If Other please define? Is a permit required? 2a If yes is a bond required? Will the DOT City or County allow direct access and curb cuts from the main street or highway in front of the Wal Mart/Sams?  3a If no please explain Outlots will have to access internal to the Wal Mart/Sams?	Yes No No Iart lot.	rport Road
Who has jurisdiction on this site?  1a If Other please define  Is a permit required?  2a If yes is a bond required?  Will the DOT City or County allow direct access and curb cuts from the main street or highway in front of the Wal Mart/Sam's?  3a If no please explain  Outlots will have to access internal to the Wal Mart/Sam's.	Yes No No Iart lot.	rport Road
Who has jurisdiction on this site?  1a If Other please define  Is a permit required?  2a If yes is a bond required?  Will the DOT City or County allow direct access and curb cuts from the main street or highway in front of the Wal Mart/Sams?  3a If no please explain  Outlots will have to access internal to the Wal Mart/Sams?  4 If there is a median in front of the property can it be cut?  4a Please describe	Yes No No Iart lot.	rport Road
Who has jurisdiction on this site?  1a If Other please define  Is a permit required?  2a If yes is a bond required?  Will the DOT City or County allow direct access and curb cuts from the main street or highway in front of the Wal Mart/Sams?  3a If no please explain  Outlots will have to access internal to the Wal Mart/Sams?  4 If there is a median in front of the property can it be cut?  4a Please describe	Yes No No Iart lot.	rport Road
Who has jurisdiction on this site?  1a If Other please define?  2a If yes is a bond required?  Will the DiO T. City or County allow direct access and curb cuts from the main street or highway in front of the Wal Mart/Sams?  3a If no please explain  Outlots will have to access internal to the Wal Mart/Sams?  4 If there is a median in front of the property can it be cut?  4a Please describe  No median	Yes No No Iart lot.	rport Road
Who has jurisdiction on this site?  1a If Other please define  Is a permit required?  2a If yes is a bond required?  Will the DOT City or County allow direct access and curb cuts from the main street or highway in front of the Wal Mart/Sams?  3a If no please explain  Outlots will have to access internal to the Wal Mart/Sams?  4 If there is a median in front of the property can it be cut?  4a Please describe	Yes No No Iart lot.	rpart Road

	5a	If yes please describe along with the time line and loc	ahèn	
	~-	The same and same and same and same and same same same same same same same same	Mark I.	
		}		
ļ	Are side	walks required?	No	
	6а	tf so what type and size		
		}		
				<u> </u>
١		raffic study made for Wal Mart?	Yes	
		If yes were the outlot(s) included?	Yes	<u> </u>
	7b	What was the estimated traffic for each parcel?  24-Hour Two-Way Weekday Volume	<del></del>	<u> </u>
		Lot 5 789 Lot 6 1 078 Lot 7 354		 
				•
	7~	Will an additional traffic study be required for each user?	No	<u> </u>
	16	will all additional traffic study be required for each user	<u>_</u>	
		If use please explain why and the limeline after culting	utted	
		If yes, please explain why, and the limeline after subm	nitted	<u>.                                    </u>
		If yes, please explain why and the limeline after subm	ntted	<u></u>
		If yes, please explain why, and the timeline after subm	ntted	
		If yes, please explain why and the timeline after subm	ntted	
<u> </u>			ntted	
	7d		ntted	
	7d .ITIES Water		No	
	7d .ITIES .Water Is a wat			
!	7d .ITIES Water Is a wat If no ple	erline stubbed to the outlot property line(s)?		
· ·	7d .ITIES Water Is a wat If no ple	erline stubbed to the outlot property line(s)? ease explain where water is accessed		
: [	7d .ITIES Water Is a wat If no pi Water i	erline stubbed to the outlot property line(s)? ease explain where water is accessed s available along the frontage of the property	No	
[	ITIES Water Is a wat If no plu Water i	erline stubbed to the outlot property line(s)? ease explain where water is accessed s available along the frontage of the property the junsdiction of the water line?		
	.ITIES Water Is a wat If no plu Water r What is	erline stubbed to the outlot property line(s)? ease explain where water is accessed s available along the frontage of the property the junsdiction of the water line? the size of the water main?	No City of West Point	
	ITIES Water Is a wat If no ple Water Water What is What is	erline stubbed to the outlot property line(s)? ease explain where water is accessed s available along the frontage of the property the junsdiction of the water line? the size of the water main? the normal pressure?	No City of West Point 10 Inch	tap)
: [	JTIES Water Is a wat If no pli Water i What is What is What is What is	erline stubbed to the outlot property line(s)?  ease explain where water is accessed s available along the frontage of the property  the junsdiction of the water line? the size of the water main? the normal pressure? the Tap Fee?	No  City of West Point  10 Inch  Static pressure 63 5 psi	(ap)
	JTIES  Water Is a wat If no ple Water r  What is What is What is What is	erline stubbed to the outlot property line(s)? ease explain where water is accessed s available along the frontage of the property the junsdiction of the water line? the size of the water main? the normal pressure?	No  City of West Point  10 Inch  Static pressure 63 5 psi  Depends on tap size (\$800 for a 2	(ap)
	ITIES Water Is a wat If no ple Water r What is What is What is What is Can the	erline stubbed to the outlot property line(s)?  ease explain where water is accessed  s available along the frontage of the property  the junsdiction of the water line?  the size of the water main?  the normal pressure?  the Tap Fee?  the 1 1/2 meter fee?  shose bibs & irrigation be on a separate meter?	No  City of West Point  10 Inch  Static pressure 63 5 psi  Depends on tap size (\$800 for a 2  Cost is included in tap fee	<u> </u>
	ITIES Water Is a water Water What is What is What is What is What is Can the	erline stubbed to the outlot property line(s)? ease explain where water is accessed is available along the frontage of the property  the junsdiction of the water line? the size of the water main? the normal pressure? the Tap Fee? the 1 1/2 meter fee?	No  City of West Point  10 Inch  Static pressure 63 5 psi  Depends on tap size (\$800 for a 2  Cost is included in tap fee  Yes	<u> </u>

	Sanitary Sewer s sanitary sewer available at the property line(s)?							
-	S samary sewer available at the property line(s)?  What is the size of the sewer line?					<del></del>	<del>-</del>	
				City of West Point				
What is the Junsdiction		T	Wye Stub	<del> </del>	190 48		<u> </u>	
4 Nearest manhole	Lot 5	Rim El	199 5	Inv El Out	189 16	┥		
	Lot 6	Rim El	Stub	Inv El Out	189 76	4		
<b></b>	Lot 7	Rim El	SIUD	Inv El Out	103 10	_i	ļ	
5 Is a grease trap requi				No			1	
6 Are tap fees based or				City			<del></del>	
7 Is the tap to be made		a local plumbe	Γf	\$200 for 6 s	Autor	<del></del>	<del></del>	
8 What is the sewer tap		•		No No	010-61	<del></del> -	<del>-</del>	
Are there any special				<del></del>				
0 Is there a current mor	atorium or a cl	hance for one	in the future?	No			1	
1 is an easement requi	red for sanitary	y sewer?		Yes				
11a Will it be pla	tted?			Yes				
2 If sanitary sewer is no	ot available ca	ın a septic syst	tem be used?	N/A				
12a What type?					•		Í	
TEE THICK TY PE							b	
N/A			<del></del> _		<del></del>		<del>- </del> -	
NA						· · ·	<del> </del>	
N/A								
12b Remarks								
12b Remarks								
12b Remarks								
12b Remarks	e paved over?			N/A				
12b Remarks				N/A N/A				
12b Remarks N/A  13 Can the septic field b				<del></del>				
12b Remarks N/A  13 Can the septic field be 14 Has a percolation tes 14a When?	it been perforn	ned?	is required f	N/A N/A				
12b Remarks N/A  13 Can the septic field b	it been perforn	ned?	is required f	N/A N/A				
12b Remarks  N/A  13 Can the septic field be 14 Has a percolation tes 14a When?  14b What were	it been perforn	ned?	is required f	N/A N/A				
12b Remarks  N/A  13 Can the septic field be 14 Has a percolation tes 14a When?  14b What were	it been perforn	ned?	is required f	N/A N/A				
12b Remarks N/A  13 Can the septic field b 14 Has a percolation tes 14a When? 14b What were	t been perform	in 30 minutes		N/A N/A or a restaurant		s?		
12b Remarks  NA  13 Can the septic field be 14 Has a percolation tes 14a When? 14b What were  NA  14c If the test d	t been perform	in 30 minutes		N/A N/A or a restaurant		6?		
12b Remarks N/A  13 Can the septic field b 14 Has a percolation tes 14a When? 14b What were	t been perform	in 30 minutes		N/A N/A or a restaurant		5?		
12b Remarks  NA  13 Can the septic field be 14 Has a percolation tes 14a When? 14b What were  NA  14c If the test d	t been perform	in 30 minutes		N/A N/A or a restaurant		5?		
12b Remarks  NA  13 Can the septic field be 14 Has a percolation tes 14a When? 14b What were  NA  14c If the test d	the results? (1	in 30 minutes	ements what	N/A or a restaurant are the alterna	tive solution		ured	
12b Remarks  NA  13 Can the septic field be 14 Has a percolation tes 14a When? 14b What were  NA  14c If the test d	the results? (1	in 30 minutes	ements what	N/A or a restaurant are the alterna	tive solution		ared	
12b Remarks  NA  13 Can the septic field be 14 Has a percolation tes 14a When? 14b What were  NA  14c If the test d	the results? (1	in 30 minutes	ements what	N/A or a restaurant are the alterna	tive solution		red	
12b Remarks  NA  13 Can the septic field be 14 Has a percolation tes 14a When? 14b What were  NA  14c If the test d	the results? (1	in 30 minutes	ements what	n/A  or a restaurant  are the alternation the outlot(s)	tive solution		ried	

tor	m Sewer	l
1	Is storm sewer available or will surface drainage be used?	
١	Storm sewer is available	
١		
[		
2	Has Wal Mart's detention facility been sized to accept the drainage?	Yes
	2a Please state the college	
	The pond and storm sewer system has been design	ned for the build-out of the outparcels
		}
3	Is the Wal Mart detention pond included in any of the outlots?	No
4	Has the storm sewer line been stubbed to the outlot(s)?	Yes
5	Who has jurisdiction of the storm sewer?	Private
6	What is the size of the storm sewer?	.24
7	What is the depth?	4 1 feet
8	What is the tap fee?	N/A
9	Are catch basins required?	No
0	Is an easement required for storm sewer?	No
	**Note Purchaser will have to comply fully with any federal permits or other authorizations or approvals or other requiremental of erosion or sediment discharges from construction Water Act, 33 U S C - 1251 et sequand the Storm Water Ge Construction Activities (collectively the *Storm Water Req	rements relating to storm water discharges or on projects including but not limited to the Cle neral Permit for Discharges associated with
	permits or other authorizations or approvals or other requiremental of erosion or sediment discharges from constructivater Act, 33 U S C - 1251 et sequend the Storm Water Ge	rements relating to storm water discharges or on projects including but not limited to the Cle neral Permit for Discharges associated with ulrements) including without limitation prepara word negatively impacting any erosion or
	permits or other authorizations or approvals or other requiremental of erosion or sediment discharges from constructivater Act, 33 U S C - 1251 et seq and the Storm Water Ge Construction Activities (collectively the "Storm Water Req a Storm Water Pollution Prevention Plan (if applicable) to	rements relating to storm water discharges or on projects including but not limited to the Cle neral Permit for Discharges associated with ulrements) including without limitation prepara word negatively impacting any erosion or
1	permits or other authorizations or approvals or other requ- control of erosion or sediment discharges from constructi Water Act, 33 U S C - 1251 et seq and the Storm Water Ge Construction Activities (collectively the "Storm Water Req a Storm Water Pollution Prevention Plan (if applicable) to sediment controls during earth disturbing activities if any	rements relating to storm water discharges or on projects including but not limited to the Cle neral Permit for Discharges associated with ulrements) including without limitation prepara word negatively impacting any erosion or
	permits or other authorizations or approvals or other requirements of erosion or sediment discharges from constructivater Act, 33 U S C - 1251 et seq and the Storm Water Ge Construction Activities (collectively the "Storm Water Req a Storm Water Pollution Prevention Plan (if applicable) to sediment controls during earth disturbing activities if any Electric	rements relating to storm water discharges or on projects including but not limited to the Cle neral Permit for Discharges associated with ulrements) including without limitation prepara word negatively impacting any erosion or
2	permits or other authorizations or approvals or other requirements of erosion or sediment discharges from constructive Water Act, 33 U S C - 1251 et seq and the Storm Water Ge Construction Activities (collectively the "Storm Water Req a Storm Water Pollution Prevention Plan (if applicable) to sediment controls during earth disturbing activities if any Electric  What is the location of the electric  Is it overhead or underground?	rements relating to storm water discharges or on projects including but not limited to the Cleneral Permit for Discharges associated with ulrements ) including without limitation preparavoid negatively impacting any erosion or East side of Hwy 45 and South side of Airport
2	permits or other authorizations or approvals or other requirements of erosion or sediment discharges from constructive Water Act, 33 U S C - 1251 et seq and the Storm Water Ge Construction Activities (collectively the "Storm Water Requirements as a Storm Water Pollution Prevention Plan (if applicable) to a sediment controls during earth disturbing activities if any Electric  What is the location of the electric is it overhead or underground?  What is the voltage?	rements relating to storm water discharges or on projects including but not limited to the Cleneral Permit for Discharges associated with ulrements ) including without limitation preparavoid negatively impacting any erosion or East side of Hwy 45 and South side of Airport
2 3 4	permits or other authorizations or approvals or other requirements of erosion or sediment discharges from constructive Water Act, 33 U.S.C1251 et seq. and the Storm Water Ge Construction Activities (collectively the "Storm Water Requirements as a Storm Water Pollution Prevention Plan (if applicable) to a sediment controls during earth disturbing activities if any Electric  What is the location of the electric list overhead or underground?  What is the voltage?  What is the phase?	rements relating to storm water discharges or on projects including but not limited to the Cleneral Permit for Discharges associated with ulrements ) including without limitation preparation negatively impacting any erosion or East side of Hwy 45 and South side of Airport Overhead
2 3 4 5	permits or other authorizations or approvals or other required control of erosion or sediment discharges from constructive Water Act, 33 U.S.C 1251 et seq. and the Storm Water Ge Construction Activities (collectively the "Storm Water Req. a Storm Water Pollution Prevention Plan (if applicable) to a sediment controls during earth disturbing activities if any Electric  What is the location of the electric is it overhead or underground?  What is the voltage?  What is the phase?  What is the wire?	rements relating to storm water discharges or on projects including but not limited to the Cleneral Permit for Discharges associated with ulrements ) including without limitation preparation negatively impacting any erosion or East side of Hwy 45 and South side of Airport Overhead
2 3 4 5	permits or other authorizations or approvals or other required control of erosion or sediment discharges from constructivater Act, 33 U S C - 1251 et seq and the Storm Water Ge Construction Activities (collectively the "Storm Water Required a Storm Water Pollution Prevention Plan (if applicable) to a sediment controls during earth disturbing activities if any Electric  What is the location of the electric list to everhead or underground?  What is the voltage?  What is the phase?  What is the jurisdiction of the electricity?	rements relating to storm water discharges or on projects including but not limited to the Cle neral Permit for Discharges associated with ulrements ) including without limitation preparavoid negatively impacting any erosion or   East side of Hwy 45 and South side of Airport Overhead  3 phase
2 3 4 5 6	permits or other authorizations or approvals or other required control of erosion or sediment discharges from constructive Water Act, 33 U.S.C 1251 et seq. and the Storm Water Ge Construction Activities (collectively the "Storm Water Req. a Storm Water Pollution Prevention Plan (if applicable) to a sediment controls during earth disturbing activities if any Electric  What is the location of the electric is it overhead or underground?  What is the voltage?  What is the phase?  What is the wire?	rements relating to storm water discharges or on projects including but not limited to the Cleneral Permit for Discharges associated with ulrements ) including without limitation preparation negatively impacting any erosion or East side of Hwy 45 and South side of Airport Overhead  3 phase
2 3 4 5 6	permits or other authorizations or approvals or other required control of erosion or sediment discharges from constructivater Act, 33 U S C - 1251 et seq and the Storm Water Ge Construction Activities (collectively the "Storm Water Req a Storm Water Pollution Prevention Plan (if applicable) to a sediment controls during earth disturbing activities if any Electric  What is the location of the electric is it overhead or underground?  What is the voltage?  What is the phase?  What is the jurisdiction of the electricity?  Is underground service required?	rements relating to storm water discharges or on projects including but not limited to the Cleneral Permit for Discharges associated with ulrements ) including without limitation preparation negatively impacting any erosion or East side of Hwy 45 and South side of Airport Overhead  3 phase
2 3 4 5 6	permits or other authorizations or approvals or other required control of erosion or sediment discharges from constructivater Act, 33 U S C - 1251 et seq and the Storm Water Ge Construction Activities (collectively the "Storm Water Req a Storm Water Pollution Prevention Plan (if applicable) to a sediment controls during earth disturbing activities if any Electric  What is the location of the electric is it overhead or underground?  What is the voltage?  What is the phase?  What is the jurisdiction of the electricity?  Is underground service required?  7a If yes will the power company bring conduit and wire	rements relating to storm water discharges or on projects including but not limited to the Cleneral Permit for Discharges associated with ulrements ) including without limitation preparation negatively impacting any erosion or East side of Hwy 45 and South side of Airport Overhead  3 phase
2 3 4 5	permits or other authorizations or approvals or other required control of erosion or sediment discharges from constructivater Act, 33 U S C - 1251 et seq and the Storm Water Ge Construction Activities (collectively the "Storm Water Req a Storm Water Pollution Prevention Plan (if applicable) to a sediment controls during earth disturbing activities if any Electric  What is the location of the electric is it overhead or underground?  What is the voltage?  What is the phase?  What is the jurisdiction of the electricity?  Is underground service required?  7a If yes will the power company bring conduit and wire to the transformer and/or building?	rements relating to storm water discharges or on projects including but not limited to the Cleneral Permit for Discharges associated with ulrements ) including without limitation preparation negatively impacting any erosion or East side of Hwy 45 and South side of Airport Overhead  3 phase
2 3 4 5	permits or other authorizations or approvals or other required control of erosion or sediment discharges from constructivater Act, 33 U S C - 1251 et seq and the Storm Water Ge Construction Activities (collectively the "Storm Water Req a Storm Water Pollution Prevention Plan (if applicable) to a sediment controls during earth disturbing activities if any Electric  What is the location of the electric is it overhead or underground?  What is the voltage?  What is the phase?  What is the jurisdiction of the electricity?  Is underground service required?  7a If yes will the power company bring conduit and wire to the transformer and/or building?	rements relating to storm water discharges or on projects including but not limited to the Cleneral Permit for Discharges associated with ulrements ) including without limitation preparation negatively impacting any erosion or East side of Hwy 45 and South side of Airport Overhead  3 phase
2 3 4 5 6	permits or other authorizations or approvals or other required control of erosion or sediment discharges from constructivater Act, 33 U.S.C 1251 et seq. and the Storm Water Ge Construction Activities (collectively the "Storm Water Req a Storm Water Pollution Prevention Plan (if applicable) to a sediment controls during earth disturbing activities if any Electric  What is the location of the electric Is it overhead or underground?  What is the voltage?  What is the phase?  What is the jurisdiction of the electricity?  Is underground service required?  7a If yes will the power company bring conduit and wire to the transformer and/or building?	rements relating to storm water discharges or on projects including but not limited to the Cle neral Permit for Discharges associated with ulrements ) including without limitation preparation negatively impacting any erosion or  East side of Hwy 45 and South side of Airport Overhead  3 phase  4 County Electric Power Association  No
2 3 4 5	permits or other authorizations or approvals or other required control of erosion or sediment discharges from constructivater Act, 33 U.S.C1251 et seq. and the Storm Water Ge Construction Activities (collectively the "Storm Water Required a Storm Water Pollution Prevention Plan (if applicable) to a sediment controls during earth disturbing activities if any Electric  What is the location of the electric is it overhead or underground?  What is the voltage?  What is the phase?  What is the jurisdiction of the electricity?  Is underground service required?  7a If yes will the power company bring conduit and wire to the transformer and/or building?  N/A  7b Is there a standard cost per L.F for the utility installation	rements relating to storm water discharges or on projects including but not limited to the Cle neral Permit for Discharges associated with ulrements ) including without limitation preparation negatively impacting any erosion or  East side of Hwy 45 and South side of Airport Overhead  3 phase  4 County Electric Power Association  No
2 3 4 5	permits or other authorizations or approvals or other required control of erosion or sediment discharges from constructivater Act, 33 U.S.C 1251 et seq. and the Storm Water Ge Construction Activities (collectively the "Storm Water Req a Storm Water Pollution Prevention Plan (if applicable) to a sediment controls during earth disturbing activities if any Electric  What is the location of the electric Is it overhead or underground?  What is the voltage?  What is the phase?  What is the jurisdiction of the electricity?  Is underground service required?  7a If yes will the power company bring conduit and wire to the transformer and/or building?	rements relating to storm water discharges or on projects including but not limited to the Cleneral Permit for Discharges associated with ulrements ) including without limitation preparation negatively impacting any erosion or  East side of Hwy 45 and South side of Airport Overhead  3 phase  4 County Electric Power Association  No
2 3 4 5 6	permits or other authorizations or approvals or other required control of erosion or sediment discharges from constructivater Act, 33 U.S.C1251 et seq. and the Storm Water Ge Construction Activities (collectively the "Storm Water Required a Storm Water Pollution Prevention Plan (if applicable) to a sediment controls during earth disturbing activities if any Electric  What is the location of the electric is it overhead or underground?  What is the voltage?  What is the phase?  What is the jurisdiction of the electricity?  Is underground service required?  7a If yes will the power company bring conduit and wire to the transformer and/or building?  N/A  7b Is there a standard cost per L.F for the utility installation	rements relating to storm water discharges or on projects including but not limited to the Cleneral Permit for Discharges associated with ulrements ) including without limitation preparation negatively impacting any erosion or  East side of Hwy 45 and South side of Airport Overhead  3 phase  4 County Electric Power Association  No
2 3 4 5	permits or other authorizations or approvals or other required control of erosion or sediment discharges from constructivater Act, 33 U.S.C1251 et seq. and the Storm Water Ge Construction Activities (collectively the "Storm Water Required a Storm Water Pollution Prevention Plan (if applicable) to a sediment controls during earth disturbing activities if any Electric  What is the location of the electric list overhead or underground?  What is the voltage?  What is the phase?  What is the jurisdiction of the electricity?  Is underground service required?  7a If yes will the power company bring conduit and wire to the transformer and/or building?  NIA  7b Is there a standard cost per L.F for the utility installation 7c Transformer location	rements relating to storm water discharges or on projects including but not limited to the Cleneral Permit for Discharges associated with ulrements ) including without limitation preparation negatively impacting any erosion or  East side of Hwy 45 and South side of Airport Overhead  3 phase  4 County Electric Power Association  No  Coordinate with Electric Company
2 3 4 5	permits or other authorizations or approvals or other required control of erosion or sediment discharges from constructivater Act, 33 U.S.C1251 et seq. and the Storm Water Ge Construction Activities (collectively the "Storm Water Required a Storm Water Pollution Prevention Plan (if applicable) to a sediment controls during earth disturbing activities if any Electric  What is the location of the electric is it overhead or underground?  What is the voltage?  What is the phase?  What is the jurisdiction of the electricity?  Is underground service required?  7a If yes will the power company bring conduit and wire to the transformer and/or building?  N/A  7b Is there a standard cost per L.F for the utility installation	rements relating to storm water discharges or on projects including but not limited to the Cleneral Permit for Discharges associated with ulrements ) including without limitation preparation negatively impacting any erosion or  East side of Hwy 45 and South side of Airport Overhead  3 phase  4 County Electric Power Association  No  Coordinate with Electric Company

7d Can the outlots be serviced with either a pole mouse or pad mounted transformer?	nted
Is the primary service connected to the existing transformer	Select One
8a Is there any service charges or connection fees?	Yes
8b What is the cost?	\$25 meter set fee
3 is an additional utility easement required for electric service to the outlot	(s)? No
Gas	
What is the location of the gas line?	West side of Hwy 45 and north side of Airport F
2 What is the maximum amount available?	Not known
3 What is the jurisdiction of the gas line?	Atmos Energy Corp
What type of commitment will the gas company give?	
T VIII IS TYPE OF COMMINGUICATE WAR THE GOS COMPANY GIVE	Not known
5 Will the gas company bring the line to the building?	Yes
5a What is the estimated cost to do so?	Depends on required length of gas line
5b What is the size of the gas line?	2*
5c What is the pressure of the gas line?	Not known
5d What is the BTU/CF rating?	Not known
5e What is the specific gravity?	Not known
5f Is a meter fee required?	No
6 Is an easement required for gas?	<u>No</u>
Telephone	
1 What is the location of the telephone line?	East side of Hwy 45 and South side of Airport
2 Is under ground service required?	No
3 Who is responsible for bringing telephone lines to the build Owner responsible for installing conduit and telephone	ing? e company will install cables
FEES  1 Are there any unusually expensive fees or assessments relating to the future development of this property? If so pl	lease No
describe in detail and attach a schedule if available	
2 Explain //A	
BUILDING CODES	
Page	439


C	ivil does not have that information	
L	1a What is the date they were adopted	
w	hat is the building permit fee schedule?	
	rvil does not have that information	
L. Ar	re the parcels located in a fire zone or district?	No
	re there any special fire department requirements in addition standard plans?	No
<u>s</u>	ITE / LANDSCAPING	
ls	there a landscaping ordinances in place?	Yes
	1a What is the ordinance number	13 2 3
	1b What is the date it was adopted?	1/1/2000
2 W	/hat type of solid waste disposal is permitted?	
	2a Compaction	Select Yes/No
	2b Bulk pick up	Select Yes/No
	2c Front loader	Select Yes/No
	2d Side loader	Select Yes/No
	2e Rear loader	Select Yes/No
	2f Who are the service providers of solid waste?	
	N/A **Wal Mart requires minimum of concrete block scr	eening for compactors and dumpsters
3 1s	s this requirement adequate for the jurisdiction?	Yes
4 19	s a drain required in the trash area?	Select Yes/No
5 A	are hot and cold water hose bibs required in the trash area?	Select Yes/No
_	SOILS / ENVIRONMENTAL	
1 w	(iii the outfol) cass property be rough graded and the util (as brought to the properly line?	Yes
2 <i>F</i>	Are they compacted to Wal Mart's specs?	Yes

	hase 1 Environmental report indicate contamination?	No	_
	Report prepared by	Теттасоп	
3b	Dated	10/19/2006	
is any po	ortion of this property in a flood plain or wetland area?	Yes	
	Please explain. (This should be noted clearly on the		
	The outlots are located within the 100 year floodp. 5 6 and 7 is 203 50	ain. The minimum finish floor elevation f	of Lais
TRAFFI	<u>c</u>		
What is t	the average daily traffic of the roads that connect to ou	r site?	
249 on A	Aurport Road and 15 436 on Hwy 45		
Mihat en t	the volume of traffic per day on the roads that connect	to our pits?	
VVIII IS I	the volume of traine per day on the roads that comment	to our size:	
L			
What are	the traffic counts per year on the roads that connect	o our site?	
L	<del></del>	<del></del>	
subjectinsure Civil Cor	arpose of these Fact Sheets" are to provi the property It shall be the prospective buy that the property is capable of meeting the insultant. Please add anything that you can think of that these parcels	er s obligation to perform due dilig e intended use	jence to
subjectinsure Civil Condevelop	t property It shall be the prospective buy that the property is capable of meeting th	ers obligation to perform due dilig e intended use i would effect the title to the parcels or the ab	jence to
subjectinsure Civil Condevelop	t property It shall be the prospective buy that the property is capable of meeting the insultant. Please add anything that you can think of that these parcels	ers obligation to perform due dilig e intended use i would effect the title to the parcels or the ab	jence to
subjectinsure Civil Condevelop	t property It shall be the prospective buy that the property is capable of meeting the insultant. Please add anything that you can think of that these parcels	ers obligation to perform due dilig e intended use i would effect the title to the parcels or the ab	jence to
subjectinsure Civil Condevelop	t property It shall be the prospective buy that the property is capable of meeting the insultant. Please add anything that you can think of that these parcels	ers obligation to perform due dilig e intended use i would effect the title to the parcels or the ab	jence to
subjectinsure Civil Condevelop	t property It shall be the prospective buy that the property is capable of meeting the insultant. Please add anything that you can think of that these parcels	ers obligation to perform due dilig e intended use i would effect the title to the parcels or the ab	jence to
subjectinsure Civil Condevelop	t property It shall be the prospective buy that the property is capable of meeting the insultant. Please add anything that you can think of that these parcels	ers obligation to perform due dilig e intended use i would effect the title to the parcels or the ab	jence to
subjectinsure Civil Condevelop	t property It shall be the prospective buy that the property is capable of meeting the insultant. Please add anything that you can think of that these parcels	ers obligation to perform due dilig e intended use i would effect the title to the parcels or the ab	jence to
subjectinsure Civil Condevelop	t property It shall be the prospective buy that the property is capable of meeting the insultant. Please add anything that you can think of that these parcels	ers obligation to perform due dilig e intended use i would effect the title to the parcels or the ab	jence to
subjectinsure Civil Condevelop	that the property is capable of meeting the that the property is capable of meeting the insultant. Please add anything that you can think of that these parcels  MAKE ANY ADDITIONAL NOTES THAT ARE IMPORTANT ARE IMPORTANT ARE IMPORTANT ARE IMPORTANT ARE IMPORTANT ARE IMPORTANT ARE IMPORTANT ARE IMPORTANT ARE IMPORTANT ARE IMPORTANT ARE IMPORTANT ARE IMPORTANT ARE IMPORTANT ARE IMPORTANT ARE IMPORTANT ARE IMPORTANT ARE IMPORTANT ARE IMPORTANT ARE IMPORTANT ARE IMPORTANT ARE IMPORTANT ARE IMPORTANT ARE IMPORTANT ARE IMPORTANT ARE IMPORTANT ARE IMPORTANT ARE IMPORTANT ARE IMPORTANT ARE IMPORTANT ARE IMPORTANT ARE IMPORTANT ARE IMPORTANT ARE IMPORTANT ARE IMPORTANT ARE IMPORTANT ARE IMPORTANT ARE IMPORTANT ARE IMPORTANT ARE IMPORTANT ARE IMPORTANT ARE IMPORTANT ARE IMPORTANT ARE IMPORTANT ARE IMPORTANT ARE IMPORTANT ARE IMPORTANT ARE IMPORTANT ARE IMPORTANT ARE IMPORTANT ARE IMPORTANT ARE IMPORTANT ARE IMPORTANT ARE IMPORTANT ARE IMPORTANT ARE IMPORTANT ARE IMPORTANT ARE IMPORTANT ARE IMPORTANT ARE IMPORTANT ARE IMPORTANT ARE IMPORTANT ARE IMPORTANT ARE IMPORTANT ARE IMPORTANT ARE IMPORTANT ARE IMPORTANT ARE IMPORTANT ARE IMPORTANT ARE IMPORTANT ARE IMPORTANT ARE IMPORTANT ARE IMPORTANT ARE IMPORTANT ARE IMPORTANT ARE IMPORTANT ARE IMPORTANT ARE IMPORTANT ARE IMPORTANT ARE IMPORTANT ARE IMPORTANT ARE IMPORTANT ARE IMPORTANT ARE IMPORTANT ARE IMPORTANT ARE IMPORTANT ARE IMPORTANT ARE IMPORTANT ARE IMPORTANT ARE IMPORTANT ARE IMPORTANT ARE IMPORTANT ARE IMPORTANT ARE IMPORTANT ARE IMPORTANT ARE IMPORTANT ARE IMPORTANT ARE IMPORTANT ARE IMPORTANT ARE IMPORTANT ARE IMPORTANT ARE IMPORTANT ARE IMPORTANT ARE IMPORTANT ARE IMPORTANT ARE IMPORTANT ARE IMPORTANT ARE IMPORTANT ARE IMPORTANT ARE IMPORTANT ARE IMPORTANT ARE IMPORTANT ARE IMPORTANT ARE IMPORTANT ARE IMPORTANT ARE IMPORTANT ARE IMPORTANT ARE IMPORTANT ARE IMPORTANT ARE IMPORTANT ARE IMPORTANT ARE IMPORTANT ARE IMPORTANT ARE IMPORTANT ARE IMPORTANT ARE IMPORTANT ARE IMPORTANT ARE IMPORTANT ARE IMPORTANT ARE IMPORTANT ARE IMPORTANT ARE IMPORTANT ARE IMPORTANT ARE IM	ers obligation to perform due dilig e intended use i would effect the title to the parcels or the ab	jence to
Civil Cordevelop PLEASE	that the property is capable of meeting the neutral Please add anything that you can think of that these parcels  MAKE ANY ADDITIONAL NOTES THAT ARE IMPORTANTED THAT ARE IMPORTANTED THAT ARE IMPORTANTED THAT ARE IMPORTANTED THAT ARE IMPORTANTED THAT ARE IMPORTANTED THAT ARE IMPORTANTED THAT ARE IMPORTANTED THAT ARE IMPORTANTED THAT ARE IMPORTANTED THAT ARE IMPORTANTED THAT ARE IMPORTANTED THAT ARE IMPORTANTED THAT ARE IMPORTANTED THAT ARE IMPORTANTED THAT ARE IMPORTANTED THAT ARE IMPORTANTED THAT ARE IMPORTANTED THAT ARE IMPORTANTED THAT ARE IMPORTANTED THAT ARE IMPORTANTED THAT ARE IMPORTANTED THAT ARE IMPORTANTED THAT ARE IMPORTANTED THAT ARE IMPORTANTED THAT ARE IMPORTANTED THAT ARE IMPORTANTED THAT ARE IMPORTANTED THAT ARE IMPORTANTED THAT ARE IMPORTANTED THAT ARE IMPORTANTED THAT ARE IMPORTANTED THAT ARE IMPORTANTED THAT ARE IMPORTANTED THAT ARE IMPORTANTED THAT ARE IMPORTANTED THAT ARE IMPORTANTED THAT ARE IMPORTANTED THAT ARE IMPORTANTED THAT ARE IMPORTANTED THAT ARE IMPORTANTED THAT ARE IMPORTANTED THAT ARE IMPORTANTED THAT ARE IMPORTANTED THAT ARE IMPORTANTED THAT ARE IMPORTANTED THAT ARE IMPORTANTED THAT ARE IMPORTANTED THAT ARE IMPORTANTED THAT ARE IMPORTANTED THAT ARE IMPORTANTED THAT ARE IMPORTANTED THAT ARE IMPORTANTED THAT ARE IMPORTANTED THAT ARE IMPORTANTED THAT ARE IMPORTANTED THAT ARE IMPORTANTED THAT ARE IMPORTANTED THAT ARE IMPORTANTED THAT ARE IMPORTANTED THAT ARE IMPORTANTED THAT ARE IMPORTANTED THAT ARE IMPORTANTED THAT ARE IMPORTANTED THAT ARE IMPORTANTED THAT ARE IMPORTANTED THAT ARE IMPORTANTED THAT ARE IMPORTANTED THAT ARE IMPORTANTED THAT ARE IMPORTANTED THAT ARE IMPORTANTED THAT ARE IMPORTANTED THAT ARE IMPORTANTED THAT ARE IMPORTANTED THAT ARE IMPORTANTED THAT ARE IMPORTANTED THAT ARE IMPORTANTED THAT ARE IMPORTANTED THAT ARE IMPORTANTED THAT ARE IMPORTANTED THAT ARE IMPORTANTED THAT ARE IMPORTANTED THAT ARE IMPORTANTED THAT ARE IMPORTANTED THAT ARE IMPORTANTED THAT ARE IMPORTANTED THAT ARE IMPORTANTED THAT ARE IMPORTANTED THAT ARE IMPORTANTED THAT ARE IMPORTANTED THAT ARE IMPORTA	ers obligation to perform due dilig e intended use I would effect the title to the parcels or the ab ORTANT TO THIS PROJECT IN THE BOX	jence to
Civil Cordevelop PLEASE	that the property is capable of meeting the that the property is capable of meeting the insultant. Please add anything that you can think of that these parcels  MAKE ANY ADDITIONAL NOTES THAT ARE IMPORTANT ARE IMPORTANT ARE IMPORTANT ARE IMPORTANT ARE IMPORTANT ARE IMPORTANT ARE IMPORTANT ARE IMPORTANT ARE IMPORTANT ARE IMPORTANT ARE IMPORTANT ARE IMPORTANT ARE IMPORTANT ARE IMPORTANT ARE IMPORTANT ARE IMPORTANT ARE IMPORTANT ARE IMPORTANT ARE IMPORTANT ARE IMPORTANT ARE IMPORTANT ARE IMPORTANT ARE IMPORTANT ARE IMPORTANT ARE IMPORTANT ARE IMPORTANT ARE IMPORTANT ARE IMPORTANT ARE IMPORTANT ARE IMPORTANT ARE IMPORTANT ARE IMPORTANT ARE IMPORTANT ARE IMPORTANT ARE IMPORTANT ARE IMPORTANT ARE IMPORTANT ARE IMPORTANT ARE IMPORTANT ARE IMPORTANT ARE IMPORTANT ARE IMPORTANT ARE IMPORTANT ARE IMPORTANT ARE IMPORTANT ARE IMPORTANT ARE IMPORTANT ARE IMPORTANT ARE IMPORTANT ARE IMPORTANT ARE IMPORTANT ARE IMPORTANT ARE IMPORTANT ARE IMPORTANT ARE IMPORTANT ARE IMPORTANT ARE IMPORTANT ARE IMPORTANT ARE IMPORTANT ARE IMPORTANT ARE IMPORTANT ARE IMPORTANT ARE IMPORTANT ARE IMPORTANT ARE IMPORTANT ARE IMPORTANT ARE IMPORTANT ARE IMPORTANT ARE IMPORTANT ARE IMPORTANT ARE IMPORTANT ARE IMPORTANT ARE IMPORTANT ARE IMPORTANT ARE IMPORTANT ARE IMPORTANT ARE IMPORTANT ARE IMPORTANT ARE IMPORTANT ARE IMPORTANT ARE IMPORTANT ARE IMPORTANT ARE IMPORTANT ARE IMPORTANT ARE IMPORTANT ARE IMPORTANT ARE IMPORTANT ARE IMPORTANT ARE IMPORTANT ARE IMPORTANT ARE IMPORTANT ARE IMPORTANT ARE IMPORTANT ARE IMPORTANT ARE IMPORTANT ARE IMPORTANT ARE IMPORTANT ARE IMPORTANT ARE IMPORTANT ARE IMPORTANT ARE IMPORTANT ARE IMPORTANT ARE IMPORTANT ARE IMPORTANT ARE IMPORTANT ARE IMPORTANT ARE IMPORTANT ARE IMPORTANT ARE IMPORTANT ARE IMPORTANT ARE IMPORTANT ARE IMPORTANT ARE IMPORTANT ARE IMPORTANT ARE IMPORTANT ARE IMPORTANT ARE IMPORTANT ARE IMPORTANT ARE IMPORTANT ARE IMPORTANT ARE IMPORTANT ARE IMPORTANT ARE IMPORTANT ARE IMPORTANT ARE IMPORTANT ARE IMPORTANT ARE IMPORTANT ARE IMPORTANT ARE IMPORTANT ARE IMPORTANT ARE IMPORTANT ARE IMPORTANT ARE IM	ers obligation to perform due dilig e intended use I would effect the title to the parcels or the ab ORTANT TO THIS PROJECT IN THE BOX	jence to
Civil Cordevelop PLEASE	that the property is capable of meeting the nauthent Please add anything that you can think of that these parcels  MAKE ANY ADDITIONAL NOTES THAT ARE IMPORTANT ARE IMPORTANT ARE IMPORTANT ARE IMPORTANT ARE IMPORTANT ARE IMPORTANT ARE IMPORTANT ARE IMPORTANT ARE IMPORTANT ARE IMPORTANT ARE IMPORTANT ARE IMPORTANT ARE IMPORTANT ARE IMPORTANT ARE IMPORTANT ARE IMPORTANT ARE IMPORTANT ARE IMPORTANT ARE IMPORTANT ARE IMPORTANT ARE IMPORTANT ARE IMPORTANT ARE IMPORTANT ARE IMPORTANT ARE IMPORTANT ARE IMPORTANT ARE IMPORTANT ARE IMPORTANT ARE IMPORTANT ARE IMPORTANT ARE IMPORTANT ARE IMPORTANT ARE IMPORTANT ARE IMPORTANT ARE IMPORTANT ARE IMPORTANT ARE IMPORTANT ARE IMPORTANT ARE IMPORTANT ARE IMPORTANT ARE IMPORTANT ARE IMPORTANT ARE IMPORTANT ARE IMPORTANT ARE IMPORTANT ARE IMPORTANT ARE IMPORTANT ARE IMPORTANT ARE IMPORTANT ARE IMPORTANT ARE IMPORTANT ARE IMPORTANT ARE IMPORTANT ARE IMPORTANT ARE IMPORTANT ARE IMPORTANT ARE IMPORTANT ARE IMPORTANT ARE IMPORTANT ARE IMPORTANT ARE IMPORTANT ARE IMPORTANT ARE IMPORTANT ARE IMPORTANT ARE IMPORTANT ARE IMPORTANT ARE IMPORTANT ARE IMPORTANT ARE IMPORTANT ARE IMPORTANT ARE IMPORTANT ARE IMPORTANT ARE IMPORTANT ARE IMPORTANT ARE IMPORTANT ARE IMPORTANT ARE IMPORTANT ARE IMPORTANT ARE IMPORTANT ARE IMPORTANT ARE IMPORTANT ARE IMPORTANT ARE IMPORTANT ARE IMPORTANT ARE IMPORTANT ARE IMPORTANT ARE IMPORTANT ARE IMPORTANT ARE IMPORTANT ARE IMPORTANT ARE IMPORTANT ARE IMPORTANT ARE IMPORTANT ARE IMPORTANT ARE IMPORTANT ARE IMPORTANT ARE IMPORTANT ARE IMPORTANT ARE IMPORTANT ARE IMPORTANT ARE IMPORTANT ARE IMPORTANT ARE IMPORTANT ARE IMPORTANT ARE IMPORTANT ARE IMPORTANT ARE IMPORTANT ARE IMPORTANT ARE IMPORTANT ARE IMPORTANT ARE IMPORTANT ARE IMPORTANT ARE IMPORTANT ARE IMPORTANT ARE IMPORTANT ARE IMPORTANT ARE IMPORTANT ARE IMPORTANT ARE IMPORTANT ARE IMPORTANT ARE IMPORTANT ARE IMPORTANT ARE IMPORTANT ARE IMPORTANT ARE IMPORTANT ARE IMPORTANT ARE IMPORTANT ARE IMPORTANT ARE IMPORTANT ARE IMPORTANT ARE IMPORTANT ARE IMPORTANT ARE IMPORTANT ARE IMPORTANT ARE IMPORTANT ARE IMPORT	ers obligation to perform due dilig e intended use I would effect the title to the parcels or the ab ORTANT TO THIS PROJECT IN THE BOX	jence to
Civil Cordevelop PLEASE	that the property is capable of meeting the nauthent Please add anything that you can think of that these parcels  MAKE ANY ADDITIONAL NOTES THAT ARE IMPORTANT ARE IMPORTANT ARE IMPORTANT ARE IMPORTANT ARE IMPORTANT ARE IMPORTANT ARE IMPORTANT ARE IMPORTANT ARE IMPORTANT ARE IMPORTANT ARE IMPORTANT ARE IMPORTANT ARE IMPORTANT ARE IMPORTANT ARE IMPORTANT ARE IMPORTANT ARE IMPORTANT ARE IMPORTANT ARE IMPORTANT ARE IMPORTANT ARE IMPORTANT ARE IMPORTANT ARE IMPORTANT ARE IMPORTANT ARE IMPORTANT ARE IMPORTANT ARE IMPORTANT ARE IMPORTANT ARE IMPORTANT ARE IMPORTANT ARE IMPORTANT ARE IMPORTANT ARE IMPORTANT ARE IMPORTANT ARE IMPORTANT ARE IMPORTANT ARE IMPORTANT ARE IMPORTANT ARE IMPORTANT ARE IMPORTANT ARE IMPORTANT ARE IMPORTANT ARE IMPORTANT ARE IMPORTANT ARE IMPORTANT ARE IMPORTANT ARE IMPORTANT ARE IMPORTANT ARE IMPORTANT ARE IMPORTANT ARE IMPORTANT ARE IMPORTANT ARE IMPORTANT ARE IMPORTANT ARE IMPORTANT ARE IMPORTANT ARE IMPORTANT ARE IMPORTANT ARE IMPORTANT ARE IMPORTANT ARE IMPORTANT ARE IMPORTANT ARE IMPORTANT ARE IMPORTANT ARE IMPORTANT ARE IMPORTANT ARE IMPORTANT ARE IMPORTANT ARE IMPORTANT ARE IMPORTANT ARE IMPORTANT ARE IMPORTANT ARE IMPORTANT ARE IMPORTANT ARE IMPORTANT ARE IMPORTANT ARE IMPORTANT ARE IMPORTANT ARE IMPORTANT ARE IMPORTANT ARE IMPORTANT ARE IMPORTANT ARE IMPORTANT ARE IMPORTANT ARE IMPORTANT ARE IMPORTANT ARE IMPORTANT ARE IMPORTANT ARE IMPORTANT ARE IMPORTANT ARE IMPORTANT ARE IMPORTANT ARE IMPORTANT ARE IMPORTANT ARE IMPORTANT ARE IMPORTANT ARE IMPORTANT ARE IMPORTANT ARE IMPORTANT ARE IMPORTANT ARE IMPORTANT ARE IMPORTANT ARE IMPORTANT ARE IMPORTANT ARE IMPORTANT ARE IMPORTANT ARE IMPORTANT ARE IMPORTANT ARE IMPORTANT ARE IMPORTANT ARE IMPORTANT ARE IMPORTANT ARE IMPORTANT ARE IMPORTANT ARE IMPORTANT ARE IMPORTANT ARE IMPORTANT ARE IMPORTANT ARE IMPORTANT ARE IMPORTANT ARE IMPORTANT ARE IMPORTANT ARE IMPORTANT ARE IMPORTANT ARE IMPORTANT ARE IMPORTANT ARE IMPORTANT ARE IMPORTANT ARE IMPORTANT ARE IMPORTANT ARE IMPORTANT ARE IMPORTANT ARE IMPORTANT ARE IMPORTANT ARE IMPORTANT ARE IMPORT	ers obligation to perform due dilig e intended use I would effect the title to the parcels or the ab ORTANT TO THIS PROJECT IN THE BOX	jence to
Civil Cordevelop PLEASE	that the property is capable of meeting the nauthent Please add anything that you can think of that these parcels  MAKE ANY ADDITIONAL NOTES THAT ARE IMPORTANT ARE IMPORTANT ARE IMPORTANT ARE IMPORTANT ARE IMPORTANT ARE IMPORTANT ARE IMPORTANT ARE IMPORTANT ARE IMPORTANT ARE IMPORTANT ARE IMPORTANT ARE IMPORTANT ARE IMPORTANT ARE IMPORTANT ARE IMPORTANT ARE IMPORTANT ARE IMPORTANT ARE IMPORTANT ARE IMPORTANT ARE IMPORTANT ARE IMPORTANT ARE IMPORTANT ARE IMPORTANT ARE IMPORTANT ARE IMPORTANT ARE IMPORTANT ARE IMPORTANT ARE IMPORTANT ARE IMPORTANT ARE IMPORTANT ARE IMPORTANT ARE IMPORTANT ARE IMPORTANT ARE IMPORTANT ARE IMPORTANT ARE IMPORTANT ARE IMPORTANT ARE IMPORTANT ARE IMPORTANT ARE IMPORTANT ARE IMPORTANT ARE IMPORTANT ARE IMPORTANT ARE IMPORTANT ARE IMPORTANT ARE IMPORTANT ARE IMPORTANT ARE IMPORTANT ARE IMPORTANT ARE IMPORTANT ARE IMPORTANT ARE IMPORTANT ARE IMPORTANT ARE IMPORTANT ARE IMPORTANT ARE IMPORTANT ARE IMPORTANT ARE IMPORTANT ARE IMPORTANT ARE IMPORTANT ARE IMPORTANT ARE IMPORTANT ARE IMPORTANT ARE IMPORTANT ARE IMPORTANT ARE IMPORTANT ARE IMPORTANT ARE IMPORTANT ARE IMPORTANT ARE IMPORTANT ARE IMPORTANT ARE IMPORTANT ARE IMPORTANT ARE IMPORTANT ARE IMPORTANT ARE IMPORTANT ARE IMPORTANT ARE IMPORTANT ARE IMPORTANT ARE IMPORTANT ARE IMPORTANT ARE IMPORTANT ARE IMPORTANT ARE IMPORTANT ARE IMPORTANT ARE IMPORTANT ARE IMPORTANT ARE IMPORTANT ARE IMPORTANT ARE IMPORTANT ARE IMPORTANT ARE IMPORTANT ARE IMPORTANT ARE IMPORTANT ARE IMPORTANT ARE IMPORTANT ARE IMPORTANT ARE IMPORTANT ARE IMPORTANT ARE IMPORTANT ARE IMPORTANT ARE IMPORTANT ARE IMPORTANT ARE IMPORTANT ARE IMPORTANT ARE IMPORTANT ARE IMPORTANT ARE IMPORTANT ARE IMPORTANT ARE IMPORTANT ARE IMPORTANT ARE IMPORTANT ARE IMPORTANT ARE IMPORTANT ARE IMPORTANT ARE IMPORTANT ARE IMPORTANT ARE IMPORTANT ARE IMPORTANT ARE IMPORTANT ARE IMPORTANT ARE IMPORTANT ARE IMPORTANT ARE IMPORTANT ARE IMPORTANT ARE IMPORTANT ARE IMPORTANT ARE IMPORTANT ARE IMPORTANT ARE IMPORTANT ARE IMPORTANT ARE IMPORTANT ARE IMPORTANT ARE IMPORTANT ARE IMPORTANT ARE IMPORT	ers obligation to perform due dilig e intended use I would effect the title to the parcels or the ab ORTANT TO THIS PROJECT IN THE BOX	jence to
Civil Cordevelop PLEASE	that the property is capable of meeting the suitant. Please add anything that you can think of that these parcels  MAKE ANY ADDITIONAL NOTES THAT ARE IMPORTANT ARE IMPORTANT ARE IMPORTANT ARE IMPORTANT ARE IMPORTANT ARE IMPORTANT ARE IMPORTANT ARE IMPORTANT ARE IMPORTANT ARE IMPORTANT ARE IMPORTANT ARE IMPORTANT ARE IMPORTANT ARE IMPORTANT ARE IMPORTANT ARE IMPORTANT ARE IMPORTANT ARE IMPORTANT ARE IMPORTANT ARE IMPORTANT ARE IMPORTANT ARE IMPORTANT ARE IMPORTANT ARE IMPORTANT ARE IMPORTANT ARE IMPORTANT ARE IMPORTANT ARE IMPORTANT ARE IMPORTANT ARE IMPORTANT ARE IMPORTANT ARE IMPORTANT ARE IMPORTANT ARE IMPORTANT ARE IMPORTANT ARE IMPORTANT ARE IMPORTANT ARE IMPORTANT ARE IMPORTANT ARE IMPORTANT ARE IMPORTANT ARE IMPORTANT ARE IMPORTANT ARE IMPORTANT ARE IMPORTANT ARE IMPORTANT ARE IMPORTANT ARE IMPORTANT ARE IMPORTANT ARE IMPORTANT ARE IMPORTANT ARE IMPORTANT ARE IMPORTANT ARE IMPORTANT ARE IMPORTANT ARE IMPORTANT ARE IMPORTANT ARE IMPORTANT ARE IMPORTANT ARE IMPORTANT ARE IMPORTANT ARE IMPORTANT ARE IMPORTANT ARE IMPORTANT ARE IMPORTANT ARE IMPORTANT ARE IMPORTANT ARE IMPORTANT ARE IMPORTANT ARE IMPORTANT ARE IMPORTANT ARE IMPORTANT ARE IMPORTANT ARE IMPORTANT ARE IMPORTANT ARE IMPORTANT ARE IMPORTANT ARE IMPORTANT ARE IMPORTANT ARE IMPORTANT ARE IMPORTANT ARE IMPORTANT ARE IMPORTANT ARE IMPORTANT ARE IMPORTANT ARE IMPORTANT ARE IMPORTANT ARE IMPORTANT ARE IMPORTANT ARE IMPORTANT ARE IMPORTANT ARE IMPORTANT ARE IMPORTANT ARE IMPORTANT ARE IMPORTANT ARE IMPORTANT ARE IMPORTANT ARE IMPORTANT ARE IMPORTANT ARE IMPORTANT ARE IMPORTANT ARE IMPORTANT ARE IMPORTANT ARE IMPORTANT ARE IMPORTANT ARE IMPORTANT ARE IMPORTANT ARE IMPORTANT ARE IMPORTANT ARE IMPORTANT ARE IMPORTANT ARE IMPORTANT ARE IMPORTANT ARE IMPORTANT ARE IMPORTANT ARE IMPORTANT ARE IMPORTANT ARE IMPORTANT ARE IMPORTANT ARE IMPORTANT ARE IMPORTANT ARE IMPORTANT ARE IMPORTANT ARE IMPORTANT ARE IMPORTANT ARE IMPORTANT ARE IMPORTANT ARE IMPORTANT ARE IMPORTANT ARE IMPORTANT ARE IMPORTANT ARE IMPORTANT ARE IMPORTANT ARE IMPORTANT ARE IMPORTANT ARE IMPORT	e intended use  would effect the title to the parcels or the about TO THIS PROJECT IN THE BOX I	jence to
Civil Cordevelop PLEASE	that the property is capable of meeting the nauthent Please add anything that you can think of that these parcels  MAKE ANY ADDITIONAL NOTES THAT ARE IMPORTANT ARE IMPORTANT ARE IMPORTANT ARE IMPORTANT ARE IMPORTANT ARE IMPORTANT ARE IMPORTANT ARE IMPORTANT ARE IMPORTANT ARE IMPORTANT ARE IMPORTANT ARE IMPORTANT ARE IMPORTANT ARE IMPORTANT ARE IMPORTANT ARE IMPORTANT ARE IMPORTANT ARE IMPORTANT ARE IMPORTANT ARE IMPORTANT ARE IMPORTANT ARE IMPORTANT ARE IMPORTANT ARE IMPORTANT ARE IMPORTANT ARE IMPORTANT ARE IMPORTANT ARE IMPORTANT ARE IMPORTANT ARE IMPORTANT ARE IMPORTANT ARE IMPORTANT ARE IMPORTANT ARE IMPORTANT ARE IMPORTANT ARE IMPORTANT ARE IMPORTANT ARE IMPORTANT ARE IMPORTANT ARE IMPORTANT ARE IMPORTANT ARE IMPORTANT ARE IMPORTANT ARE IMPORTANT ARE IMPORTANT ARE IMPORTANT ARE IMPORTANT ARE IMPORTANT ARE IMPORTANT ARE IMPORTANT ARE IMPORTANT ARE IMPORTANT ARE IMPORTANT ARE IMPORTANT ARE IMPORTANT ARE IMPORTANT ARE IMPORTANT ARE IMPORTANT ARE IMPORTANT ARE IMPORTANT ARE IMPORTANT ARE IMPORTANT ARE IMPORTANT ARE IMPORTANT ARE IMPORTANT ARE IMPORTANT ARE IMPORTANT ARE IMPORTANT ARE IMPORTANT ARE IMPORTANT ARE IMPORTANT ARE IMPORTANT ARE IMPORTANT ARE IMPORTANT ARE IMPORTANT ARE IMPORTANT ARE IMPORTANT ARE IMPORTANT ARE IMPORTANT ARE IMPORTANT ARE IMPORTANT ARE IMPORTANT ARE IMPORTANT ARE IMPORTANT ARE IMPORTANT ARE IMPORTANT ARE IMPORTANT ARE IMPORTANT ARE IMPORTANT ARE IMPORTANT ARE IMPORTANT ARE IMPORTANT ARE IMPORTANT ARE IMPORTANT ARE IMPORTANT ARE IMPORTANT ARE IMPORTANT ARE IMPORTANT ARE IMPORTANT ARE IMPORTANT ARE IMPORTANT ARE IMPORTANT ARE IMPORTANT ARE IMPORTANT ARE IMPORTANT ARE IMPORTANT ARE IMPORTANT ARE IMPORTANT ARE IMPORTANT ARE IMPORTANT ARE IMPORTANT ARE IMPORTANT ARE IMPORTANT ARE IMPORTANT ARE IMPORTANT ARE IMPORTANT ARE IMPORTANT ARE IMPORTANT ARE IMPORTANT ARE IMPORTANT ARE IMPORTANT ARE IMPORTANT ARE IMPORTANT ARE IMPORTANT ARE IMPORTANT ARE IMPORTANT ARE IMPORTANT ARE IMPORTANT ARE IMPORTANT ARE IMPORTANT ARE IMPORTANT ARE IMPORTANT ARE IMPORTANT ARE IMPORTANT ARE IMPORTANT ARE IMPORT	e intended use  would effect the title to the parcels or the about TO THIS PROJECT IN THE BOX I	jence to
Civil Cordevelop PLEASE	that the property is capable of meeting the suitant. Please add anything that you can think of that these parcels  MAKE ANY ADDITIONAL NOTES THAT ARE IMPORTANT ARE IMPORTANT ARE IMPORTANT ARE IMPORTANT ARE IMPORTANT ARE IMPORTANT ARE IMPORTANT ARE IMPORTANT ARE IMPORTANT ARE IMPORTANT ARE IMPORTANT ARE IMPORTANT ARE IMPORTANT ARE IMPORTANT ARE IMPORTANT ARE IMPORTANT ARE IMPORTANT ARE IMPORTANT ARE IMPORTANT ARE IMPORTANT ARE IMPORTANT ARE IMPORTANT ARE IMPORTANT ARE IMPORTANT ARE IMPORTANT ARE IMPORTANT ARE IMPORTANT ARE IMPORTANT ARE IMPORTANT ARE IMPORTANT ARE IMPORTANT ARE IMPORTANT ARE IMPORTANT ARE IMPORTANT ARE IMPORTANT ARE IMPORTANT ARE IMPORTANT ARE IMPORTANT ARE IMPORTANT ARE IMPORTANT ARE IMPORTANT ARE IMPORTANT ARE IMPORTANT ARE IMPORTANT ARE IMPORTANT ARE IMPORTANT ARE IMPORTANT ARE IMPORTANT ARE IMPORTANT ARE IMPORTANT ARE IMPORTANT ARE IMPORTANT ARE IMPORTANT ARE IMPORTANT ARE IMPORTANT ARE IMPORTANT ARE IMPORTANT ARE IMPORTANT ARE IMPORTANT ARE IMPORTANT ARE IMPORTANT ARE IMPORTANT ARE IMPORTANT ARE IMPORTANT ARE IMPORTANT ARE IMPORTANT ARE IMPORTANT ARE IMPORTANT ARE IMPORTANT ARE IMPORTANT ARE IMPORTANT ARE IMPORTANT ARE IMPORTANT ARE IMPORTANT ARE IMPORTANT ARE IMPORTANT ARE IMPORTANT ARE IMPORTANT ARE IMPORTANT ARE IMPORTANT ARE IMPORTANT ARE IMPORTANT ARE IMPORTANT ARE IMPORTANT ARE IMPORTANT ARE IMPORTANT ARE IMPORTANT ARE IMPORTANT ARE IMPORTANT ARE IMPORTANT ARE IMPORTANT ARE IMPORTANT ARE IMPORTANT ARE IMPORTANT ARE IMPORTANT ARE IMPORTANT ARE IMPORTANT ARE IMPORTANT ARE IMPORTANT ARE IMPORTANT ARE IMPORTANT ARE IMPORTANT ARE IMPORTANT ARE IMPORTANT ARE IMPORTANT ARE IMPORTANT ARE IMPORTANT ARE IMPORTANT ARE IMPORTANT ARE IMPORTANT ARE IMPORTANT ARE IMPORTANT ARE IMPORTANT ARE IMPORTANT ARE IMPORTANT ARE IMPORTANT ARE IMPORTANT ARE IMPORTANT ARE IMPORTANT ARE IMPORTANT ARE IMPORTANT ARE IMPORTANT ARE IMPORTANT ARE IMPORTANT ARE IMPORTANT ARE IMPORTANT ARE IMPORTANT ARE IMPORTANT ARE IMPORTANT ARE IMPORTANT ARE IMPORTANT ARE IMPORTANT ARE IMPORTANT ARE IMPORTANT ARE IMPORTANT ARE IMPORT	e intended use  would effect the title to the parcels or the about TO THIS PROJECT IN THE BOX I	jence to
Civil Cordevelop PLEASE	that the property is capable of meeting the suitant. Please add anything that you can think of that these parcels  MAKE ANY ADDITIONAL NOTES THAT ARE IMPORTANT ARE IMPORTANT ARE IMPORTANT ARE IMPORTANT ARE IMPORTANT ARE IMPORTANT ARE IMPORTANT ARE IMPORTANT ARE IMPORTANT ARE IMPORTANT ARE IMPORTANT ARE IMPORTANT ARE IMPORTANT ARE IMPORTANT ARE IMPORTANT ARE IMPORTANT ARE IMPORTANT ARE IMPORTANT ARE IMPORTANT ARE IMPORTANT ARE IMPORTANT ARE IMPORTANT ARE IMPORTANT ARE IMPORTANT ARE IMPORTANT ARE IMPORTANT ARE IMPORTANT ARE IMPORTANT ARE IMPORTANT ARE IMPORTANT ARE IMPORTANT ARE IMPORTANT ARE IMPORTANT ARE IMPORTANT ARE IMPORTANT ARE IMPORTANT ARE IMPORTANT ARE IMPORTANT ARE IMPORTANT ARE IMPORTANT ARE IMPORTANT ARE IMPORTANT ARE IMPORTANT ARE IMPORTANT ARE IMPORTANT ARE IMPORTANT ARE IMPORTANT ARE IMPORTANT ARE IMPORTANT ARE IMPORTANT ARE IMPORTANT ARE IMPORTANT ARE IMPORTANT ARE IMPORTANT ARE IMPORTANT ARE IMPORTANT ARE IMPORTANT ARE IMPORTANT ARE IMPORTANT ARE IMPORTANT ARE IMPORTANT ARE IMPORTANT ARE IMPORTANT ARE IMPORTANT ARE IMPORTANT ARE IMPORTANT ARE IMPORTANT ARE IMPORTANT ARE IMPORTANT ARE IMPORTANT ARE IMPORTANT ARE IMPORTANT ARE IMPORTANT ARE IMPORTANT ARE IMPORTANT ARE IMPORTANT ARE IMPORTANT ARE IMPORTANT ARE IMPORTANT ARE IMPORTANT ARE IMPORTANT ARE IMPORTANT ARE IMPORTANT ARE IMPORTANT ARE IMPORTANT ARE IMPORTANT ARE IMPORTANT ARE IMPORTANT ARE IMPORTANT ARE IMPORTANT ARE IMPORTANT ARE IMPORTANT ARE IMPORTANT ARE IMPORTANT ARE IMPORTANT ARE IMPORTANT ARE IMPORTANT ARE IMPORTANT ARE IMPORTANT ARE IMPORTANT ARE IMPORTANT ARE IMPORTANT ARE IMPORTANT ARE IMPORTANT ARE IMPORTANT ARE IMPORTANT ARE IMPORTANT ARE IMPORTANT ARE IMPORTANT ARE IMPORTANT ARE IMPORTANT ARE IMPORTANT ARE IMPORTANT ARE IMPORTANT ARE IMPORTANT ARE IMPORTANT ARE IMPORTANT ARE IMPORTANT ARE IMPORTANT ARE IMPORTANT ARE IMPORTANT ARE IMPORTANT ARE IMPORTANT ARE IMPORTANT ARE IMPORTANT ARE IMPORTANT ARE IMPORTANT ARE IMPORTANT ARE IMPORTANT ARE IMPORTANT ARE IMPORTANT ARE IMPORTANT ARE IMPORTANT ARE IMPORTANT ARE IMPORTANT ARE IMPORT	e intended use  would effect the title to the parcels or the about TO THIS PROJECT IN THE BOX Incompared to the parcels of the contacts (from your cover sheet)	jence to

I - ----

FECEX NEW Parking US Airbill **№ 0500** - 4 **™** 8025 2149 6015 Express Package Service 7 markets 2 or 3 Dusaness tarys 1 Harm Wal Must Prizery Terror 171 271-405 Company WIL-MINT STRIS, Inc FedEx Stand of Overnight Yes bure to effect on Standards. Sounds Defectly NOT probable. Address V.U 1, L DUSO Fortier Express Sa HI CA ISINFULL SIND ME ZIP 1271 2 Your Internal Billing Reference 3 To fleep ( they (maybe horas plant plant moon come may shall 6 Special Handling and Dalivery Signature Options ATURDAY D Rygry The Stopper amended Supper Declaration | Dry 1 1 UN US City W + 12 11 _ State 11 2 219 21 1 1 2 Headplers | Hird First | Cruste Gast 644

## Align top of FedEx Express Shipping Label here



10 CHANCERY COURT CLAY COUNTY CLERK 205 COURT STREET

## WEST POINT MS 39773

FedEx

158 8025 2149 6015

FRI - 02 AUG 12:00P PRIORITY OVERNIGHT

39773 M8-US MEM

4

The World XX GTRA



For FedEx Express' Shipments Only

Align bottom of Peel and Stick Aribill here

NIA		
NO		

## IN THE MATTER OF APPROVING THE REAL AND PERSONAL ROLLS FOR CLAY COUNTY MS FOR YEAR 2013

There came on this day for consideration the matter of approving the real and personal property rolls for Clay County MS for year 2013

After motion by R B Davis and second by Lynn Horton this Board doth vote unanimously to approve the Real and Personal Property rolls for Clay County, MS for year 2013 as attached hereto as Exhibit A and orders for the Chancery Clerk to submit the appropriate paperwork to the MS Department of Revenue in order for the rolls to be approved to assess ad valorem taxes

SO ORDERED this the  $22^{nd}$  day of August, 2013

President

Formerly 71-025		20 <u>1</u> 3									
RECAPITULATION O	F ASSE	SSME	NTS OF	REAL .	AND P	ERSON	AL PRO	OPERTY	OF		
<u>CLAY</u>						E OF MIS	-				
as of the first day of January			-			made by	y the asse	ssor of said			
County equalized by the Bo	ard of Si	прегузог	s of said	County a	t its						
<u> </u>	, 20_13	meetir	ng and fi	ırther equ	ialized a	nd correc	ted fixe	d, revised			
and perfected by said Board	at its	Aug.	22 20	13 mee	ting aft	er consid	ering all	objections			
made thereto (said rolls bein					_			•			
said Board in the City of	WEST	POIN	т	ın said	Counts)	to-wit					
	<u> </u>								_	INDUŜTI	RIES
									]	Subject to Sec and School	
			r			Γ——	2		H	3	1 122
CLASSES OF PERSONAL PROPERTY		-	f all Propertie Johnnes 2 and		Ratio		kssessed Valu whole dollars	•	1	DO NOT IN THIS VAL	
TROTERTI	Billions	Millions	Thous.	Hunds	/	Mallions	Th us.	Hunds.	1_	COLUM	IN 2
A A tomobiles		69	912	470	30	20	974	697	А		
B Mobile Homes		7_	872	537	15	1	180	888	В	_	
l Furnature & Fixtures	<u> </u>	25	998	417_	15	3	788	773	1	111	006
Machinery & Equipment		23	088	657	15	2	901	245	2	562	053
3 Leased Equipment		3	002	136	15		450	<u>323</u>	3		
4 Inventories		33	191	807	15	4	978	790	4	<u></u>	
5 Banks (Intan _é bles Only)					15	<u></u>			5		
6 In L 7 31 104)					15				6		
/ Miscellaneous		ł	761	850	15	<u> </u>	114	285	7	<u> </u>	
8 Manufactured P odults (Subject to 7   31 7 & 57   0   5 )											心运动
C Grand Total	_	163	827	874		34	389	001	С	673	059

Míg Products (School Tax Only)

Total Number of Personal Property Parcels Assessed 55 INDUSTRIES

REAL PROPERTY 20 13 Subject to Sec 27 39 3.9

									and School Tax				
	True V la f IIP pres Rfl (din Clas 2 ad 3							luation	I HIS VALUE IN			No Acres	
			Rato				40 Acres						
iss of Land	Billions	Milli s	Th us.	Hunds		M ib us	Thous-	H nds	<b>.</b>	COLU	MN 2	╌┤	
ıs 1 bards		62	845	<u> 165</u>	10_	6	284	598	1				
Class ! improvements		334	865	164	10	<u>3</u> 3	486	736	2				
Cultivarable Lands (ex   dirg		36	322	986	15	5	448	550	3			]	
Bld L& Impoerants o County		62	978	140	15	9	446	746	4			] ]	
En uit varable lands (   l d g ngrov ments & imber		19	974	000	15	2	996	221	٥			]	
R lest t in ties towns & llages		65	177	486	15	9	776	734	6			] ]	
Buildings & Impro-ements thereon		185	210	290	15	27	388	562	7	392	921	]	
In Lou (731104)					15				8				是些
Tot I & V i t subject to		767	373	231		94	828	347	Α	392	921	A	
U.S. Go erriment Land	2 3 1 2 1 1 1 1 1 1 1 1 1 1 1 1 1 1 1 1	41/20	يدلي ويهرا	201 A 97	તાલકો દી	4 T	رتي ركمي	er Total	28+2°	J. 7. 4 5. 2	Sa Saxt	0	
0 Exempt land & school land	2 Jan 1			2	でできる。			是海岸			SALE VALUE	H	
1 Stat Conty Municipal land	1 on 15 1		TIME.	No.		176-2 Me	April 1	きながる。				П	
\ es as essed by tax commission						A Second		2-78-5 <i>0</i>		<b>多种性性</b>		П	
ידיעטסט איז מאבן ב <b>גדיני</b> י	4 7 TANKES	THE WAY	19 P. 10	かば。 で、 で、 で、 で、 で、 で、 で、 で、 で、 で、 で、 で、 で、					1000	是是於		7	
s e ol e ta e				T	Ţ			-l				,	
<del></del>	!	†	<del> </del>	<del> </del>	1	<del>                                     </del>	· ·			······································		1	

#### CERTIFICATE OF BOARD OF SUPERVISORS

To the Department of Revenue of the State	of Mississippi
_	6-111, Miss Code Ann we the undersigned, constituting the Board of Supervisors of  County, State of Mississippi, do hereby certify that we have,
this day carefully compared the recapitulations appearing	on the reverse side hereof with the assessment rolls of real and personal property, as of the
first day of January 20 13 that said recapitulations	contain true, correct and complete statements of the final total of said roll as finally fixed 20_13 meeting, that said recapitulations are in all things true and
complete, and are hereby transmitted in good faith to com	nly with the requirements of said section
	. · · · · · · · · · · · · · · · · · · ·
Witness our signatures, this the 22 day of AUC	GUST, 20_13
THE DOAL	RD ØF SUPERVISØRS OF SAID COUNTY
1 Inc BOA	RD F SUPERVISORS OF SAID COUNTY
Beauty Proceeding	nt and Member from District No 4
n / /	Rv Blancing
Member from District No.	Member from District No3
By ohe war	By Filingo J. Mik
Member from District No	Member from District No
	RTIFICATE OF CHANCERY CLERK
STATE OF MISSISSIPPI	
County of CLAY	CLAY County State of Mississippi
I the undersigned, Clerk of the Chancery Court of and Ex-Officio Clerk of the Board of Supervisors of said C	County State of Massacppi
•	
	d recapitulations of the rolls of assessments of the real and personal property of said County
statements are true, correct and complete statements of the	carefully compiled the foregoing statements appearing on the reverse side hereof, that saids of the guantities of said rolls, as finally equalized fixed, corrected, revised and
perfected by the said Board of Supervisors at the	AUGUST 22 20 13 meeting and that said
statements are in all things true correct and complete rec	apitulations of said rolls and I do herby further certify that the foregoing are the signatures
of the members of the said Board of Supervisors	
Witness my hand and seal of office this the	day of AUGUST 2013
	14 / 150
402.	Clerk, Board of Supervisors
( Line )	
(SEAL)	-Do not write below this line-
ORDER	
It appears to the satisfaction of the Department of Revenue of	OF THE DEPARTMENT OF REVENUE  f the State of Mississippi after visiting the said county of this State conferring with the Assessor
thereof and studying the values of the various classes of pro	perties therein the economic conditions thereof and the methods employed by the Assessor and
	eof and after making a careful examination of the recapitulation of the assessment rolls of Real
	County for the tax year 20 as shown by the
as approved or as changed by the orders of the Department of	hat they are reasonably equal and uniform with the assessments of the other counties of the state
as approved or as changed by the orders of the Department of	Revenue
IT IS THEREFORE ORDERED that said assessment rolls:	and the assessments therein contained by and are hereby approved, and the Board of Supervisors
	ls made and certified to the Tax Collector and to the Department of Revenue in accordance with
	d, it is further ordered that the Commissioner of Revenue be and he is hereby directed to certify a
copy of this order to the President of the Board of Supervisor	
Ordered and adjudged, this theday of	20
GED TYPE CA	TO OR THE DURANT OF A PRINT OF
	ATE OF THE DEPARTMENT OF REVENUE
	I do hereby certify that the above and foregoing is a true and correct copy of an order of the id as shown in the Minutes of the said Department of Revenue
Witne s my signature this theday of	, 20
	446
***	C ~ c ~ to_be em.
Orget 10 min	
	440
· · · · · · · · · · · · · · · · · · ·	

### IN THE MATTER OF APPROVING THE CLAY COUNTY JUSTICE COURT DRUG COURT WORK PROGRAM TIME SHEETS

There came on this day for consideration the matter of approving the Clay County Justice Court Drug Court Work Program Time Sheets

It appears to this Board, as attached hereto as Exhibit A, work program time sheets have been presented for approval by this Board for certain individuals who are currently enrolled in the Justice Court Drug Court Work Program who have worked off their Justice Court fines in lieu of payment

After motion by Lynn Horton and second by Luke Lummus this Board doth vote unanimously to approve the work program time sheets as attached hereto as Exhibit A and to authorize for credit up to \$500 00 to be given to the said individual's Justice Court fine for the number of hours worked at the minimum wage rate in lieu of payment of the said fines

SO ORDERED this the 22nd day of August, 2013

President

Shetter L. Deanes



### **CLAY COUNTY DRUG COURT**



July 8, 2013

The following people have completed their Work Program Hours and the County Supervisor to whom they were assigned, has certified that the hours reported are true and accurate. I am requesting that the agreed monetary amount of these hours be accredited to their court fines as soon as possible.

Carlos Davidson Demonte Harris James Minor Deismen Robinson Cody Petty

Thank you for your assistance in this matter

Sincerely

Edward N Houston
Drug Court Coordinator

Clay County Court

Judge Thomas Hampton

JEdward Houston Director , 218 W Broad Street

P. O Box 674

West Point, MS 39773

P 662-494 6140

F 662-494 6141

E. ehouston@claycountyms.com

448

ExhibitA

Case # 987520 JUSTICE CO Type A AFFDAV Location 0000 Cit # AFFIDAVIT CLAY	<u>se Fite Inquiry</u> Issued	Filed	
Defendant (L/F/M/gen) ROBINSON Physical Address Mailing Address 727 CROWELL ST City/St/Zip WEST POINT			Part Pay ID Sts
Auto License # DC7F343 State Make JEEP Model Year	Sex M e MS Year 2013	Race B	CMV HAZ
Speed Zone BAC Contract Speed Sone BAC Contract Speed Sone BAC Contract Speed Speed Speed Speed Speed Speed Speed Speed Speed Speed Speed Speed Speed Speed Speed Speed Speed Speed Speed Speed Speed Speed Speed Speed Speed Speed Speed Speed Speed Speed Speed Speed Speed Speed Speed Speed Speed Speed Speed Speed Speed Speed Speed Speed Speed Speed Speed Speed Speed Speed Speed Speed Speed Speed Speed Speed Speed Speed Speed Speed Speed Speed Speed Speed Speed Speed Speed Speed Speed Speed Speed Speed Speed Speed Speed Speed Speed Speed Speed Speed Speed Speed Speed Speed Speed Speed Speed Speed Speed Speed Speed Speed Speed Speed Speed Speed Speed Speed Speed Speed Speed Speed Speed Speed Speed Speed Speed Speed Speed Speed Speed Speed Speed Speed Speed Speed Speed Speed Speed Speed Speed Speed Speed Speed Speed Speed Speed Speed Speed Speed Speed Speed Speed Speed Speed Speed Speed Speed Speed Speed Speed Speed Speed Speed Speed Speed Speed Speed Speed Speed Speed Speed Speed Speed Speed Speed Speed Speed Speed Speed Speed Speed Speed Speed Speed Speed Speed Speed Speed Speed Speed Speed Speed Speed Speed Speed Speed Speed Speed Speed Speed Speed Speed Speed Speed Speed Speed Speed Speed Speed Speed Speed Speed Speed Speed Speed Speed Speed Speed Speed Speed Speed Speed Speed Speed Speed Speed Speed Speed Speed Speed Speed Speed Speed Speed Speed Speed Speed Speed Speed Speed Speed Speed Speed Speed Speed Speed Speed Speed Speed Speed Speed Speed Speed Speed Speed Speed Speed Speed Speed Speed Speed Speed Speed Speed Speed Speed Speed Speed Speed Speed Speed Speed Speed Speed Speed Speed Speed Speed Speed Speed Speed Speed Speed Speed Speed Speed Speed Speed Speed Speed Speed Speed Speed Speed Speed Speed Speed Speed Speed Speed Speed Speed Speed Speed Speed Speed Speed Speed Speed Speed Speed Speed Speed Speed Speed Speed Speed Speed Speed Speed Speed Speed Speed Speed Speed Speed Speed Speed Speed Speed Speed Speed Speed Speed Speed Speed Speed Speed Speed Speed Speed Speed Speed Speed Speed Speed Speed Speed	Violation ition Judge	71 POSS OF T TAGGAR	MARIJ W/INTE
Issued Served By Plea OPEN		pear Status	s Docket# 145 308
Date Paid Amt Paid Rect Num		Adj Tot Pa	aıd Bal Due 1192 75
Enter=Continue F9=Print Abstract			F24=More keys

WORK PROGRAM TIME SHEET

Period		To		Depart	ment _	Drug Cover
Date	Time In	Time Out	Time In	Time Out	Total	Description
3	June	-125	TUNE	2013	RNAU	
		CHA	CBE F	TINE	1225 35	987519/98752
		Moi	DC PY	OGRAM	£58102	
	В	FIANCE	on P	INES		\$725.25
<u>.                                    </u>	<del></del>		<del></del>		<del> </del>	
orm is to be core payroll. Pleas III overtune is e certify that	npleted by the e estimate the xplained unde	hours to be wor r description col	oved by the lug Led on the 2 dr lunn	our ison and turn  Failure to m  on Energy it.	of turn in time sh	oll Clerk in Chancer, Clerk's Office two dances in a timely manner will result in no pay
Date					Duc	/ /
To be complete Regula Hours		<del></del>	<del></del>	<del></del>		In a ledi a

Case / 982978 P.51 L Plype I HW Localion Mo. Cit # 200175392 50EB	File Inquity F6 10 SEC ( SE NOTES 15.39 5.39 5.39 5.39 5.39 5.39 5.39 5.39						
Defendant (L/F/M/gen) DAVIDSON Physical Address 430 OAK CREST Mailing Address 436 OAK CREST City/St/Zip WEST POINT	ID Sts MS 39773 Collect Agt						
Auto License # H611G State Make BMW Model Year	MS Year 2012 CMV HAZ						
Speed 67 Zone 55 BAC Officer ID G47 BECKUM DERICK Fine Code 027 SPEEDING 75-79 IN 55 Violation 12 SPEEDING ourt Date 11/17/2011 9 00 AM Location Judge T TAGGART, JOE omment 10-Day 11/22/2011 Show Cause DR-15							
Issued Served By Plea OPEN	Finding Appear Status Docket# OPEN N OPEN 137 557						
Date Paid Amt Paid Rect Num	204 37 204 37						
Enter=Continue F9=Print Abstract F24=More keys							

\$1,12887 - Fints 9829286246 \$600.00 - Drug Court \$1,72887 - Balance 500.00 - Work Prospan \$1,22887 - Balance

Case ' Set 2 C Public  Type O SHERIFF Location 000	<u>Case File Inqu</u> O Issue	Filed Filed 9/05/201	Accident			
Defendant (L/F/M/gen) DAVIDSON Physical Address 436 OAK CR Mailing Address 436 OAK CR City/St/Zip WEST POINT Auto License # H611G S Make BMW Model	MS 39773	Collec	_			
Speed Zone BAC Officer ID C6 KNOWLES, WILLIAM Fine Code 132 DUI CONT SUB Violation 09 DRIVING UNDER INFLU Court Date 9/07/2012 9 00 A Location Judge TH HAMPTON, THOMAS Comment 10-Day Show Cause						
Issued Served By Ple	ea Finding UILTY G GUILTY Tot Chg 1564-50	Appear Stat Y C CLO Tot Adj Tot	SED 143 232 Paid Bal Due			

# WORK Prosiam Time Sheet

Position		To		Depart	Security #	Drug Covet
<del></del>				2 - 7		
		Time Out	<del> </del>	<del></del>	<del></del> _	Description
3	ME	110	UNE	2013	8 day	\$
		CHAR	6E F1	NES .	112887	982978/986240
		1010	pk Pr	oGr AM	\$ 500°	
	BA	lance	ON	Fines		\$ 62887
	<del></del>					
	<del></del>	<del> </del>	<del>  -</del>		<del> </del>	
	leted by the i	employee appro nours to be work	led on the 2. In			roll Clerk in Chancery Clerk's Office two days pr three in a timely manner will result in no payched
I centry that the Supervisor Signal	7	eported abor	e ne nu	and accurate		Denature Lang Convert
Date		<del></del>			Dale 7/	8/13
To be completed	by Super	1501				

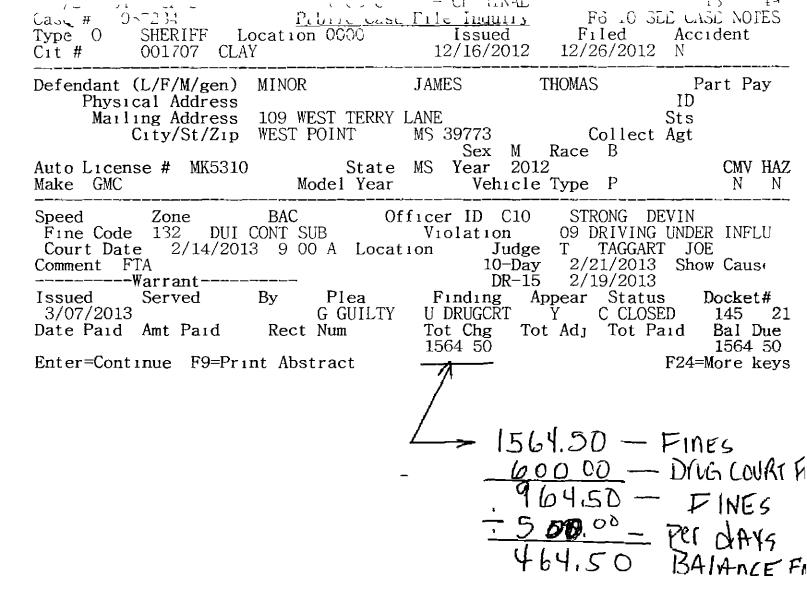
it in the Tollow	1 - 61 1412	10 10 00
Casa # 987318 Public Case	<u>Fire inquiry</u> F6 TO SD	L CASE NOTES
Type T HW Location 4045	issued Filed	Accident
Cit # 9-1974081 45	12/29/2012 1/02/2013	N
Defendant (L/F/M/gen) HARRIS Physical Address Mailing Address 909 SIXTH ST		Part Pay ID Sts
City/St/Zip WEST POINT	MS 39773 Collect	Agt
Auto License # 166159 State Make OLDS Model Year	MS Year 2012 Vehicle Type P	CMV HAZ N N
Speed Zone BAC Of Fine Code 150 POSSESSION WN DC Court Date 1/04/2013 9 00 Locat Comment	Violation 71 POSS OF ion Judge TH HAMPTON 10-Day 1/08/2013 DR-15	MARIJ W/INTE THOMAS Show Cause
Issued Served By Plea OPEN	Finding Appear Status G GUILTY OPEN	Docket#
Date Paid Amt Paid Rect Num 1/18/2013 800 00 88974 Enter=Continue F9=Print Abstract	Tot Chg Tot Adj Tot Pa 1192 75 800	id Bal Due

39275 - 987318 66450 - 987318 105725 - FINIES 50000 - Work Program 55725 - Balance

### PAYROLL TIME SHEET

y Period _		_To		C Social Depart	ment	Drug Court
Dite	Time In	Time Out		Time Out	- <del></del> -	Description
	5.74	NE 17	Jun	2013	Sdays	
		Inpraga	2 Fin.	0	105725	987318/987316
		WORK	Progr	Am_	\$50000	
	Be	Ance	ONF	INE		₹ 557, ²⁵
	<u> </u>	<del> </del>	<del> </del>	<del> </del>	<del> </del>	
payroll Pleas Il overtime is e	the hours r	hours to be work r description col	ved by the sup- red on the 2 da umm.		ot arm in time shi	U Clerk in Chancery Clerk's Office two dayses in a stitudy manner will result in no payor 7/8

Exhibit 1 **45**5



6 MAY-17 MAY 13

## WOLK PLOGLANT TIME Shep.

Employee Na	ame JA	MES!	Minor	Social	Security#_	064-74-7237 Drug Corret
Pay Period _	6 MAY	_To <u>/7</u> _	MAYI		tment _	Deug Const
Positior		, ,	<u> </u>			
Date	Tinelo	$Tim \epsilon Out$	Timeln	Time Out	Total	Description
W MA	4-17	MAY 13	•		8 day	
_	CH	an6E	FINES		96450	987234
			<u> </u>	_		
	1/2	JORK F	Progra	m	4500.00	
	<u></u>					
			15A	MREE	46450	
	<u></u>		<u> </u>	<u> </u>		
	ļ					
<u></u>						
			<u> </u>			
			<u> </u>			
	<u></u>					
Howly employed	वा त्युवर विधास रञ	and out for lunc	.p			

Form is to be completed by the employed, approved by the supervisor and named in to the Pavroll Clerk in Chancery Clerk's Office two days prior to pavroll. Please estimate the hours to be worked on the Z days. Failure to not turn in time sheet in a timely manner will result in no paveheck!

All overturns is explained under description column.

_	I certify that the hours reported above-are true	c and accurate	<b>:</b>	$\zeta = 0.01$
	Dyn / It		Lams Minol	Poly of
مسا	Supervisor Signature  5-34-13		Emplayer Signature 5-29-/3	1/8/12
-	Date		Date	<del></del>

To be completed by Supervisor

Regula. Hours Worked	Over Time Hours
_	

_457-

Exhibn 1

Case # 987519 <u>Fuolic Case</u> Type 0 SHERIFF Location 4045 Cit # 015017 45	File Inquity F6 TO SE Issued Filed	Accident
Defendant (L/F/M/gen) ROBINSON Physical Address	DEISMAN DEMONTE	Part Pay ID
Mailing Address 727 CROWELL ST City/St/Zip WEST POINT	MS 39773 Collect Sex M Race B	Sts Agt
Auto License # DC7F343 State Make JEEP Model Year	MS Year 2013	
Speed Zone BAC Of Fine Code 273 SEATBELT VIOLATION Court Date 2/14/2013 9 00 A Locat Comment	Violation 272 SEATBELT	Γ VIOLATION Γ, JOE
Issued Served By Plea	Finding Appear Status OPEN OPEN	Docket# 145 307
Date Paid Amt Paid Rect Num		aid Bal Due 32 50
Enter=Continue F9=Print Abstract		F24=More keys

\$3250 \$1192**\$**5 \$1275.25 - FINES \$56000 - WORK PROJAN \$725.25 - BALANCE

6/05/2013 JCPUBM JUSTICE COURT - CRIMINAL 10 4 Case # 972886	0 50 OTES t
Defendant (L/F/M/gen) PETTY CODY Part Physical Address Mailing Address 109 SETH ST City/St/Zip WEST POINT MS 39773 Collect Agt Sex M Race B Auto License # 845CYU State MS Year 2008 CM Make BUICK Model Year Vehicle Type P	·
Make BUICK Model Year Vehicle Type P N	N
Speed Zone BAC Officer ID G37 SMITH ELLIS Ine Code 180 RESISTING ARREST Violation 62 RESISTING ARREST Court Date 5/01/2008 9 00 A Location Judge T TAGGART JOE DMMent 10-Day Show Ca	use
Issued Served By Plea Finding Appear Status Dock G GUILTY G GUILTY Y C CLOSED 121 Date Paid Amt Paid Rect Num Tot Chg Tot Adj Tot Paid Bal 3/07/2013 50 00 89673 239 00 200 00 3 Enter=Continue F9=Print Abstract F24=More	et# 22 Due 9 00
39 00	
1562	
17187	
38.75	
62.81	
13566	
506.50	
\$ 970 ZI FINES	
500,00 - WORK Program	
5470.21 Balance	

Case # 972888 Public Case	File Inquiry F6 TO SEE CASE NOTLS Issued Filed Accident 3/23/2008 3/24/2008 N
Defendant (L/F/M/gen) PETTY	CODY Part Pay
Physical Address Mailing Address 109 SETH ST City/St/Zip WEST POINT	ID Sts MS 39773 Collect Agt Sex M Race B
Auto License # 845CYU State Make BUICK Model Year	
Speed Zone BAC Of Fine Code 272 CARELESS DRIVING Court Date 5/01/2008 9 00 A Locat Comment	Violation 271 CARELESS DRIVING
	Finding Appear Status Docket# G GUILTY Y C CLOSED 121 24
Date Paid Amt Paid Rect Num 2/14/2011 50 00 82064	Tot Chg Tot Adj Tot Paid Bal Due
Enter=Continue F9=Print Abstract	F24=More keys

6/05/2013 JCPUBM		RT - CRIMINAL	EG TO SEE	10 43 02
	Public Case ocation 4045		F6 TO SEE Filed A 3/24/2008 N	ccident
Defendant (L/F/M/gen) Physical Address Mailing Address	PETTY  109 SETH ST WEST POINT	CODY MS 39773	I St Collect Ag	
Auto License # 845CYU		Sex M MS Year 2008	Race B	-
Speed Zone Fine Code 238 NO DI ourt Date 5/01/2008 mmentWarrant	8 9 00 A Locat	Violation ion Judge	51 NO DRIVER T TAGGART,	LICENSE E JOE
	By Plea		pear Status	Docket# 121 26
Date Paid Amt Paid			Adj Tot Paid	
Enter=Continue F9=Pri	nt Abstract	-	F2	24=More keys

Case # 905015 Public	Case File Inquity F6 TO SEE CASE NOTES  O Issued Filed Accident 8/24/2006 9/21/2006 N
Defendant (L/F/M/gen) PETTY Physical Address Mailing Address City/St/Zip WEST POINT  Auto License # U918 Make PONT Model Y	T ID Sts MS 39773 Collect Agt MWN Sex M Race B
Fine Code 273 SEATBELT VIOLAT	Officer ID C16 CARTER ROBBY ION Violation 272 SEATBELT VIOLATION Location Judge TH HAMPTON, THOMAS 10-Day Show Cause DR-15
Issued Served By Plea	a Finding Appear Status Docket# ILTY G GUILTY Y C CLOSED 107 555 Tot Chg Tot Adj Tot Paid Bal Due 75 25 36 50 38 75

6/05/2013 JCPUBM Case # 965405 Type A AFFDAV Loca Cit # AFFIDAVIT CLAY	Public Case	Issued	y F6 TO SF Filed	10 43 18 EE CASE NOTES Accident N
	ETTY 09 SETH ST	CODY	RENALDO	Part Pay ID Sts
City/St/Zip WE	EST POINT	MS 39773	Collect	Agt MWN
Auto License # U918 Make PONT	State Model Year	MS Year 20 Vehicl	Race B 007 le Type PASS	CMV HAZ N N
Speed Zone E Fine Code 242 DISTURE ourt Date 9/21/2006 omment 11925 MWN	B THE PEACE 2 3 30 P Locat:	Violation ion Judg 10-Da	85 DISTURB ge TH HAMPTO ay	ING THE PEACE N THOMAS
Issued Served By	v Plea	Finding	Appear Status	s Docket#
Date Paid Amt Paid F 12/10/2007 300 00 Enter=Continue F9=Print	71862	Tot Chg 7 362 81		aıd Bal Due

Case # 9710.9 Public 9 Type A AFFDAV Location 0000 Cit # AFFIDAVIT WEST POINT	Lase File Inquiry F6 TO SEE CASE NOTES  Issued Filed Accident
Defendant (L/F/M/gen) PETTY Physical Address 109 SETH ST Mailing Address City/St/Zip WEST POINT	ID Sts
• • • •	Sex M Race B ate MS Year 2007 CMV HAZ ear Vehicle Type PASS N N
Fine Code 187 CONTEMPT OF COUR	Officer ID C1 SCOTT, EDDIE T Violation 91 CONTEMPT OF COURT Docation Judge T TAGGART JOE 10-Day Show Cause DR-15
Issued Served By Plea G GUI	Finding Appear Status Docket# LTY G GUILTY Y C CLOSED 118 585
	Tot Chg Tot Adj Tot Paid Bal Due

6/05/2013 ICPUBM Casc,# 986651 Type O SHERIFF L Cit # 002034 CLA	Public Case	Issued	Filed	Accident
Defendant (L/F/M/gen) Physical Address Mailing Address City/St/Zip	PETTY 109 SETH ST WEST POINT	MS 39773	RENALDO  Collect Race B	ID Sts Agt
Auto License # U918 Make PONT	State Model Year	MS Year 200 Vehicle	)7	CMV HAZ
Speed Zone Fine Code 217 DUI ourt Date 11/16/201 mment	1ST 2 9 00 A Locat 	Violation ion Judge 10-Day DR-15	09 DRIVING TH HAMPTON 11/20/2012	UNDER INFLU N THOMAS Show Cause
Issued Served	By Plea G GUILTY	Finding A G GUILTY	Appear Status Y C CLOSE	s Docket# ED 144 38
Date Paid Amt Paid 6/03/2013 50 00 Enter=Continue F9=Pri	Rect Num 90686	Tot Chg To	ot Adj Tot Pa	
Elifer -confilling Latin	HI DDSLIACE			1 2 1 more nego

51156.50 FINE 61LY

5155650 - FINE ONLY

10-f-ty.	- 1		ı	SULET
To	004	Social S Depart	Security #	Drug Covet
In Time Ou	t Time In	Time Out	Total	Description
June - 1	1 JUN	2013	S Cay	
CHA	GGE F	The	907 7	
I W	ONL Pr	daran	a2000	
SA Ance	on Fi	hΨ S		470,21
		9711		972886
	<del></del>	986	051	972888
				965019
sign in and out for he by the employee applicate the hours to be well under description ours reported al	proved by the sup- orked on the 2 da column.	ys. Failure to no	turn in time sh	I) Clerk in Chancery Clerk's Office in red in a timely manner will result in manufacture.
Supervisor Tune Hours Worked			<b>46</b> 6	
		Exhibit	1	
τT	noc Hornz	noc Hours	unx Hours	une Hours 466

#### IN THE MATTER OF GOING INTO CLOSED SESSION

There came on this day for consideration the matter of going into closed session
After motion by Floyd McKee and second by Lynn Horton this Board doth vote
unanimously to go into closed session

SO ORDERED this the 22nd day of August, 2013

President

# IN THE MATTER OF GOING FROM CLOSED SESSION INTO EXECUTIVE SESSION AS ALLOWED UNDER SECTION 25-41-7 OF THE MISS CODE TO DISCUSS A PERSONNEL MATTER

There came on this day for consideration the matter of going from closed session into executive session as allowed under section 25-41-7 of the *Miss Code* to discuss a personnel matter

It appears to this Board as allowed under section 25-41-7 of the *Miss Code* this Board needs to go into executive session to discuss a personnel matter

After motion by Luke Lummus and second by Floyd McKee this Board doth vote unanimously to authorize to go from closed session into executive session

SO ORDERED this the  $22^{nd}$  day of August, 2013

President

#### IN THE MATTER OF COMING OUT OF EXECUTIVE SESSION

There came on this day for consideration the matter of coming out of executive session

After motion by R B Davis and second by Lynn Horton this Board doth vote
unanimously to come out of executive session

SO ORDERED this the 22nd day of August, 2013

President

After motion by R B Davis and second by Floyd McKee this Board doth vote to recess until Monday, August  $26,\,2013,\,at\,9\,00\,a.m$ 

SO ORDERED this the 22nd day of August, 2013

President

468